## City of Philadelphia



#### AN ORDINANCE

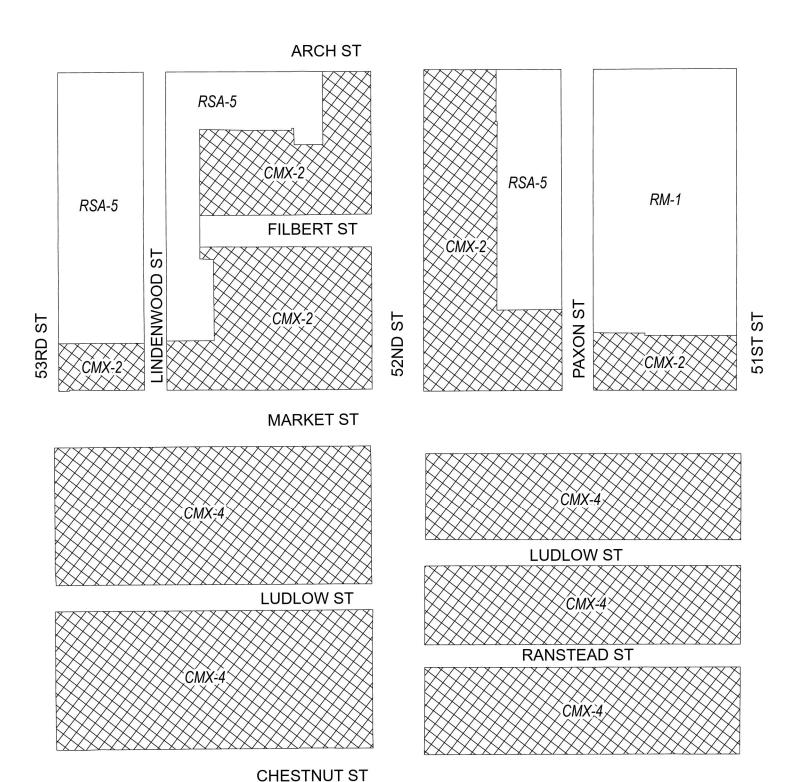
To amend the Philadelphia Zoning Maps by changing the zoning designations of certain areas of land located within an area bounded by Arch Street, 50th Street, Pine Street, and 54th Street.

The Council Of The City Of Philadelphia Hereby Ordains:

SECTION 1. Pursuant to Section 14-106 of The Philadelphia Code, The Philadelphia Zoning Maps are hereby amended by changing the zoning designations of certain areas of land within an area bounded by Arch Street, 50th Street, Pine Street, and 54th Street from the existing zoning designations indicated on Maps "A1," "A2," "A3," "A4," and "A5," set forth below, to the zoning designations indicated on Maps "B1," "B2," "B3," "B4," and "B5,"," set forth below.

SECTION 2. This Ordinance shall become effective immediately.

# **Map A1 Existing Zoning**



#### **Zoning Districts**

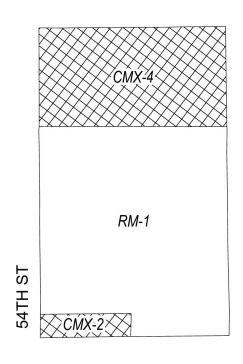
CMX-2/CMX-4, Commercial Mixed-Use

RM-1, Residential Multi-Family; RSA-5, Residential Single-Family Attached

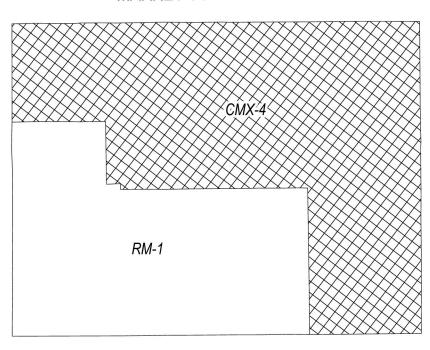


# **Map A2 Existing Zoning**


#### MARKET ST

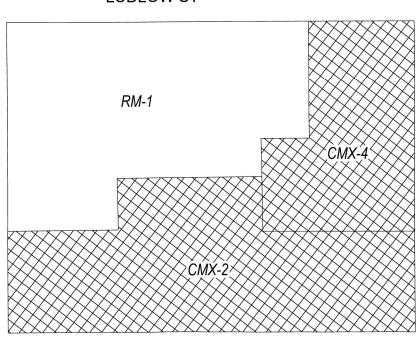


**RUBY ST** 



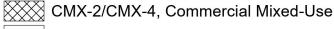
**LUDLOW ST** 





**CHESTNUT ST** 

### **Zoning Districts**

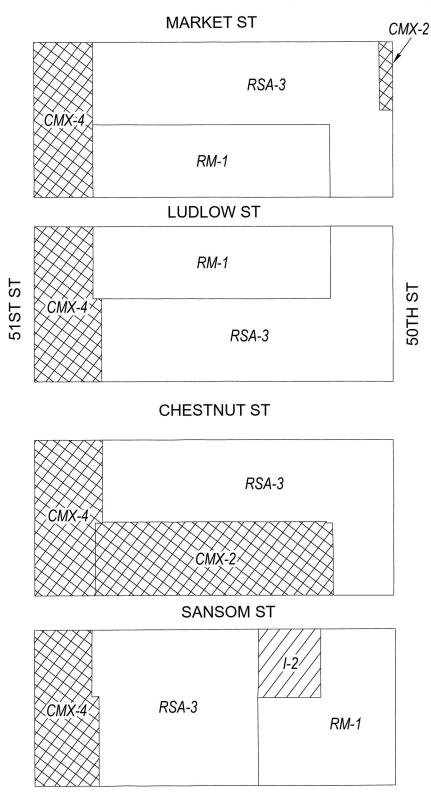






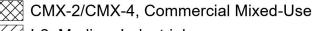
53RD ST

# **Map A3 Existing Zoning**



WALNUT ST

#### **Zoning Districts**

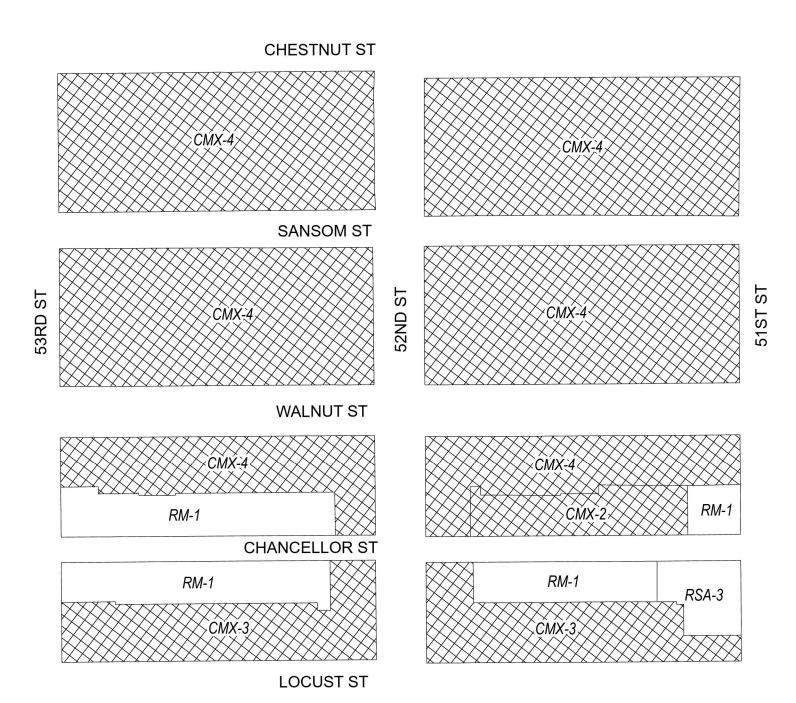


I-2, Medium Industrial

RM-1, Residential Multi-Family; RSA-3, Residential Single-Family Attached



# **Map A4 Existing Zoning**



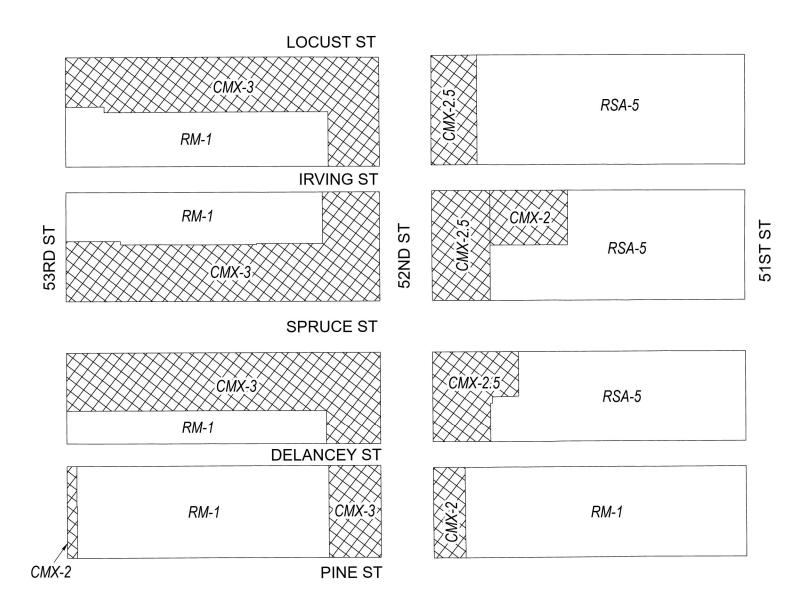
#### **Zoning Districts**

CMX-2/CMX-3/CMX-4, Commercial Mixed-Use

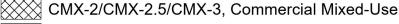
RM-1, Residential Multi-Family; RSA-3, Residential Single-Family Attached



# **Map A5 Existing Zoning**



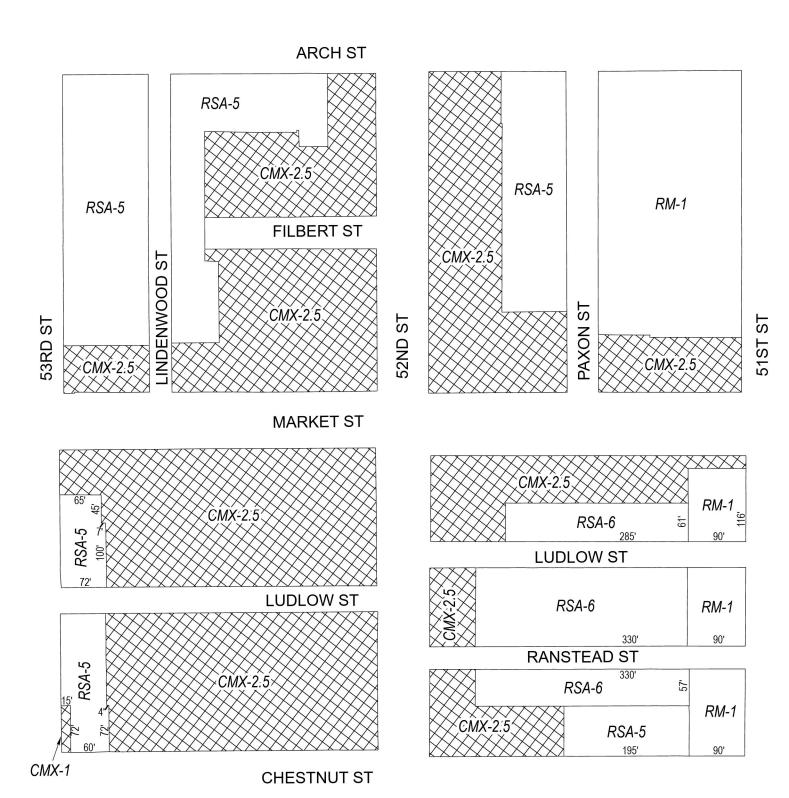
#### **Zoning Districts**



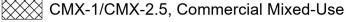
RM-1, Residential Multi-Family; RSA-5, Residential Single-Family Attached



# Map B1 Proposed Zoning



#### **Zoning Districts**

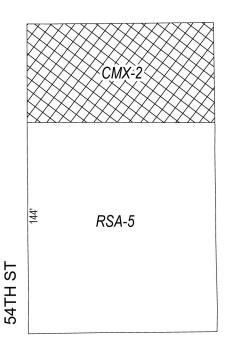


RM-1, Residential Multi-Family; RSA-5/RSA-6, Residential Single-Family Attached

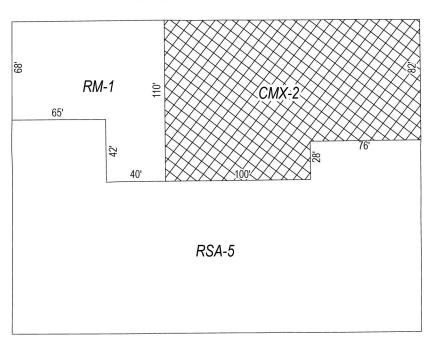


# Map B2 Proposed Zoning

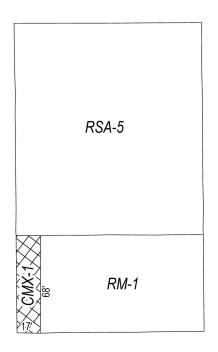
#### MARKET ST




**RUBY ST** 



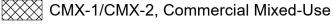
LUDLOW ST





**CHESTNUT ST** 

### **Zoning Districts**

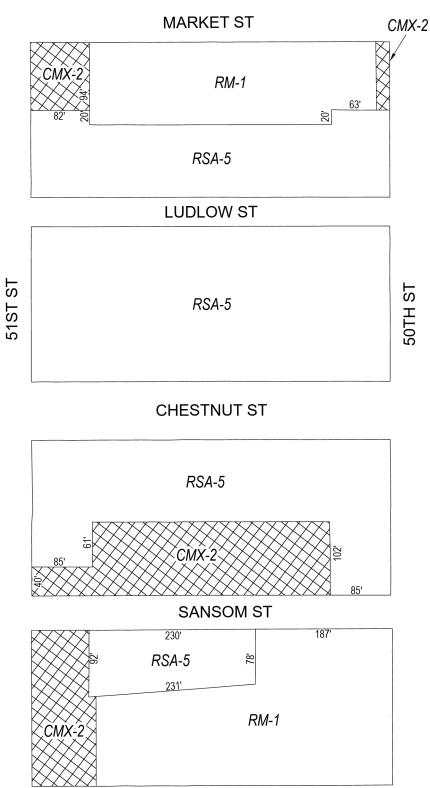


RM-1, Residential Multi-Family; RSA-5, Residential Single-Family Attached



53RD ST

# **Map B3 Proposed Zoning**



#### **Zoning Districts**

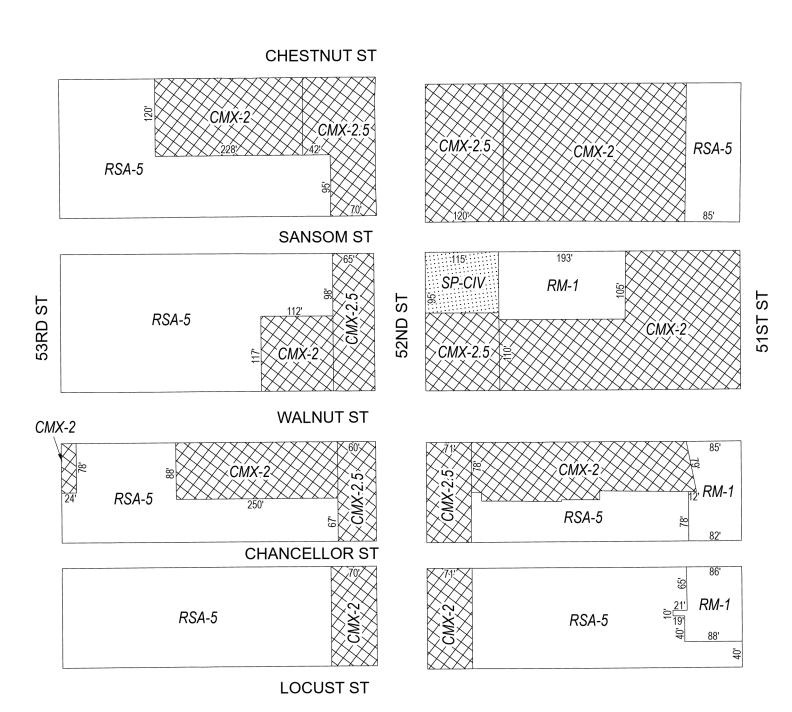
CMX-2, Commercial Mixed-Use

RM-1, Residential Multi-Family; RSA-5, Residential Single-Family Attached



**WALNUT ST** 

# Map B4 Proposed Zoning



### **Zoning Districts**

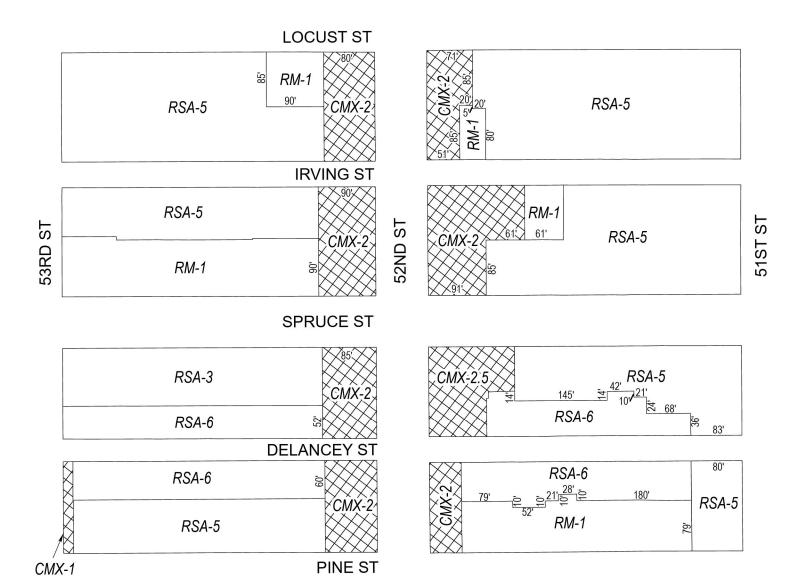
CMX-2/CMX-2.5, Commercial Mixed-Use

RM-1, Residential Multi-Family; RSA-5, Residential Single-Family Attached

SP-CIV, Civic, Educational, and Medical



## Map B5 Proposed Zoning



#### **Zoning Districts**

CMX-1/CMX-2/CMX-2.5, Commercial Mixed-Use

RM-1, Residential Multi-Family; RSA-3/RSA-5/RSA-6, Residential Single-Family Attached



## City of Philadelphia

BILL NO. 220451 continued

**Certified Copy** 

CERTIFICATION: This is a true and correct copy of the original Bill, Passed by the City Council on June 23, 2022. The Bill was Signed by the Mayor on August 31, 2022.

Michael A. Decker

Michael a Decker

Chief Clerk of the City Council