### **City of Philadelphia**



(Bill No. 230412)

#### AN ORDINANCE

To amend the Philadelphia Zoning Maps by changing the zoning designations of certain areas of land located within an area bounded by the Schuylkill River, Passyunk Avenue, 61st Street, Lindbergh Boulevard, Grays Avenue, 49th Street, Paschall Avenue, and Grays Ferry Avenue.

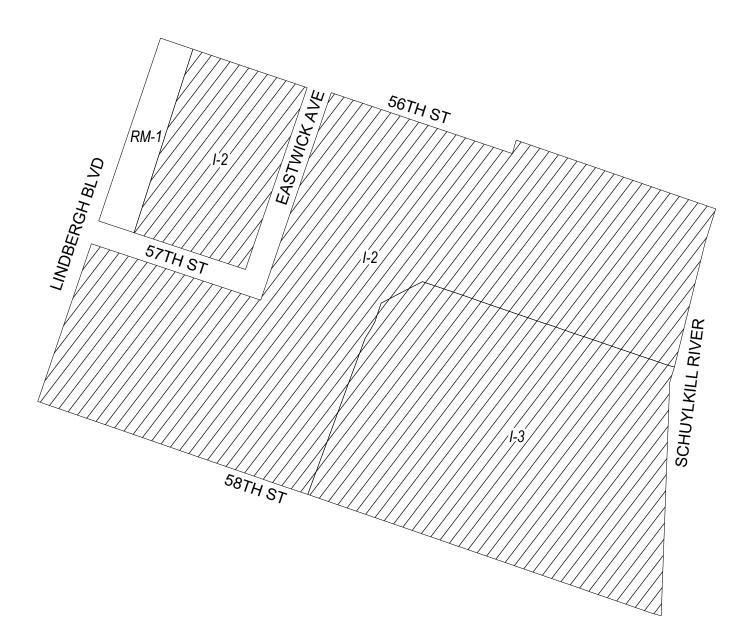
#### THE COUNCIL OF THE CITY OF PHILADELPHIA HEREBY ORDAINS:

SECTION 1. Pursuant to Section 14-106 of The Philadelphia Code, the Philadelphia Zoning Maps are hereby amended by changing the zoning designations of certain areas of land within an area bounded by the Schuylkill River, Passyunk Avenue, 61st Street, Lindbergh Boulevard, Grays Avenue, 49th Street, Paschall Avenue, and Grays Ferry Avenue, from the existing zoning designations indicated on Maps "A1", "A2" and "A3" set forth below, to the zoning designations indicated on Maps "B1", "B2" and "B3" set forth below.

SECTION 2. This Ordinance shall become effective immediately.

Ν

## BILL NO. 230412 continued City of Philadelphia Map A1 Existing Zoning

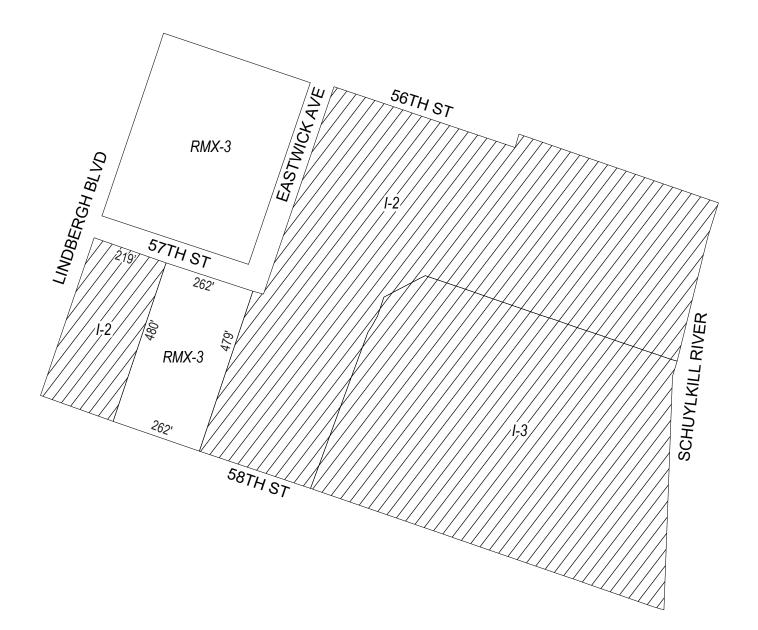


#### **Zoning Districts**

I-2, Medium Industrial; I-3, Heavy Industrial

RM-1, Residential Multi-Family

# BILL NO. 230412 continued City of Philadelphia Certified Copy Map B1 Proposed Zoning



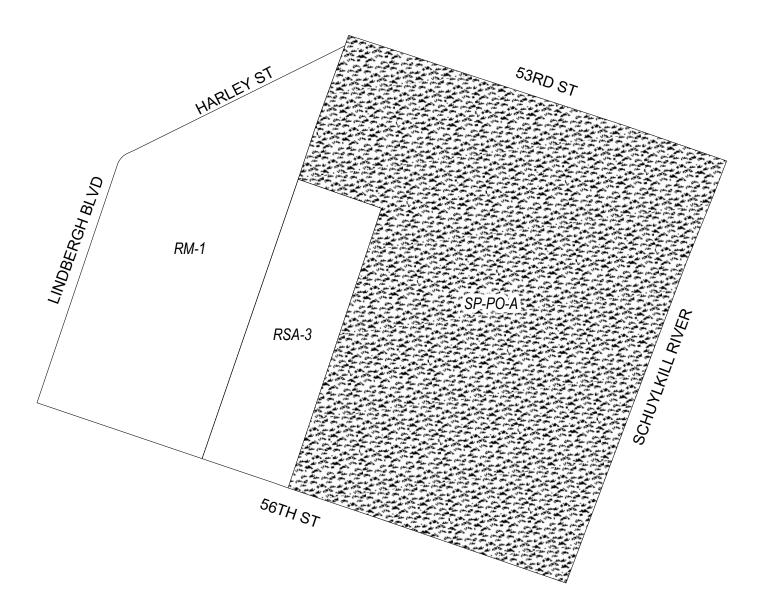
#### **Zoning Districts**

I-2, Medium Industrial; I-3, Heavy Industrial

RMX-3, Residential Mixed-Use

Ν

## BILL NO. 230412 continued City of Philadelphia Map A2 Existing Zoning

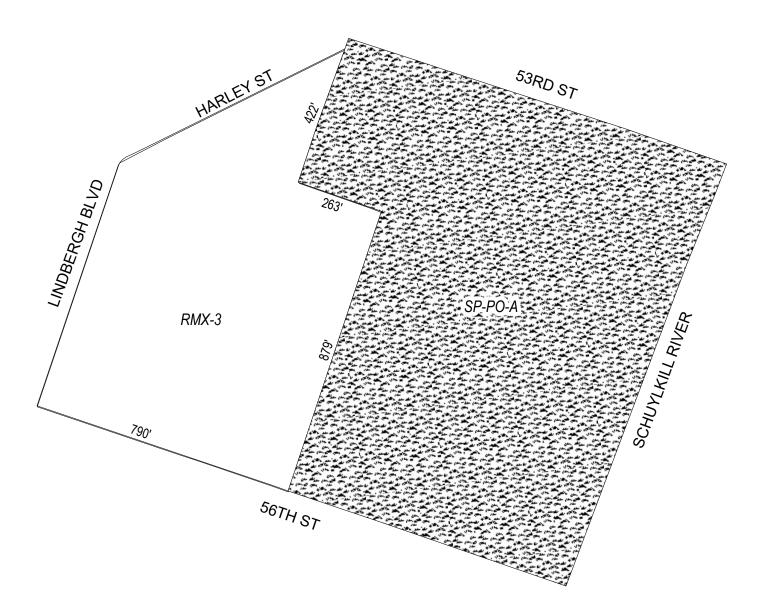


#### **Zoning Districts**

RM-1, Residential Multi-Family; RSA-3, Residential Single-Family Attached

SP-PO-A, Parks and Open Space

# BILL NO. 230412 continued City of Philadelphia Continued Map B2 Proposed Zoning



#### **Zoning Districts**

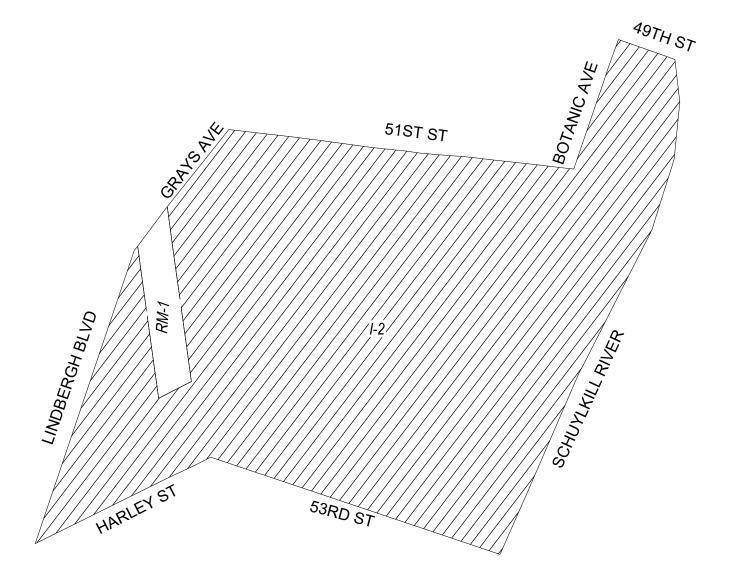
RMX-3, Residential Mixed-Use

SP-PO-A, Parks and Open Space

Z

Ν

## BILL NO. 230412 continued City of Philadelphia Map A3 Existing Zoning



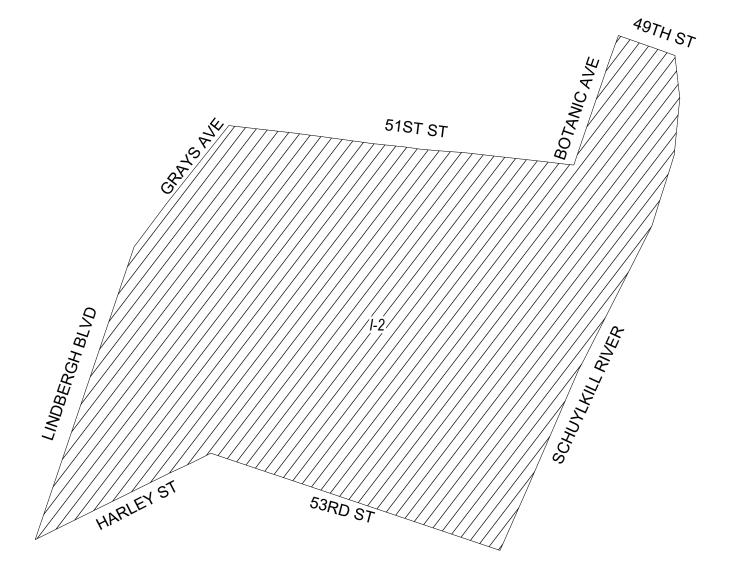
#### **Zoning Districts**

🛛 I-2, Medium Industrial

RM-1, Residential Multi-Family

City of Philadelphia

# BILL NO. 230412 continued City of Philadelphia Certified Copy Map B3 Proposed Zoning



#### **Zoning Districts**

I-2, Medium Industrial

N

### **City of Philadelphia**

BILL NO. 230412 continued

Certified Copy

CERTIFICATION: This is a true and correct copy of the original Bill, Passed by the City Council on June 22, 2023. The Bill was Signed by the Mayor on July 12, 2023.

Michael & Decker

Michael A. Decker Chief Clerk of the City Council