City of Philadelphia



AN ORDINANCE

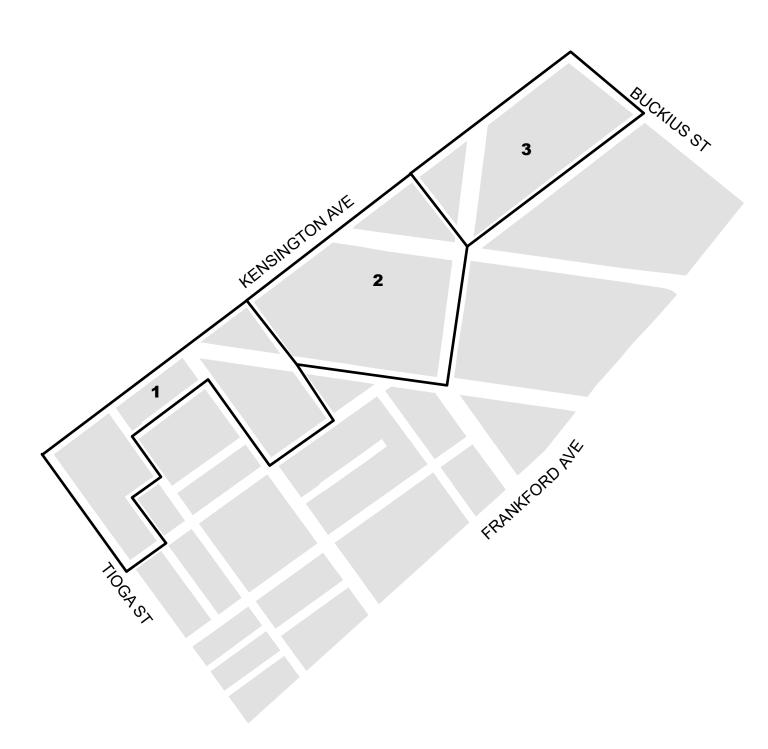
To amend the Philadelphia Zoning Maps by changing the zoning designations of certain areas of land located within an area bounded by Kensington Avenue, Buckius Street, Frankford Avenue, and Tioga Street.

THE COUNCIL OF THE CITY OF PHILADELPHIA HEREBY ORDAINS:

SECTION 1. Pursuant to Section 14-106 of The Philadelphia Code, the Philadelphia Zoning Maps are hereby amended by changing the zoning designations of certain areas of land within an area bounded by Kensington Avenue, Buckius Street, Frankford Avenue, and Tioga Street from the existing zoning designations indicated on Maps "A1," "A2," and "A3," set forth below, to the zoning designations indicated on Maps "B1," "B2," and "B3," set forth below.

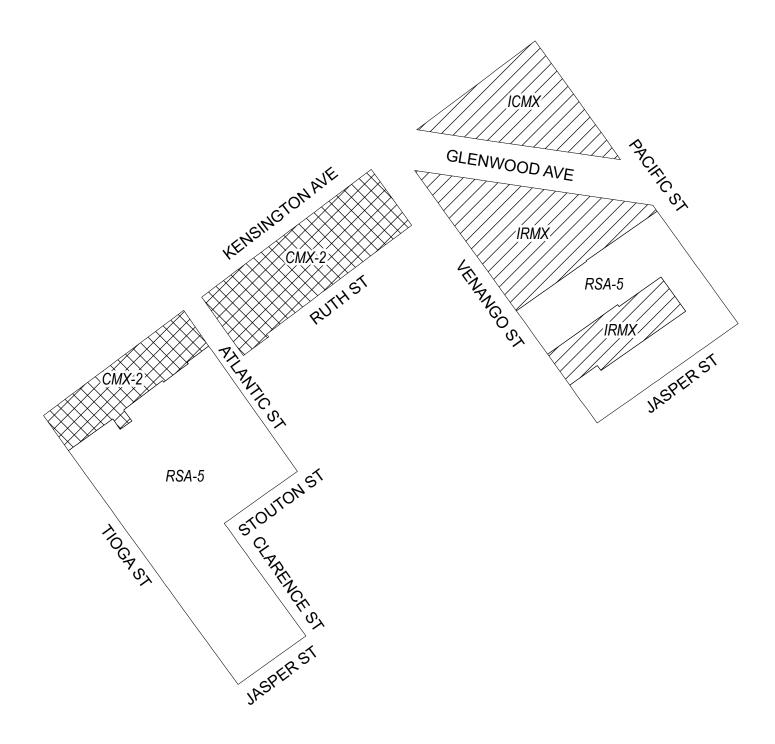
SECTION 2. This Ordinance shall become effective immediately.

Key Map





Map A1 Existing Zoning



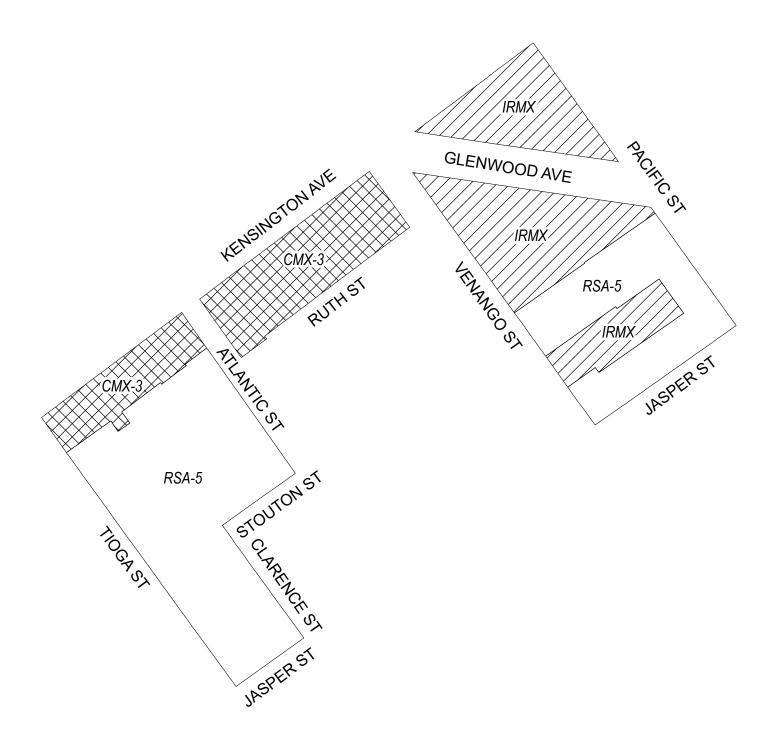
Zoning Districts

CMX-2, Commercial Mixed-Use

ICMX, Industrial Commercial Mixed-Use; IRMX, Industrial Residential Mixed-Use



Map B1 Proposed Zoning



Zoning Districts

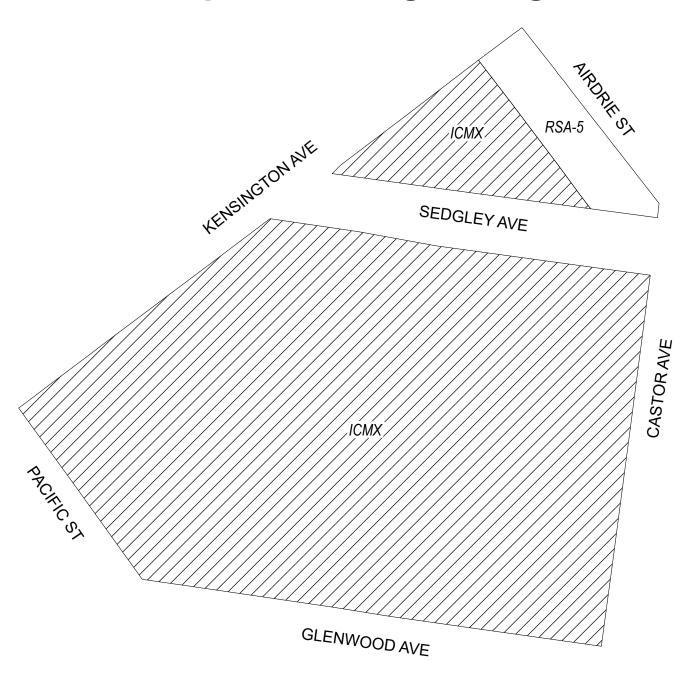
CMX-3, Commercial Mixed-Use

IRMX, Industrial Residential Mixed-Use



Bill No. 240247-A continued

Map A2 Existing Zoning



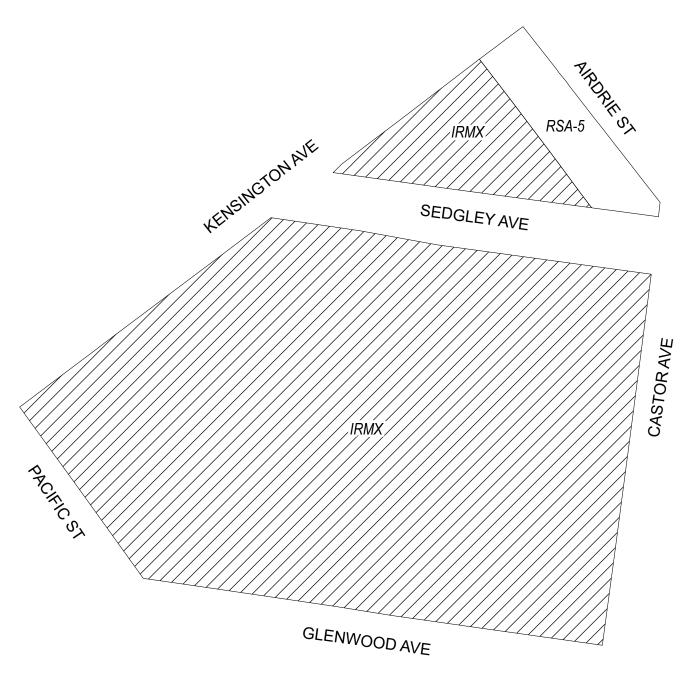
Zoning Districts

ICMX, Industrial Commercial Mixed-Use



Bill No. 240247-A continued

Map B2 Proposed Zoning

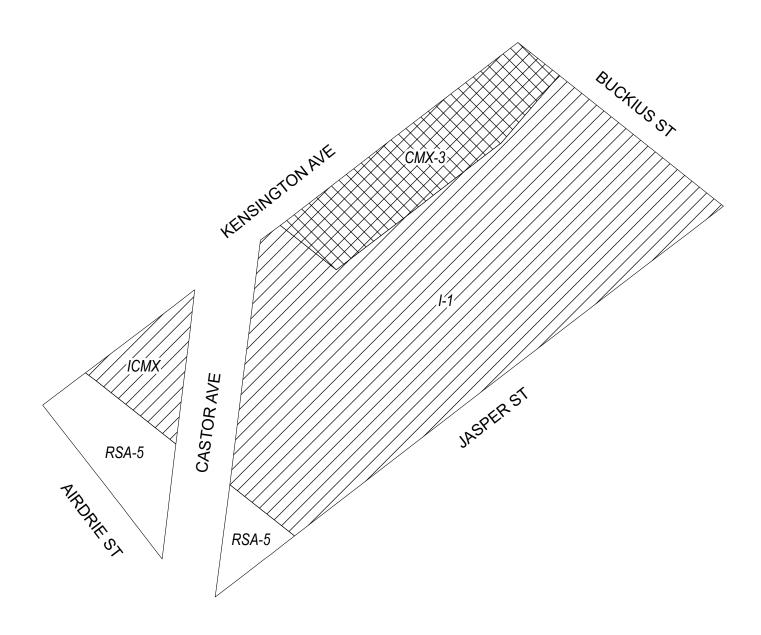


Zoning Districts

IRMX, Industrial Residential Mixed-Use



Map A3 Existing Zoning



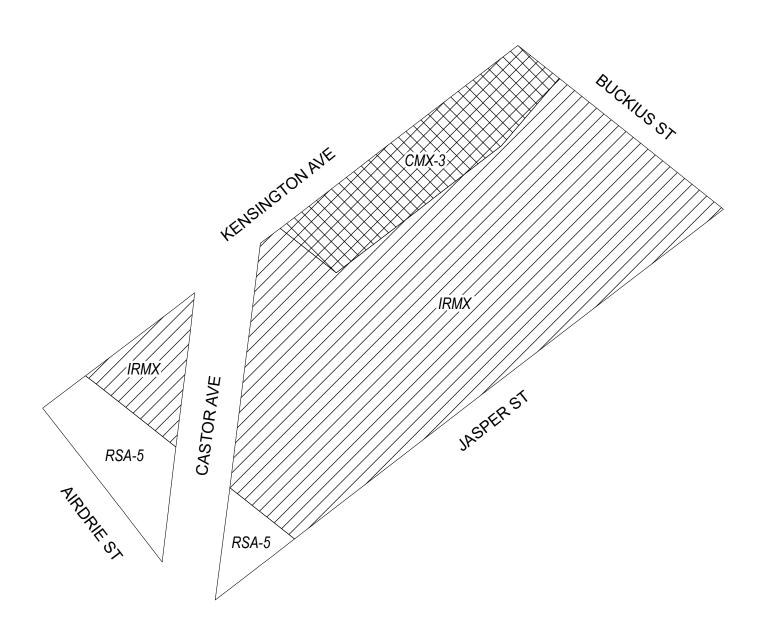
Zoning Districts

CMX-3, Commercial Mixed-Use

I-1, Light Industrial; ICMX, Industrial Commercial Mixed-Use



Map B3 Proposed Zoning



Zoning Districts



IRMX, Industrial Residential Mixed-Use



City of Philadelphia

BILL NO. 240247-A continued	Certified Copy

City of Philadelphia

BILL NO. 240247-A continued

Certified Copy

CERTIFICATION: This is a true and correct copy of the original Bill, Passed by the City Council on May 16, 2024. The Bill was Signed by the Mayor on May 29, 2024.

Elizabeth McCollum

Interim Chief Clerk of the City Council