

City Council Chief Clerk's Office 402 City Hall Philadelphia, PA 19107

BILL NO. 241062
Introduced November 14, 2024
Councilmember Squilla
Referred to the Committee on Rules

#### AN ORDINANCE

Amending Section 14-500 of The Philadelphia Code, entitled "Overlay Zoning Districts," by amending Section 14-502, entitled "CTR/Center City Overlay District and 14-702, Floor Area, Height, and Dwelling Unit Density Bonuses, and creating Section 14-542, entitled "/PCH, Philadelphia Chinatown Overlay District," and making related changes all under certain terms and conditions.

#### THE COUNCIL OF THE CITY OF PHILADELPHIA HEREBY ORDAINS:

SECTION 1. Title 14 of The Philadelphia Code is hereby amended to read as follows:

\* \* \*

#### TITLE 14. ZONING AND PLANNING

\* \* \*

#### CHAPTER 14-500. OVERLAY ZONING DISTRICTS

\* \* \*

§ 14-502. /CTR, Center City Overlay District

\* \* \*

(2) Applicability.

- \* \* \*
- (b) Area Boundaries.

#### BILL NO. 241062 continued

The standards and regulations of this section apply to the areas within the /CTR Overlay district set forth as follows:

(.9) Reserved. [Chinatown Area.]

[The Chinatown area is the area bounded by Vine Street, the west edge of the Center City Commuter Connection Tunnel east of Ninth Street, Arch Street, and 11th Street; and lots with frontage on Camac Street between Vine Street and Race Street. The Chinatown area is further subdelineated as follows:

(a) North: The portion of the Chinatown Area that is north of the rear lot lines of lots fronting on the north side of Arch Street between 9th Street and 10th

Street, and north of Appletree Street between 10th Street and 11th Street.

(.b) South: The portion of the Chinatown Area that is bounded by Race Street, the westerly edge of the Center City Commuter Connection Tunnel east of 9th Street, Arch Street, and 11th Street.]

\* \* \*

Table 14-502-1: /CTR Summary Table

Area	Height	Setback/Build-	Supplemental	Parking	Sign	Special	Bulk and
	Controls	To Controls	Use Controls	&	Controls	Review	Massing
				Loading		Controls	Controls
				Controls			
			* * *				
Chinatown			[§ 14-502(5)]	[§ 14-			
Area				502(6)(f)]			
North	[§ 14-						
	502(3)(i)]						
South					[§ 14-		
					502(7)(i)]		
			* * *				

\* \* \*

(3) Height Regulations.

\* \* \*

(i) Reserved. [Chinatown Area, North.]

[The maximum height within the North Chinatown Area shall be 65 ft. Additions to buildings in existence on August 8, 1989 that do not increase the gross floor area of the building by more than one hundred percent (100%) may be built to a height not to exceed the height of the existing building. (See Height Control Area Map 3 for illustrative purposes only.)]

(k) Chestnut/Walnut/Broad Street Cornice Controls.



(.1) Chestnut and Walnut	Street	Area.
--------------------------	--------	-------

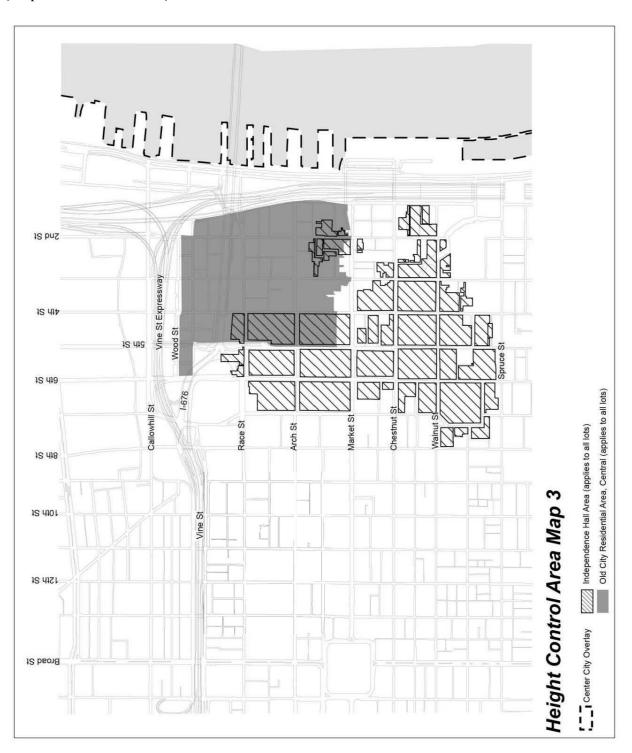
(.2) Commercially-zoned lots located in the Mid-North Broad Street Area.

BILL NO. 241062 continued



BILL NO. 241062 continued

{Map to be added to Code:}



BILL NO. 241062 continued

§ 14-502. /CTR, Center City Overlay District

\* \* \*

(5) Supplemental Use Controls.

\* \* \*

(a) Use <u>Table 14-502-2</u>.

\* \* \*

Center	Chest	Chest	Bro	Bro	[Chinat	Old	Soci	Sout	Rittenh	Use-
City	nut	nut	ad	ad	own	City	ety	h	ouse	Specif
Comme	and	and	Stre	Stre	Area]	Reside	Hill	Stre	Square	ic
rcial	Waln	Waln	et	et		ntial	Area	et/	Residen	Stand
District	ut	ut	Are	Are		Area		Hea	tial	ards
Control	Street	Street	a,	a,				d	Area	
Area	Area,	Area,	Sou	Nor				Hou		
	East	West	th	th				se		
								Squ		
								are		
								Are		
								a		

 $N = Not \ allowed \ (expressly \ prohibited) \ | \ S = Special \ exception \ approval \ required \ | \ Blank = No \ overlay-specific \ regulations \ apply$ 

See § 14-502(5)(a)(.6) (Notes for <u>Table 14-502-2</u>) for information pertaining to bracketed numbers (e.g., "[2]") in table cells.

\* \* \*

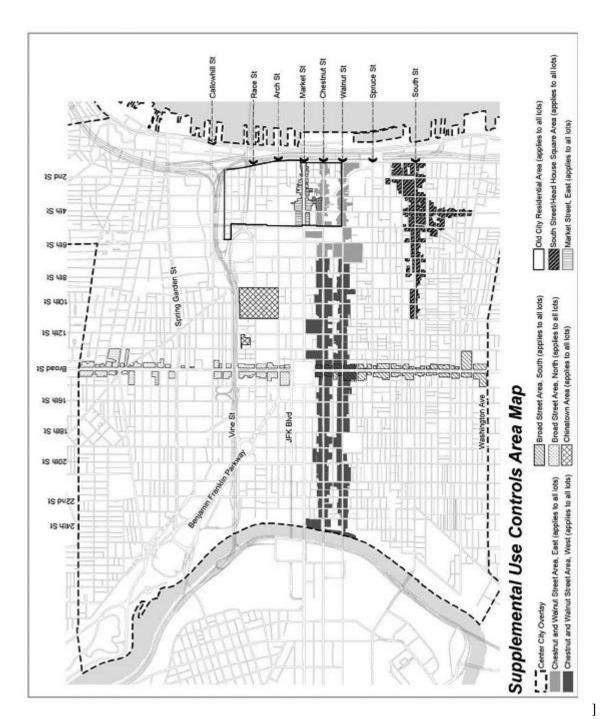
Commercia	al Services	Use Cate	egory							
Adult- Oriented Service		N	N	N	N		N	[11]		§ 14- 603(1 3)
Assembl y and Entertain ment						[N]	N	[11]	N	\$ 14- 603(1 3); \$ 14- 603(1 8)
					*	* *				
Parking						[N]		[11]		
				-	*	* *			-	 
Vehicle and	d Vehicular	Equipm	ent Sale	s and S	ervices	s Use Cate	gory			
All Uses		N	N	N	N	[N]	N	[11]	N	

#### BILL NO. 241062 continued

Wholesale	, Distributio	on, Stora	ge Use (	Categoi	·y						
All Uses		N	N	N	N	[N]	N	[11]	N		
	•	•		•	*	* *				•	

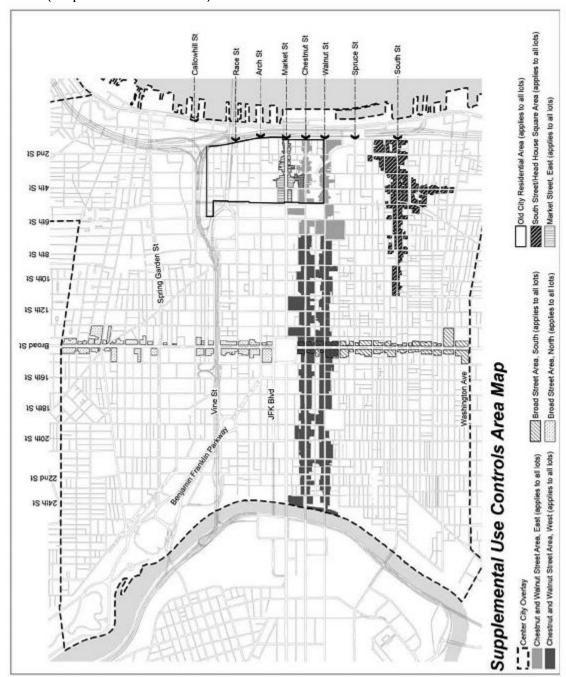
BILL NO. 241062 continued

[



BILL NO. 241062 continued

#### {Map to be added to Code:}



(b) Prohibited Accessory Uses and Structures.

Accessory uses and structures identified with an "N" in <u>Table 14-502-3</u> are expressly prohibited (See accompanying Supplemental Use Controls Area Map for illustrative purposes only).

BILL NO. 241062 continued

Table 14-502-3: Prohibited Accessory Uses and Structures in the /CTR Overlay District

Accessory Use or Structure	Chestnut and Walnut Street Area, East	Chestnut and Walnut Street Area, West	Broad Street Area, South	[Chinatown Area]	Old City Residential Area	South Street/ Head House Square Area	Market Street Area, East
Kiosks	N	N	N	[N]	N		N
Outdoor sales and storage, including outdoor use of coin- operated machines that dispense food or drink	N	N	N	[N]	N		N
Any accessory speaker or audio device that causes music or voices to reach the sidewalk area, public arcade, or public entranceway to a building, that is adjunct to any permitted retail use, used to advertise merchandise sold, and/or used to call public attention to the uses of the premises.	N	N				N	N

\* \* \*

(6) Parking and Loading Regulations.

\* \* \*

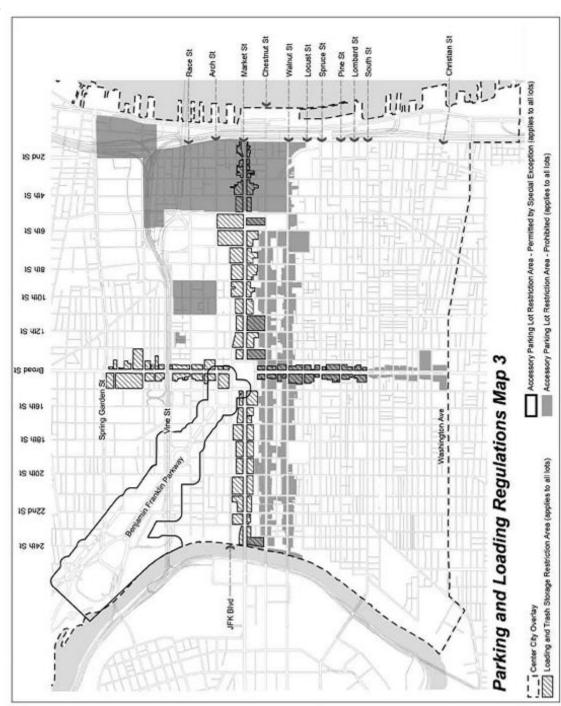
- (f) Accessory Parking Lot Restrictions.
  - (.1) Accessory parking lots are prohibited in the following areas (See Parking and Loading Regulations Area Map 3 for illustrative purposes only):
    - (.a) Chestnut and Walnut Street Area;
    - (.b) Broad Street, South;

BILL NO. 241062 continued

- [(.c) Chinatown Area;]
- (c) [(.d)] Old City Residential Area;
  - (.2) Accessory parking lots are prohibited in the Parkway Buffer Area unless a special exception permit is obtained pursuant to § 14-303(7) (Special Exception Approval). (See Parking and Loading Regulations Area Map 3 for illustrative purposes only).

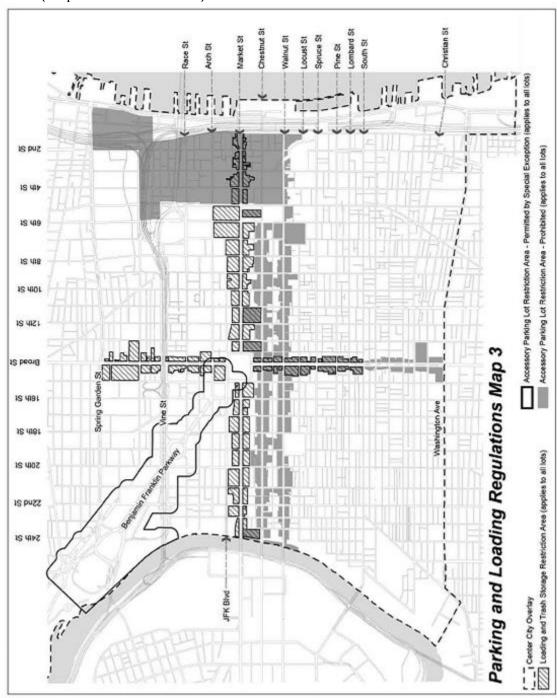
BILL NO. 241062 continued

[



BILL NO. 241062 continued

#### {Map to be added to Code:}



\* \* \*

(7) Sign Regulations.

#### BILL NO. 241062 continued

\* \* \*

#### (i) Reserved. [Chinatown Area, South.]

[Non-accessory signs are prohibited in the South Chinatown Area (See Sign Regulations Area Map 2 for illustrative purposes only).]

#### (j) Rittenhouse Square.

No signs may be erected within the Rittenhouse Square Area (see Sign Regulations Area Map 2 for illustrative purposes only) unless approved by the Art Commission. This provision does not apply to signs in place before January 1, 1950.

#### (k) City Hall Sign Area.

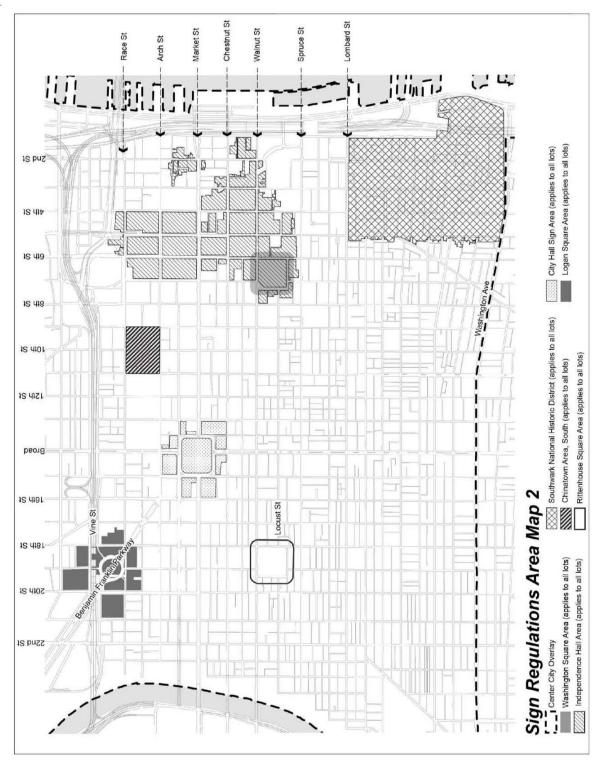
No person shall erect or maintain any sign extending beyond the building line within the City Hall Sign Area (See Sign Regulations Area Map 2 for illustrative purposes only).

#### (l) Logan Square Area..

No person shall erect or maintain any sign extending beyond the building line within the Logan Square Area (See Sign Regulations Area Map 2 for illustrative purposes only).

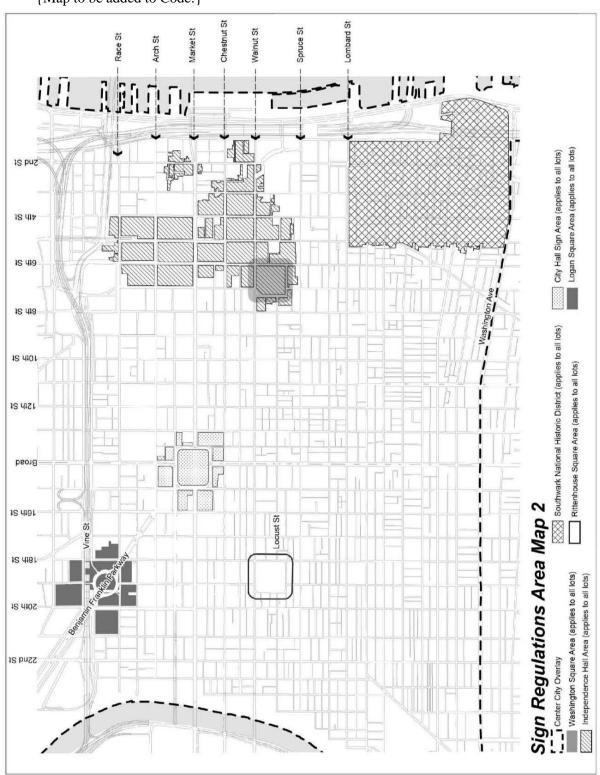
BILL NO. 241062 continued

[



BILL NO. 241062 continued

{Map to be added to Code:}



BILL NO. 241062 continued

\* \* \*

- § 14-542. /PCH, Philadelphia Chinatown Overlay District.
  - (1) Purpose.
  - (2)

The /PCH, Philadelphia Chinatown Overlay District, is established in order to preserve and protect the existing character of the Chinatown neighborhood.

(2) Applicability.

The standards and regulations of the /PCH, Philadelphia Chinatown district, apply to all properties within CMX-3, CMX-4, CMX-5, and RMX-3 zoning districts located within the area bounded by Vine Street, Ninth Street, Cuthbert Street (Extended), 11<sup>th</sup> Street, Race Street, and 13th Street

- (3) Use Regulations.
  - (a) Prohibited Uses.

The following uses shall be prohibited within this overlay:

- (.1) Adult-Oriented Services
- (.2) Assembly and Entertainment.
- (.3) Smoking Lounges
- (b) Inclusionary Housing.
  - (.1) Developments that meet the definition of a Residential Housing Project under § 14-533(2) ("Definition of Residential Housing Project") (excepting the limitation on location stated in § 14-533(2)(a)), must include on-site affordable dwelling units consistent with the requirements necessary to earn a floor area bonus at the Moderate Income level of affordability pursuant to §14-702(2) (Mixed-Income Housing), provided that no such bonus shall be earned for the provision of such units. Dwelling units approved prior to the establishment of this Philadelphia Chinatown Overlay District shall not be included in any calculation pursuant to §14-702(7)(b).
  - (.2) Any development that meets either of the following conditions will not be required to meet the requirements of subsection (.1), above:
    - (.a) The applicant demonstrates to the satisfaction of the Department of Planning and Development that fifty-one percent (51%) or more units will meet the definition of "Affordable Housing Property" under §7-202(1); or

#### BILL NO. 241062 continued

(.b) The Residential Housing Project is otherwise subject to a recorded instrument such that average monthly costs for all rental units may not exceed the standards described under  $\S 14-702(7)(a)(.1)(.a)$ .

#### (4) Development Standards.

(a) Retail and Commercial Space Controls.

Individual retail and commercial spaces shall not exceed 3,000 square feet of gross floor

#### (b) Building Heights

- (.1) The minimum building height shall be 25 feet.
- (.2) For properties that are in CMX-3, CMX-4, and RMX-3 zoning districts, the maximum building height shall be 65 feet unless additional building height has been earned pursuant to § 14-702 (Floor Area and Height Bonuses), subject to provisions of subsection (c), below.

#### (c) Bonus Eligibility.

- (.1) No Floor Area or height bonuses may be earned except for those earned by meeting the requirements of § 14-702(7) ("Mixed-Income Housing").
- (.2) A property may earn one or more bonuses pursuant to the provisions of § 14-702(7) ("Mixed-Income Housing") only by exceeding the requirements of § 14-542(3)(b) ("inclusionary Housing"), above. Any unit used to satisfy the requirements of § 14-542(3)(b) may not be used to earn a bonus under § 14-702(7).
- (.3) Notwithstanding the provisions of § 14-702(7)(c)(.1), properties in the /PCH, Philadelphia Chinatown Overlay District may take advantage of Mixed-Income Housing bonuses multiple times and may earn bonuses under both the low-income and moderate-income standards.
- (.4) A property that earns a floor-area bonus pursuant to § 14-702 ("Floor Area, Height, and Dwelling Unit Density Bonuses.") shall also earn the equivalent height bonus pursuant to that section. However, the affordable housing units provided may only be used to earn a single set of floor-area and height bonuses.
- (5) Parking.

Accessory parking lots are not permitted in the /PCH, Philadelphia Chinatown Overlay District.

(6) Signs

Non-accessory signs are prohibited in the /PCH, Philadelphia Chinatown Overlay District.

BILL NO. 241062 continued

\* \* \*

#### CHAPTER 14-700. DEVELOPMENT STANDARDS

\* \* \*

§ 14-702. Floor Area, Height, and Dwelling Unit Density Bonuses.

\* \* \*

(2.1) Eligibility for Height Bonuses.

In order to be eligible for any height bonuses pursuant to this section,

\* \* \*

- (c) The property must be located in the /RAN overlay district and be subject to the height restrictions of § 14-541(3)(a); [or]
- (d) The development must:

\*

- (.3) The property must be located:
  - (.a) In an RM-1 or CMX-2 zoning district; or
  - (.b) In a CMX-1 zoning district and be subject to a base height limit of 38 ft. or [less.] *less*; *or*
- (e) The property must be located in the /PCH Philadelphia Chinatown Overlay District.

\* \* \*

(3.1) Building Height Bonus Options Summary Table.

The following table summarizes the building height bonus options in this section. In the event of conflict between the provisions of Table 14-702-2 and the text of this Zoning Code, the text shall govern.

Table 14-702-2: Building Height Bonus Summary

		Additional	Building Heigl	nt
Bonus Category	/CDO	/ECO	/РСН	RM-1, CMX-1, CMX-2, CMX- 2.5
Public Art (§ 14-702(5))	Up to 12 ft.	Up to 12 ft.	N/A	N/A
Public Space (§ 14-702(6))	Up to 48 ft.	Up to 24 ft.	N/A	N/A

BILL NO. 241062 continued

Mixed Income Moderate	Up t	o 48 ft.	Up to 48 ft.	<i>Up to 24 ft.</i>	7 ft.
Housing (§ 14- Income	T.T., 4	- (0 f	II 4 60 ft	11	7.6
702(7)) Low Income	Upt	o 60 ft.	Up to 60 ft.	<i>Up to 36 ft.</i>	7 ft.
Transit Improvements (§ 14-702(8)	) Up t	o 72 ft.	N/A	N/A	N/A
Green Building (§ 14-702(10))	Up t	o 36 ft.	Up to 36 ft.	N/A	N/A
Trail (§ 14-702(11))	Up t	o 72 ft.	N/A	N/A	N/A
Street Extension (§ 14-702(12))	Up t	o 72 ft.	N/A	N/A	N/A
Retail Space (§ 14-702(13))	Up t	o 36 ft.	Up to 48 ft.	N/A	N/A
Stormwater Management (§	4- Up t	o 36 ft.	Up to 72 ft.	N/A	N/A
702(14))					
Through-Block Connection (§	14-	V/A	Up to 48 ft.	N/A	N/A
702(15))					

(4) Maximum Floor Area and Height Bonus Amounts.

\* \* \*

- (h) The height bonuses in this  $\S 14-702$  may be used in combination to earn up to:
  - (.1) 156 ft. of building height in the /CDO overlay;
  - (.2) 84 ft. of building height in the area of the /ECO overlay bounded by 2nd Street, Spring Garden Street, 9th Street, Callowhill Street, 7th Street, Willow Street, American Street, and Noble Street; [and]
  - (.3) 240 ft. of building height in the area of the /ECO overlay bounded by 2nd Street, Noble Street, American Street, Willow Street, 7th Street, and Callowhill [Street.] *Street; and*
  - (.4) 60 ft. of building height in the /PCH overlay.

\* \* \*

(7) Mixed Income Housing.

\* \* \*

(c) Bonus Floor Area, Building Height, and Dwelling Unit Density.

\* \* \*

(.3) Mixed Income Housing Bonus Tables

\* \* \*

BILL NO. 241062 continued

			Additional B	uilding Height	
		/CDO	/ECO	/PCH	RM-1, CMX- 1, CMX-2
Mixed Income Housing	Moderate Income	48 ft.	48 ft.	24 ft.	7 ft.
(§ 14-702(7))	Low Income	60 ft.	60 ft.	36 ft.	7 ft.

SECTION 2. This Ordinance shall become effective immediately.

#### **Explanation:**

[Brackets] indicate matter deleted, except in Zoning Code tables, only {braces} indicate matter deleted.

Italics indicate new matter added.