City of Philadelphia



(Bill No. 090584)

AN ORDINANCE

To amend the Philadelphia Zoning Maps by changing the zoning designations of certain areas of land located within an area bounded by 12th Street, Catharine Street, Fawn Street, and Clymer Street.

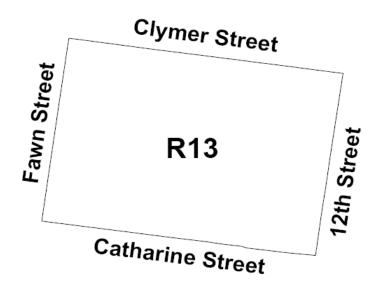
THE COUNCIL OF THE CITY OF PHILADELPHIA HEREBY ORDAINS:

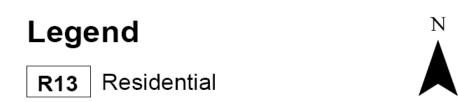
SECTION 1. Pursuant to Section 14-103 of The Philadelphia Code, The Philadelphia Zoning Maps are hereby amended by changing the zoning designations of certain areas of land within an area bounded by 12th Street, Catharine Street, Fawn Street, and Clymer Street, from the existing zoning designations indicated on Map "A" set forth below to the zoning designations indicated on Map "B" set forth below.

SECTION 2. This Ordinance shall become effective immediately.

Certified Copy

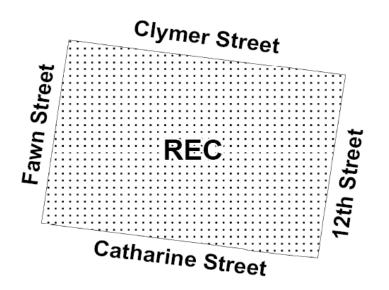
Map A - Existing Zoning





Certified Copy

Map B - Proposed Zoning







Ν

City of Philadelphia

BILL NO. 090584 continued

Certified Copy

CERTIFICATION: This is a true and correct copy of the original Bill, Passed by the City Council on November 19, 2009. The Bill was Signed by the Mayor on December 1, 2009.

Michael A. Decker

Michael A. Decker Chief Clerk of the City Council