

(Bill No. 220005)

AN ORDINANCE

To amend the Philadelphia Zoning Maps by changing the zoning designations of certain areas of land located within an area bounded by Girard Avenue, 54th Street, Westminster Avenue, Haverford Avenue and 56th Street.

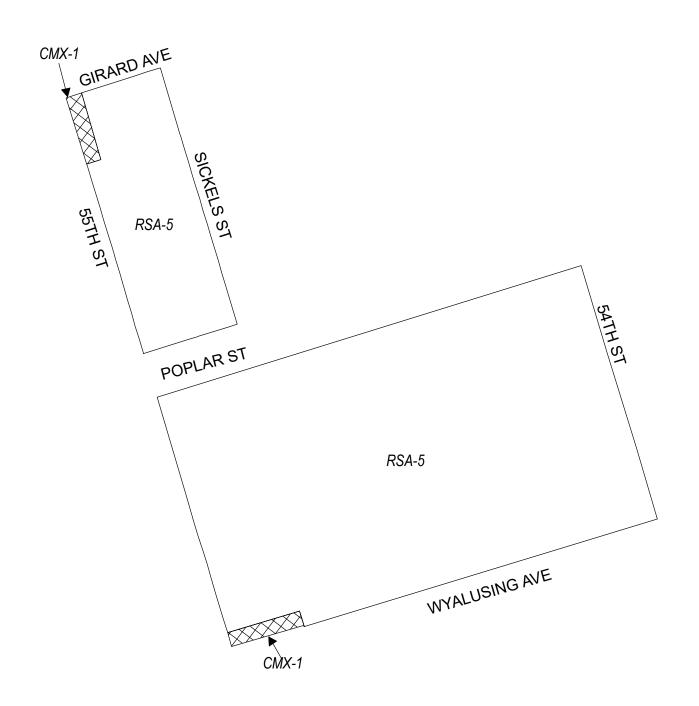
THE COUNCIL OF THE CITY OF PHILADELPHIA HEREBY ORDAINS:

SECTION 1. Pursuant to Section 14-106 of The Philadelphia Code, the Philadelphia Zoning Maps are hereby amended by changing the zoning designations of certain areas of land within an area bounded by Girard Avenue, 54th Street, Westminster Avenue, Haverford Avenue and 56th Street, from the existing zoning designations indicated on Maps "A1," "A2," set forth below, to the zoning designations indicated on Maps "B1," "B2," set forth below.

SECTION 2. This Ordinance shall become effective immediately.

Certified Copy

Map A1 Existing Zoning



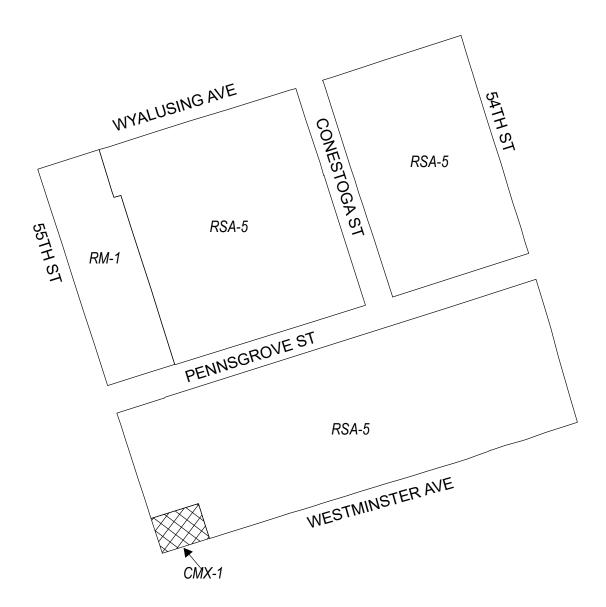
Zoning Districts

CMX-1, Commercial Mixed-Use

RSA-5, Residential Single-Family Attached

City of Philadelphia

Map A2 Existing Zoning



Zoning Districts

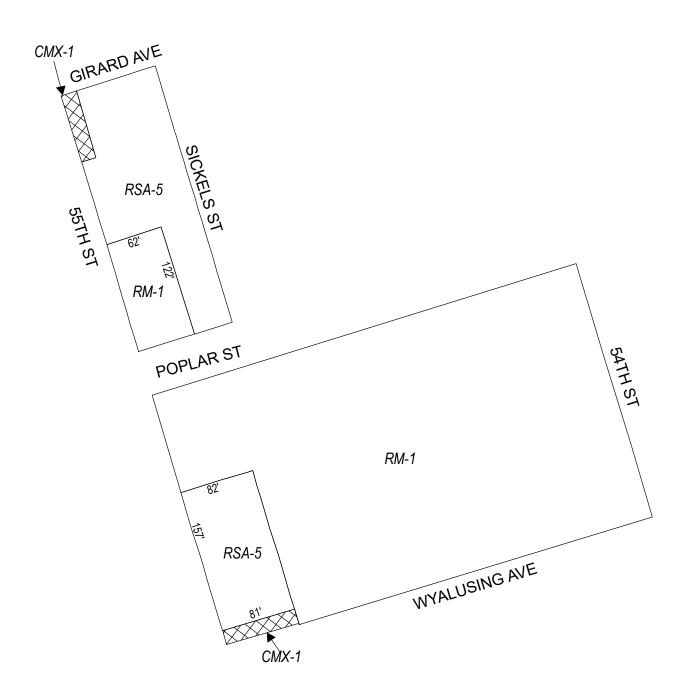
CMX-1, Commercial Mixed-Use

RM-1, Residential Multi-Family; RSA-5, Residential Single-Family Attached

City of Philadelphia

Ν

Map B1 Proposed Zoning



Zoning Districts

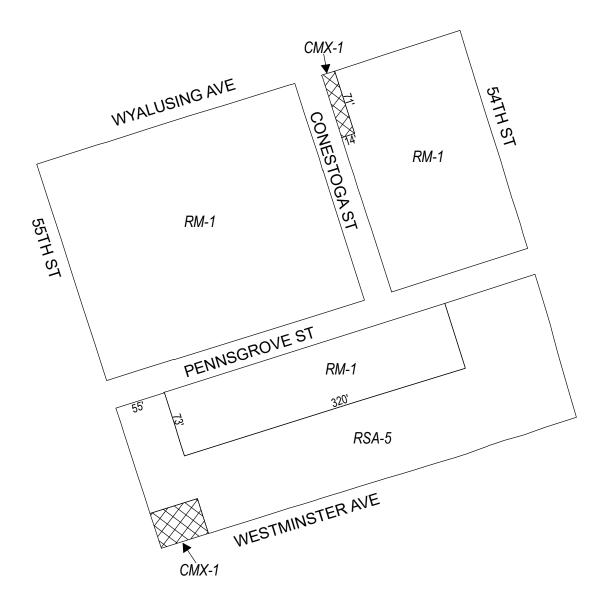
CMX-1, Commercial Mixed-Use

RM-1, Residential Multi-Family Attached; RSA-5, Residential Single-Family Attached



Ν

Map B2 Proposed Zoning



Zoning Districts

CMX-1, Commercial Mixed-Use

RM-1, Residential Multi-Family; RSA-5, Residential Single-Family Attached

BILL NO. 220005 continued

Certified Copy

CERTIFICATION: This is a true and correct copy of the original Bill, Passed by the City Council on March 10, 2022. The Bill was Signed by the Mayor on March 23, 2022.

Michael & Decker

Michael A. Decker Chief Clerk of the City Council