

(Bill No. 090169)

AN ORDINANCE

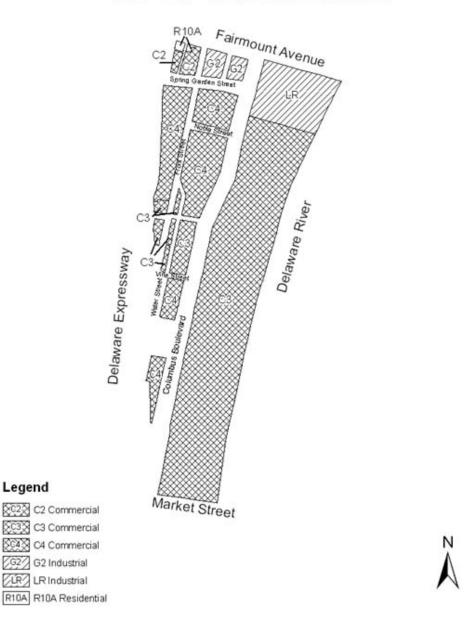
To amend the Philadelphia Zoning Maps by changing the zoning designations of certain areas of land located within an area bounded by Berks Street, Delaware River, Market Street and Interstate 95.

THE COUNCIL OF THE CITY OF PHILADELPHIA HEREBY ORDAINS:

SECTION 1. Pursuant to Section 14-103 of The Philadelphia Code, The Philadelphia Zoning Maps are hereby amended by changing the zoning designations of certain areas of land within an area bounded by Berks Street, Delaware River, Market Street and Interstate 95, from the existing zoning designations indicated on Maps "A1", "A2", and "A3" set forth below to the zoning designations indicated on Maps "B1", "B2" and "B3" set forth below.

SECTION 2. This Ordinance shall become effective immediately.

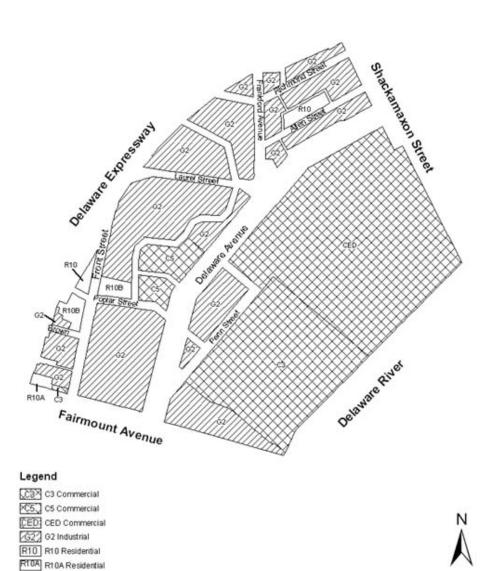
MAP A1 - EXISTING ZONING



Legend

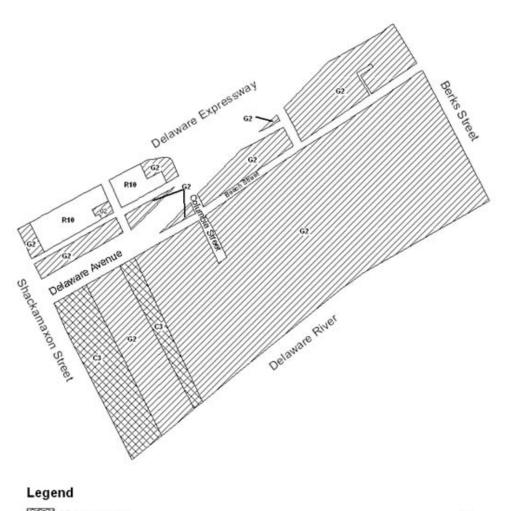
G2 G2 Industrial LR Industrial

MAP A2 - EXISTING ZONING



R10B R10B Residential

MAP A3 - EXISTING ZONING

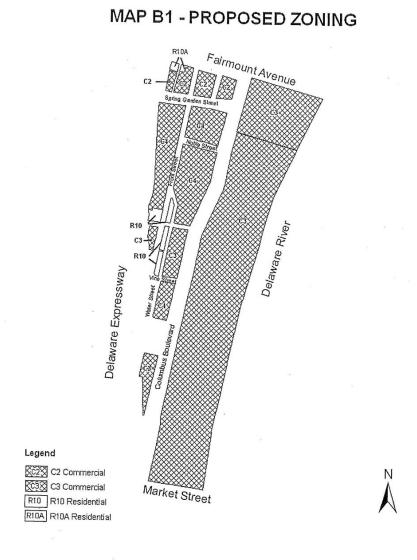






BILL NO. 090169 continued

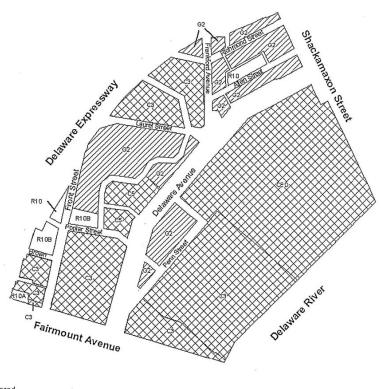
Certified Copy



BILL NO. 090169 continued

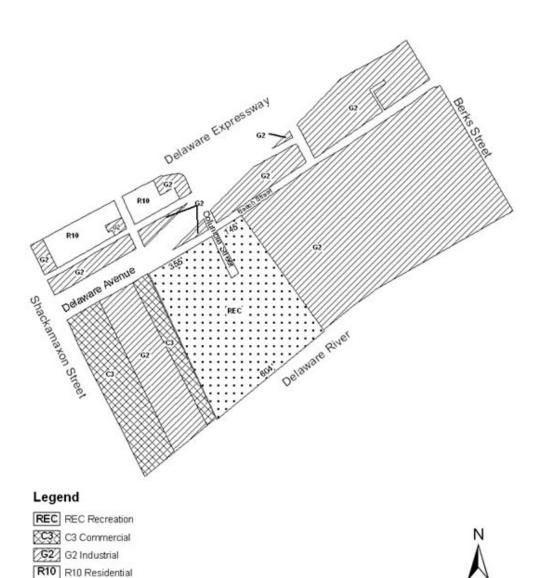
Certified Copy

MAP B2 - PROPOSED ZONING



Ceg en d
C3 C3 Commercial
C5) C5 Commercial
CED C5C C5C Commercial
C52 C5 C4 hdustrial
R10 R10 Residential
R10A R10A Residential
R10B R10B Residential

MAP B3 - PROPOSED ZONING



..End

BILL NO. 090169 continued

Certified Copy

CERTIFICATION: This is a true and correct copy of the original Bill, Passed by the City Council on June 11, 2009. The Bill was Signed by the Mayor on June 24, 2009.

Patricia Rafferty

Patricia Refferty

Chief Clerk of the City Council