City of Philadelphia



(Bill No. 110312)

AN ORDINANCE

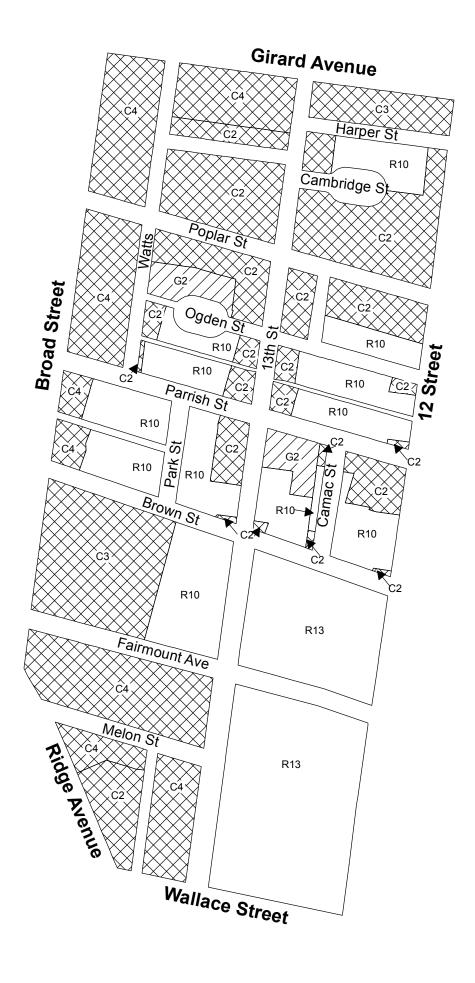
To amend the Philadelphia Zoning Maps by changing the zoning designations of certain areas of land located within an area bounded by Girard Avenue, 9th Street, Fairmount Avenue, 10th Street, Wallace Street, and Broad Street.

THE COUNCIL OF THE CITY OF PHILADELPHIA HEREBY ORDAINS:

SECTION 1. Pursuant to Section 14-103 of The Philadelphia Code, the Philadelphia Zoning Maps are hereby amended by changing the zoning designations of certain areas of land within an area bounded by Girard Avenue, 9th Street, Fairmount Avenue, 10th Street, Wallace Street, and Broad Street, from the existing zoning designations indicated on Map "A1" and "A2" set forth below to the zoning designations indicated on Map "B1" and "B2" set forth below.

SECTION 2. This Ordinance shall become effective immediately.

BILL NO. 110312 City of Philadelphia MAP A1 - EXISTING ZONING



Legend

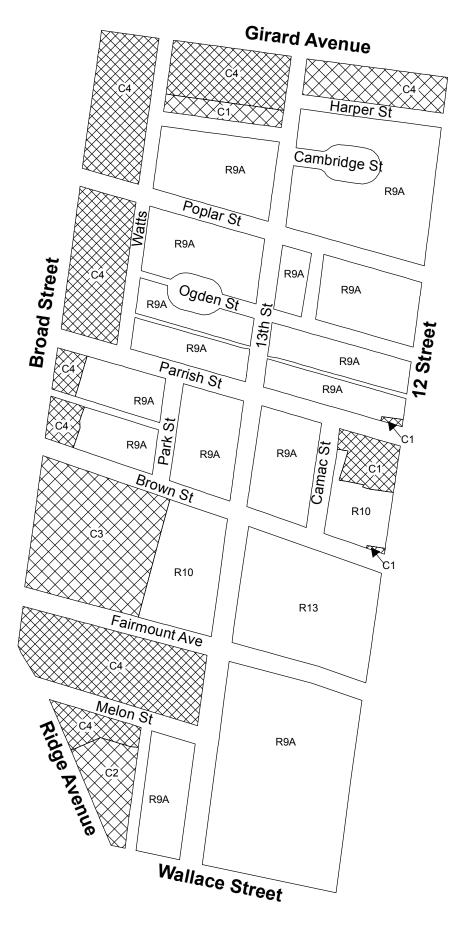
C2C2 CommercialC3C3 CommercialC4C4 CommercialG2G2 IndustrialR10R10 ResidentialR13R13 Residential

BILL NO. 110312 City of Philadelphia MAP A2 - EXISTING ZONING

Certified Copy



BILL NO. 110312 MAP B1 - PROPOSED ZONING Certified Copy

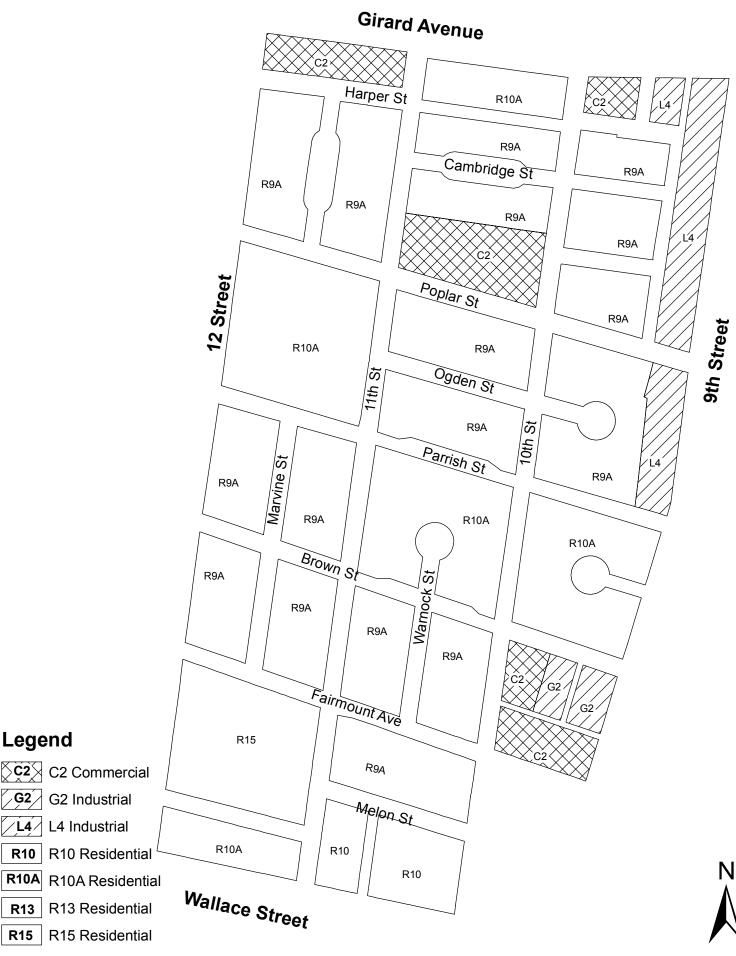


Legend

C1 Commercial C2 C2 Commercial C3 C3 Commercial C4 C4 Commercial R10 R10 Residential R13 R13 Residential R9A R9A Residential REC REC Recreation

City of Philadelphia

BILL NO. 110312 MAP B2 - PROPOSED ZONING Certified Copy



City of Philadelphia

City of Philadelphia

BILL NO. 110312 continued

Certified Copy

CERTIFICATION: This is a true and correct copy of the original Bill, Passed by the City Council on June 16, 2011. The Bill was Signed by the Mayor on July 19, 2011.

Michael & Decker

Michael A. Decker Chief Clerk of the City Council