

(Bill No. 110648)

AN ORDINANCE

Authorizing and directing the revision of lines and grades on a portion of City Plan Nos. 305 and 306 by placing on the City Plan Delaware Avenue from Lewis Street to Buckius Street and authorizing the opening thereof; authorizing the opening of certain portions of Delaware Avenue from the northeast side of Lewis Street to a point approximately 205 feet southwest, and the opening of certain portions of Buckius Street from Delaware Avenue to Bath Street; and authorizing the acquisition of certain slope easements adjacent to the right-of-way lines of Delaware Avenue to be placed on the City Plan hereunder, all under certain terms and conditions.

WHEREAS, It is the intent of Council herein to newly authorize all actions previously authorized in Bill No. 080131 (approved March 26, 2008); now, therefore

THE COUNCIL OF THE CITY OF PHILADELPHIA HEREBY ORDAINS:

SECTION 1. Pursuant to Section 11-402 of The Philadelphia Code, the Board of Surveyors of the Department of Streets is hereby authorized to revise the lines and grades on a portion of City Plan Nos. 305 and 306 by placing on the City Plan Delaware Avenue from Lewis Street to Buckius Street.

SECTION 2. By virtue of and in pursuance of the authority vested in it by the Acts of Assembly, Council hereby authorizes the opening of Delaware Avenue from Lewis Street to Buckius Street, the opening of the unopened portions of Delaware Avenue (currently on the City Plan, partially opened) from the northeasterly side of Lewis Street to a point approximately two-hundred five feet southwestwardly therefrom, and the opening of the unopened portions of Buckius Street (currently on the City Plan, partially opened) from Delaware Avenue to Bath Street.

SECTION 3. The Commissioner of Public Property, on behalf of the City of Philadelphia, is hereby further authorized to acquire by purchase, dedication, donation, condemnation, or agreement in lieu of condemnation certain slope easements adjacent to the right-of-way lines of Delaware Avenue to be opened pursuant to this Ordinance for the purpose of supporting and protecting the area within the right-of-way lines, including the placement and maintenance of drainage facilities to protect the highway. Acquisition by the City of property as a slope easement shall not prevent the property owner from making any use of the area covered by the slope easement so long as that use is not detrimental to the support of the highway or the safety of the traveling public. The said slope easements to be acquired are more fully described in Exhibit "A" attached hereto.

BILL NO. 110648 continued

Certified Copy

SECTION 4. The portions of the said proposed Delaware Avenue extending through property owned by the City of Philadelphia are hereby declared legally open and are to be so entered upon the records of the Department of Streets effective upon confirmation by the Board of Surveyors of the City Plan changes authorized by this Ordinance.

SECTION 5. The City Solicitor is hereby authorized to review and to approve all instruments and documents necessary to effectuate this Ordinance, which instruments and documents shall contain such terms and conditions as the City Solicitor shall deem necessary or appropriate to protect the interests of the City.

SECTION 6. Exhibit "A" to this Ordinance shall be kept on file by the Chief Clerk and shall be available for public inspection.

NO.		NA PA
STREETS N	No.	
No.		BI
		LL NC
). 110
IENT MARKING,	1	필 648
SEDIMENT TROI PLAN	1	SHEE
N	1	SHEE
(UPON REQUEST)	ST)	

City	of Ph	iladel	phia
------	-------	--------	------

L.E.U.	L.E.U. FEDERAL PROJECT No.	SHEET
	DEPARTMENT OF STREETS No.	
	STATE PROJECT No.	BI
		LL NO.
	ALSO INCLUDED :	1106
	SIGNING, PAVEMENT MARKING, — AND LIGHTING PLAN	필 648
	EROSION AND SEDIMENT POLLUTION CONTROL PLAN	SHEE
	STRUCTURE PLAN -	SHEE
	CROSS SECTION (UPON REQUEST)	

PHILADELA HO

Camden

CITY OF

CITY OF PHILADELPHIA

DRAWING AUTHORIZING ACQUISITION OF

DEPARTMENT OF STREETS

RIGHT-OF-WAY FOR

THE EXTENSION OF DELAWARE AVENUE STA. 699+50.00 TO STA. 748+39.05 FROM LEWIS ST. TO BUCKIUS ST.

TOTAL LENGTH 4836.12 L.F. 0.9 MI.

PUC APPLICATION DOCKET NUMBER

ADT 2006 = N/A ADT 2026 = N/A DHV = N/A D = N/A T = N/A CLASS OF HIGHWAY — PRINCIPAL ARTERIAL DESIGN SPEED — 35 M.P.H.
PAVEMENT SECTION — VARIES 25' TO 62' MEDIAN WIDTH — NONE DESIGN DESIGNATION

URBAN ENGINEERS INC 530 WALNUT STREET PHILADELPHIA, PENNSYLVANIA PREPARED BY

Certified Copy CITY OF PHILADELPHIA RECOMMENDED: DEPUTY SECRETARY PENNA. DEPT. OF TRANSPORTATION 20 20 RECOMMENDED RECOMMENDED APPROVED

PHILADELPHIA

LOCATION MAP SCALE: 1" = 8000

Delaware

PURSUANT TO REQUIREMENTS OF ACT 187 (1996), REFERRED TO AS THE UNDERGROUND UTILITY LINE PROTECTION LAW, WHICH AMENDED ACT 287 UNDERGROUND UTILITY LINE PROTECTION LAW, WHICH AMENDED ACT 287 (1974) OF THE LEGISLATURE OF THE COMMONWEALTH OF PENNSYLVANIA, A THE CONTRACTOR IS REQUIRED TO NOTIFY ALL UTILITIES WHETHER OR NOTON NOTED ABOVE, NOT LESS THAN THREE (3) NOR MORE THAN TEN (10) WORKING DAYS PRIOR TO BEGINNING WORK. SERIAL # FOR THIS PROJECT IS #1926211.

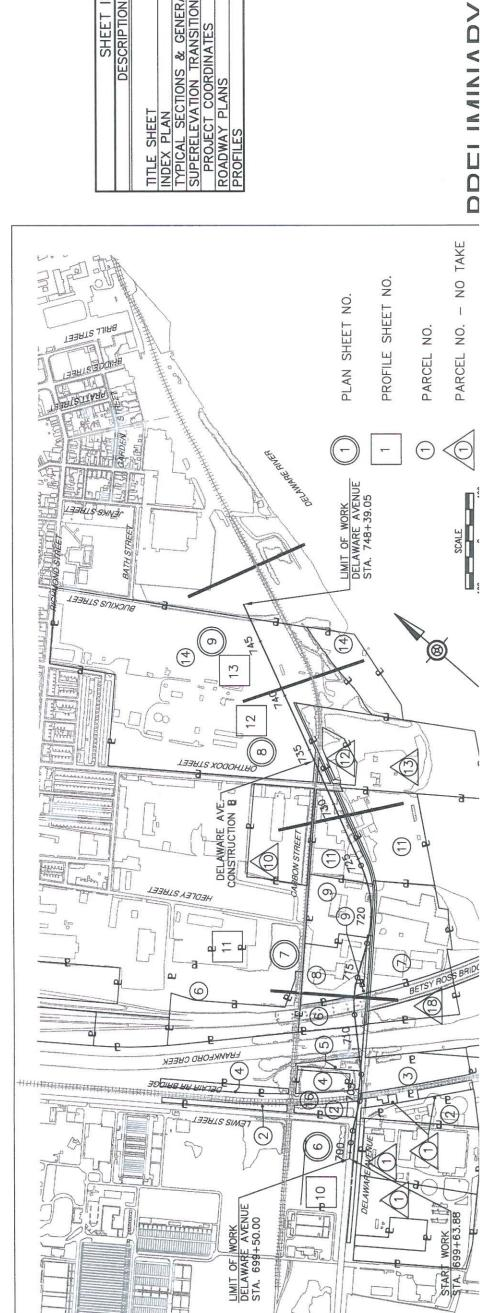
REQUIRED RIGHT-OF-WAY (CITY OWNED)

EASEMENT

LEGEND RIGHT-OF-WAY COLOR SCHEME

	UNIT CAMPEN SITE	The state of the s		BE HANNER HAVER
		THEIR S	DELAWARE AVE. CONSTRUCTION B 12 13 9	ABON STREET
*141	e 33	ORD CREEK	4 (4) (4) (4) (4) (4) (4) (4) (4) (4) (4	
		E	HIS SIME T	

NTIFIED (PHILADELPHIA STREET LIGHT 1401 JFK BOL PHILADELPHIA	ATTENTON: M 215-686-551 PHILADELPHIA TRAFFIC DIVIS 1401 JFK BOL PHILADELPHIA	ATTENTION: M 215-686-669 PHILADELPHIA 800 W. MONT PHILADELPHIA ATTENTON: M	SUNESYS 202 TITUS AV WARRINGTON: N	267-927-20
LIST OF IDENTIFIED (VERIZON COMMUNICATIONS 900 RACE STREET PHILADELPHIA, PA 19107 PATENTION: MS. CLAIRE T. ZAPF	215—351—6025 PECO ENERGY COMPANY 830 SCHUYLKILL AVENUE PHILADELPHIA, PA 19146 ATTENTION: MR. EDWARD MCBRIDE 215—731—3235	PHILADELPHIA WATER DEPARTMENT 1101 MARKET STREET, 2ND FLOOR PHILADELPHIA, PA 19107 ATTENTION: MR. RICH WILLIAMS 215-685-6270	MCI WORLDCOM, INC. 630 CLARK AVENUE KING OF PRUSSIA, PA 19406 ATTENTION: MR. CHARLES MATTIS 610-337-6737	TRANSCO GAS PIPE LINE CORP. 214 CARNEGIE CTR. – SUITE 300 PRINCETON, NJ 08540–6233 ATTENTION: MR. DANIEL SCHWEITZER 609–497–3838
C	Company assenger Corporation Is Pipeline Corporation Authority	Services Services L.L.C. poration and Linda A. Hicks ity for Industrial Development	poration orporation ity for Industrial Development		



Certified Copy

6,7,8,9

8 8 8 8

NOTES

INTEL SILENTIALISM SECTIONS & GENERAL NO SUPERELEVATION TRANSITIONS & PROJECT COORDINATES ROADWAY PLANS PROFILES

TITLE SHEET

SHEET NO.

SHEET INDEX

FROM LEWIS ST. TO BUCKIUS ST.

DELAWARE AVENUE

EXTENSION

LIST OF IDE	LIST OF IDENTIFIED UTILITIES
VERIZON COMMUNICATIONS	PHILADELPHIA DEPARTMENT OF STREET STREET LIGHTING DIVISION, RM 900 MSI
PHILADELPHIA, PA 19107	1401 JFK BOULEVARD
ATTENTION: MS. CLAIRE T. ZAPF	PHILADELPHIA, PA 19102
215–351–6025	AIIENION: MR. JOSEPH DOYLE' 215-686-5515
PECO ENERGY COMPANY	0
830 SCHUYLKILL AVENUE	PHILADELPHIA DEPARTMENT OF STREET
PHILADELPHIA, PA 19146	TRAFFIC DIVISION, RM 830 MSB _
ATTENTION: MR. EDWARD MCBRIDE	1401 JFK BOULEVARD
215-731-3235	PHILADELPHIA, PA 19102
	ALIENTION: MK. MICHAEL JONESO
PHILADELPHIA WATER DEPARTMENT	215-686-6691
1101 MARKET STREET, 2ND FLOOR	
PHILADELPHIA, PA 19107	PHILADELPHIA GAS WORKS
ATTENTION: MR. RICH WILLIAMS	800 W. MONTGOMERY AVENUE
215-685-6270	PHILADELPHIA, PA 19122
	ATTENTION: MR. RANDALL GYORY
MCI WORLDCOM, INC.	215-684-6364
630 CLARK AVENUE	
KING OF PRUSSIA, PA 19406	SUNESYS
ATTENTION: MR. CHARLES MATTIS	202 TITUS AVENUE
610-337-6737	WARRINGTON, PA 18976
	ATTENTION: MR DAVE HAYWARD

PROPERTY OWNERS

OPEN MOUTH GRATE INLET SIZE WITH BICYCLE SAFE GRATE

(4)

TC 39.14 - TOP OF CURB ELEVATION BC 38.64 - BOTTOM OF CURB ELEVATION

EXISTING CURB TO REMAIN

Ntility Symbol phone Co.

LEGEND EXISTING FEATURES

PROPOSED CURB

essure Fire Service e Telephone Co. lectric Co.

LEGEND PROPOSED FEATURES

4'G GRATE INLET SIZE

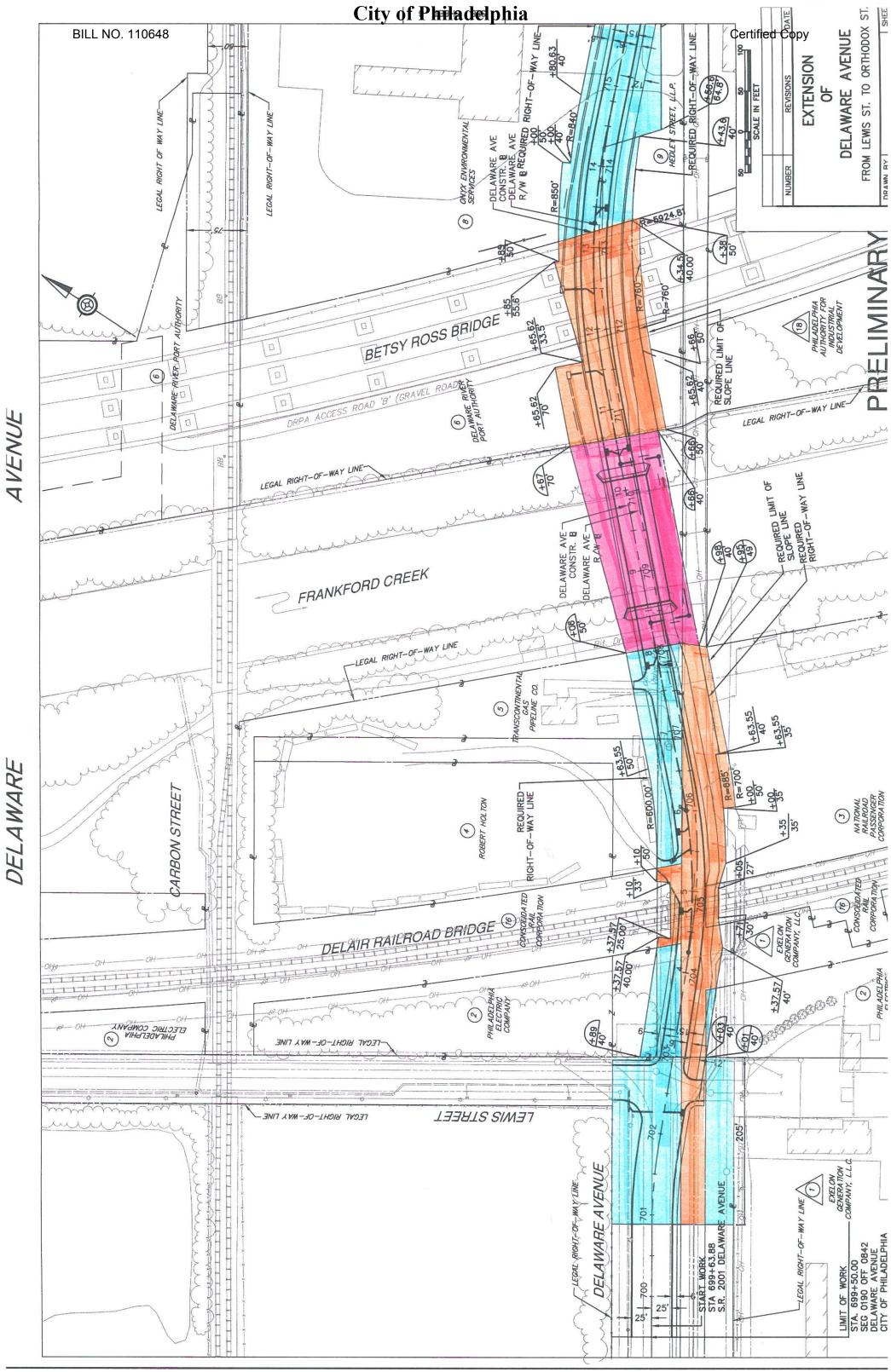
PROPOSED MANHOLE

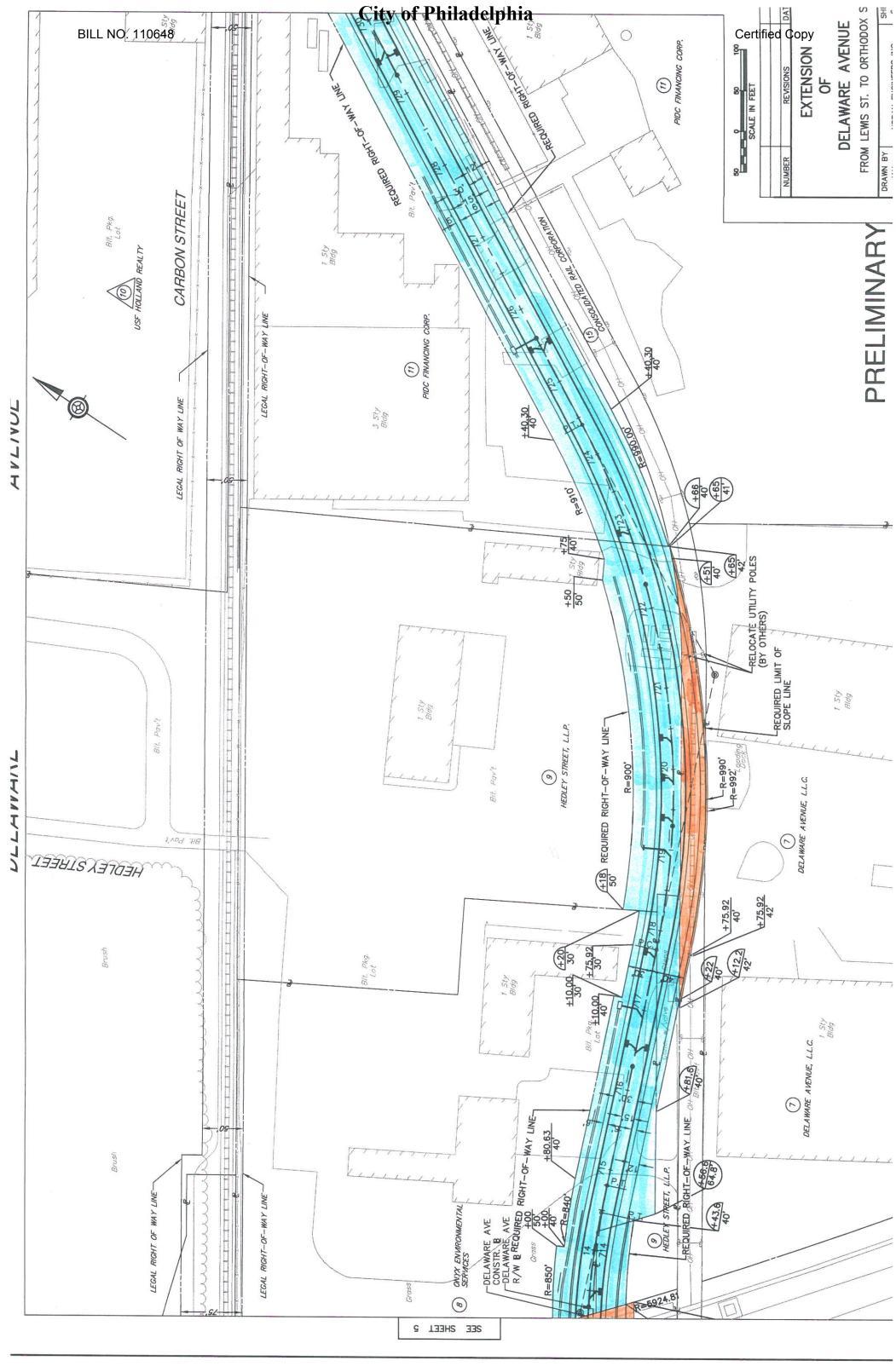
C.R. = CURB RADIUS

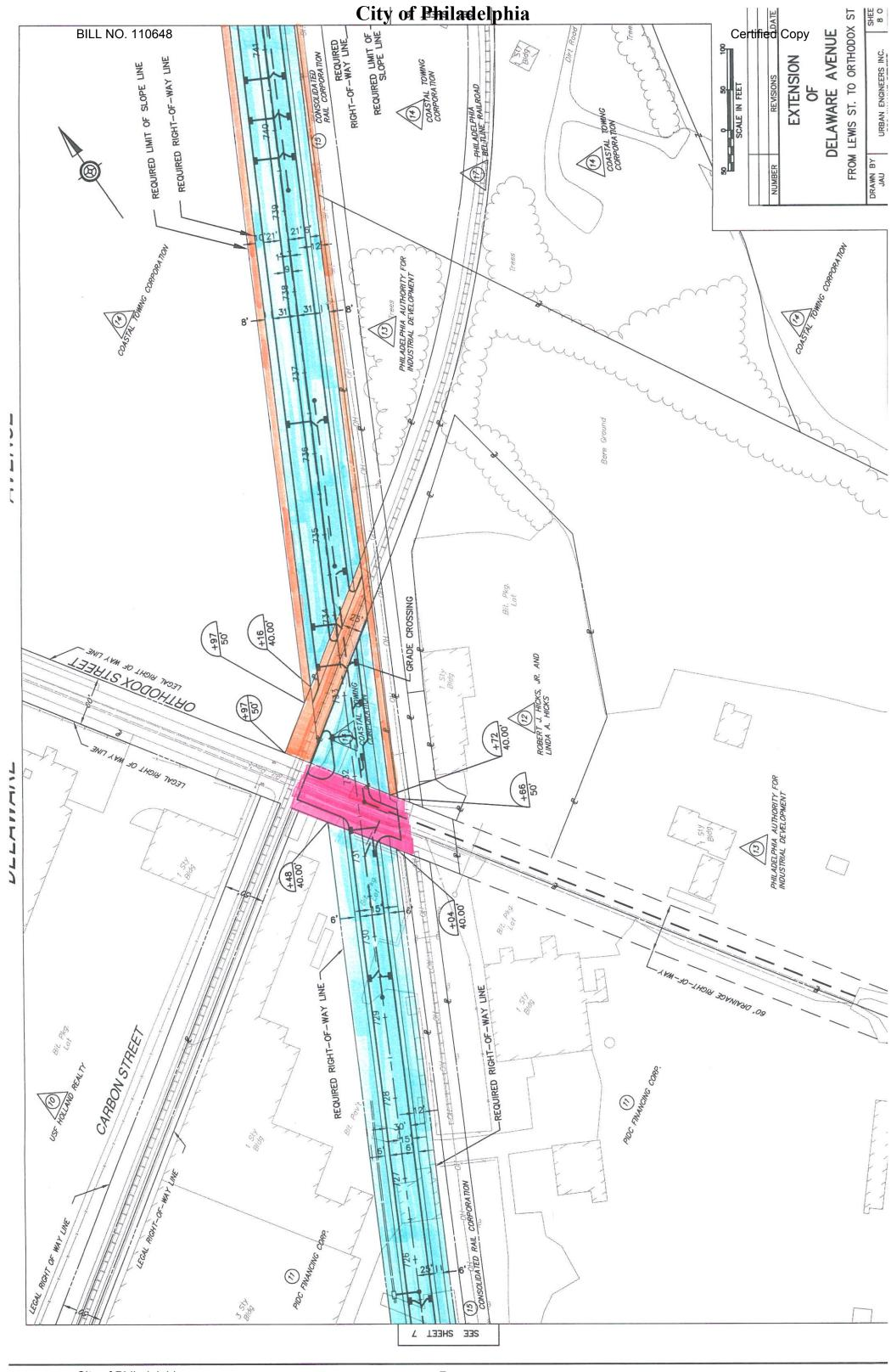
PROPOSED INLET CONNECTION

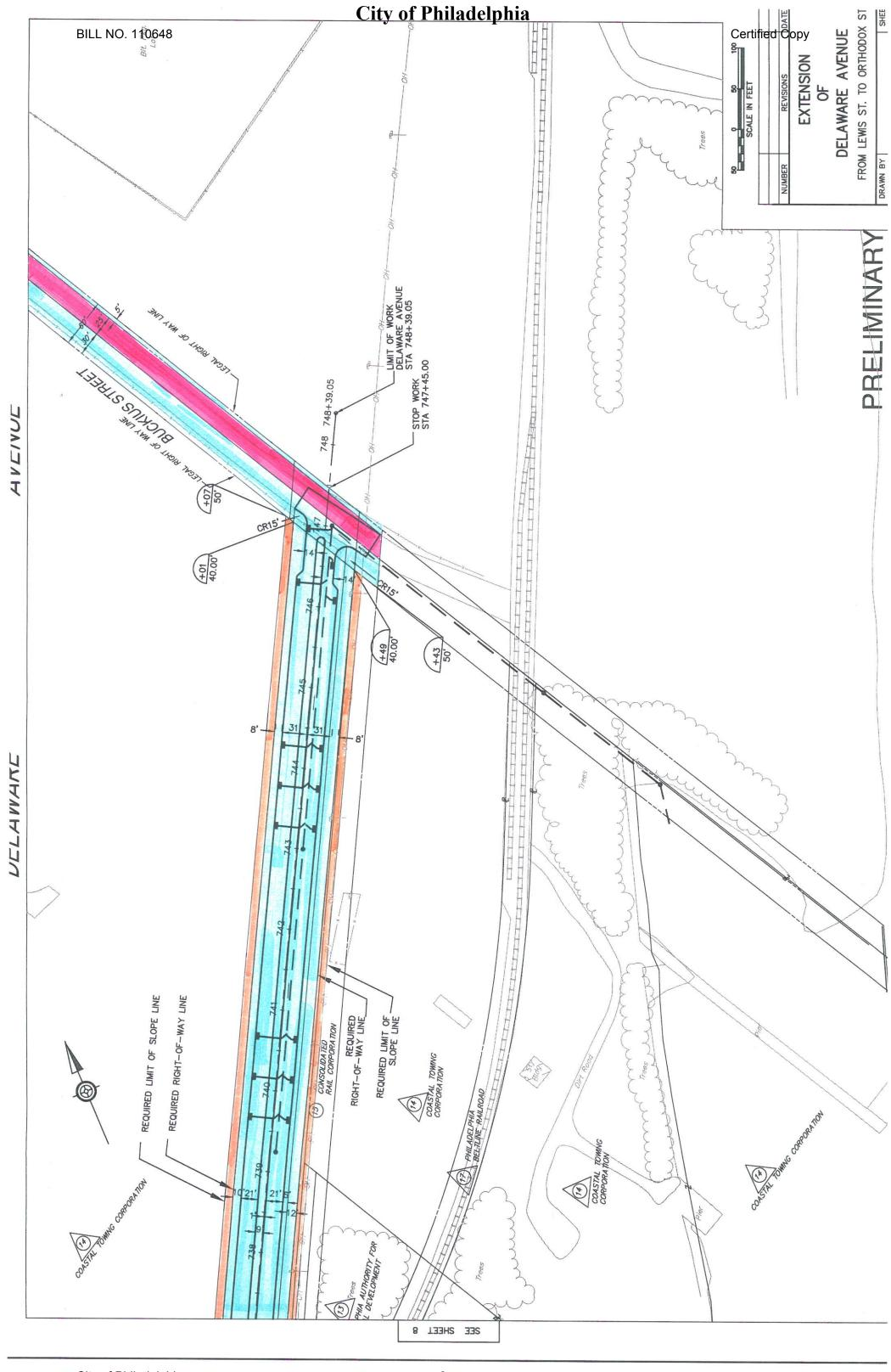
PARALLEL DITCH

CUT/FILL SLOPE LINES









BILL NO. 110648 continued	Certified Copy

BILL NO. 110648 continued

Certified Copy

CERTIFICATION: This is a true and correct copy of the original Bill, Passed by the City Council on November 3, 2011. The Bill was Signed by the Mayor on November 14, 2011.

Michael A. Decker

Michael A. Decker

Chief Clerk of the City Council