

#### (Bill No. 120275)

### AN ORDINANCE

To amend the Philadelphia Zoning Maps by changing the zoning designations of certain areas of land located within an area bounded by Spring Garden Street, North 33rd Street, Hamilton Street, and North 34th Street from "R-5" Residential to "C-2" Commercial.

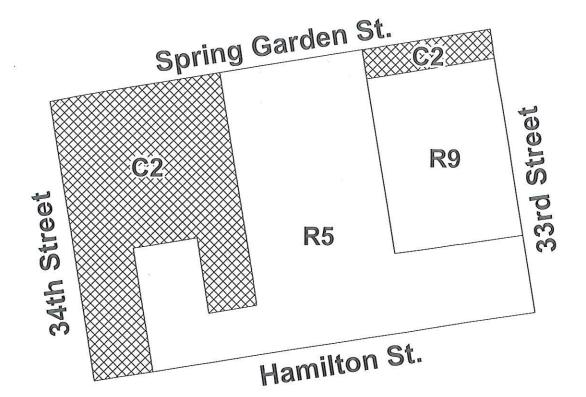
#### THE COUNCIL OF THE CITY OF PHILADELPHIA HEREBY ORDAINS:

SECTION 1. Pursuant to Section 14-103 of The Philadelphia Code, The Philadelphia Zoning Maps are hereby amended by changing the zoning designations of certain areas of land located within an area bounded by Spring Garden Street, North 33rd Street, Hamilton Street, and North 34th Street from the existing zoning designations indicated on Map "A" attached hereto to the zoning designations indicated in Map "B" attached hereto.

SECTION 2. This Ordinance shall become effective immediately.

Certified Copy

## Map A - Existing Zoning

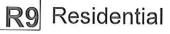




C2 Commercial



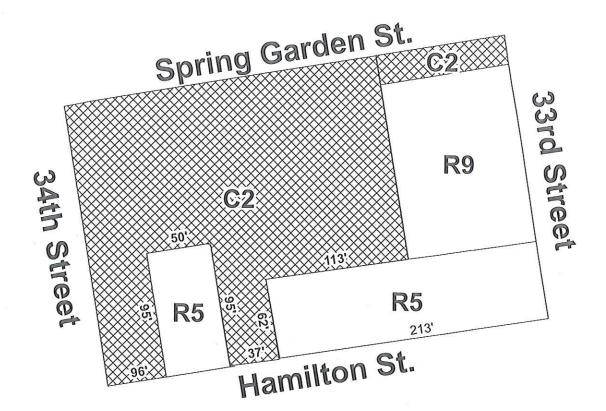
**R5** Residential





Certified Copy

## Map B - Proposed Zoning



# Legend



Commercial



Residential







City of Philadelphia

- 3 -

BILL NO. 120275 continued

**Certified Copy** 

CERTIFICATION: This is a true and correct copy of the original Bill, Passed by the City Council on June 14, 2012. The Bill was Signed by the Mayor on June 27, 2012.

Michael & Decker

Michael A. Decker Chief Clerk of the City Council