

(Bill No. 130349)

AN ORDINANCE

To amend the Philadelphia Zoning Maps by changing the zoning designations of certain areas of land located within an area bounded by Girard Avenue, Broad Street, Fairmount Avenue, 16th Street, Brown Street, Francis Street, Perkiomen Street, and 19th Street.

THE COUNCIL OF THE CITY OF PHILADELPHIA HEREBY ORDAINS:

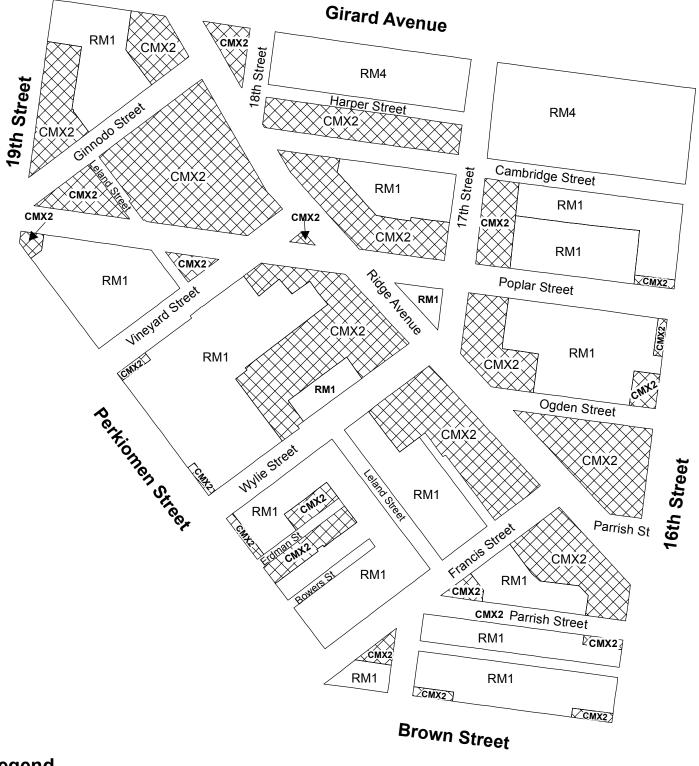
SECTION 1. Pursuant to Section 14-106 of The Philadelphia Code, the Philadelphia Zoning Maps are hereby amended by changing the zoning designations of certain areas of land within an area bounded by Girard Avenue, Broad Street, Fairmount Avenue, 16th Street, Brown Street, Francis Street, Perkiomen Street, and 19th Street, from the existing zoning designations indicated on Maps "A1" and "A2" set forth below to the zoning designations indicated on Maps "B1" and "B2" set forth below.

SECTION 2. This Ordinance shall become effective immediately.

BILL NO. 130349 continued

Certified Copy

MAP A1- EXISTING ZONING



Legend

RM1

CMX2 Commercial Mixed Use

RM1 Residential Multi Family

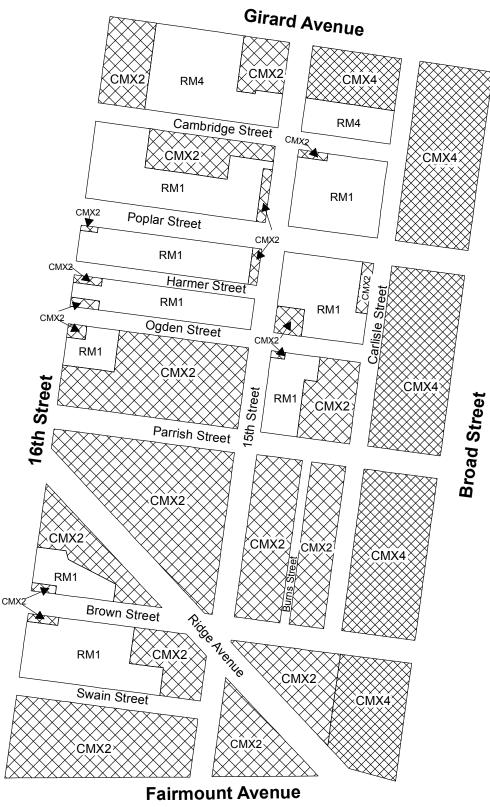
RM4 Residential Multi Family

BILL NO. 130349 continued

Certified Copy

Ν

MAP A2 - EXISTING ZONING



Legend

CMX2 Commercial Mixed

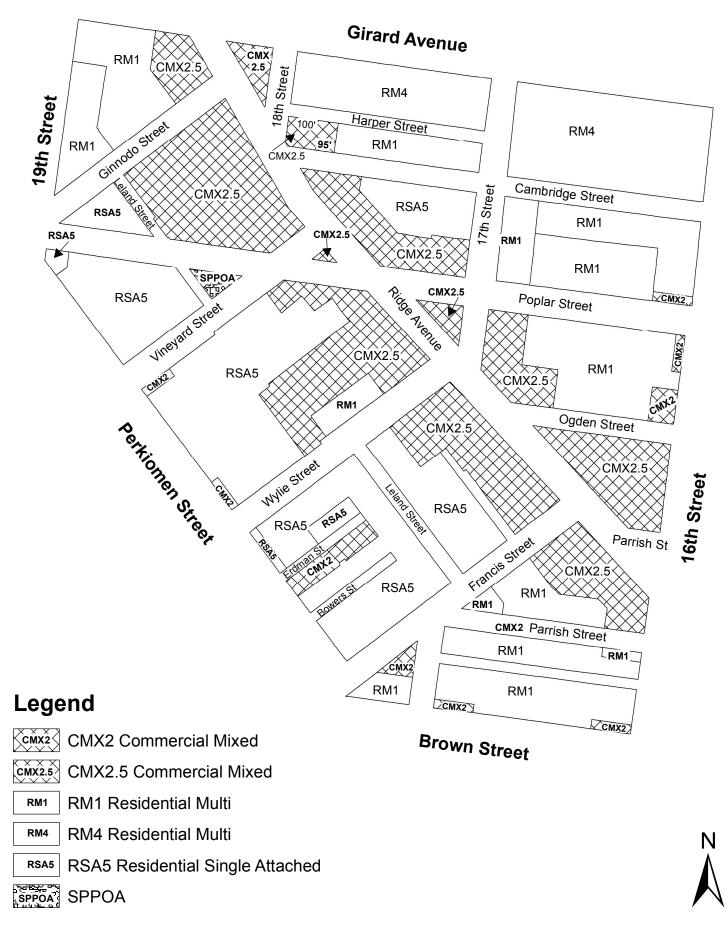
CMX4 Commercial Mixed

RM1 RM1 Residential Multi

RM4 Residential Multi City of Philadelphia

Certified Copy

MAP B1- PROPOSED ZONING

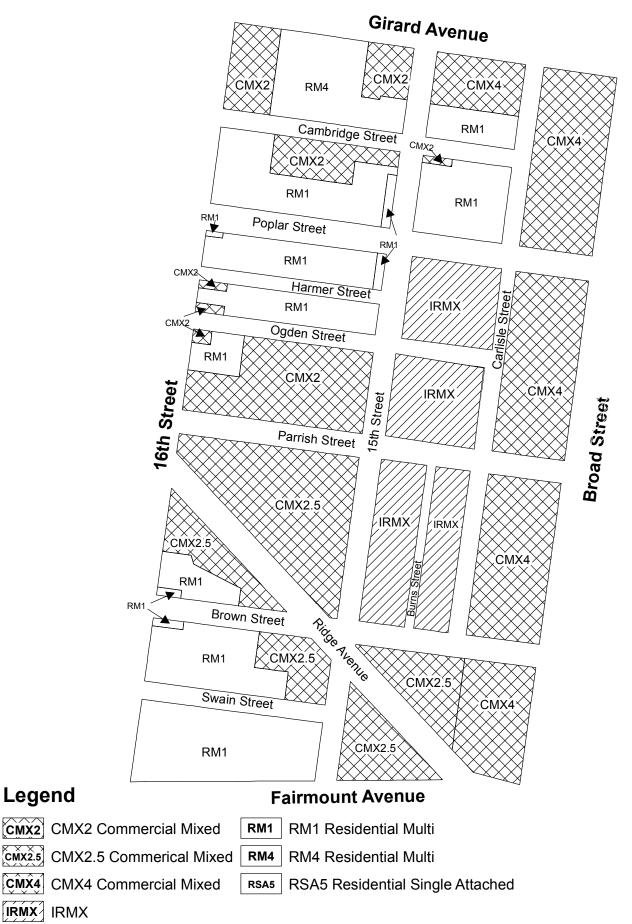


BILL NO. 130349 continued

Certified Copy

Ν

MAP B2 - PROPOSED ZONING



City of Philadelphia

BILL NO. 130349 continued

Certified Copy

CERTIFICATION: This is a true and correct copy of the original Bill, Passed by the City Council on June 13, 2013. The Bill was Signed by the Mayor on June 25, 2013.

Michael & Decker

Michael A. Decker Chief Clerk of the City Council