

#### (Bill No. 140053)

#### AN ORDINANCE

To amend the Philadelphia Zoning Maps by changing the zoning designations of certain areas of land located within an area bounded by Springfield Avenue (extended), 58th Street, Lindbergh Boulevard, 60th Street, Elmwood Avenue, 77th Street (extended), and Cobbs Creek.

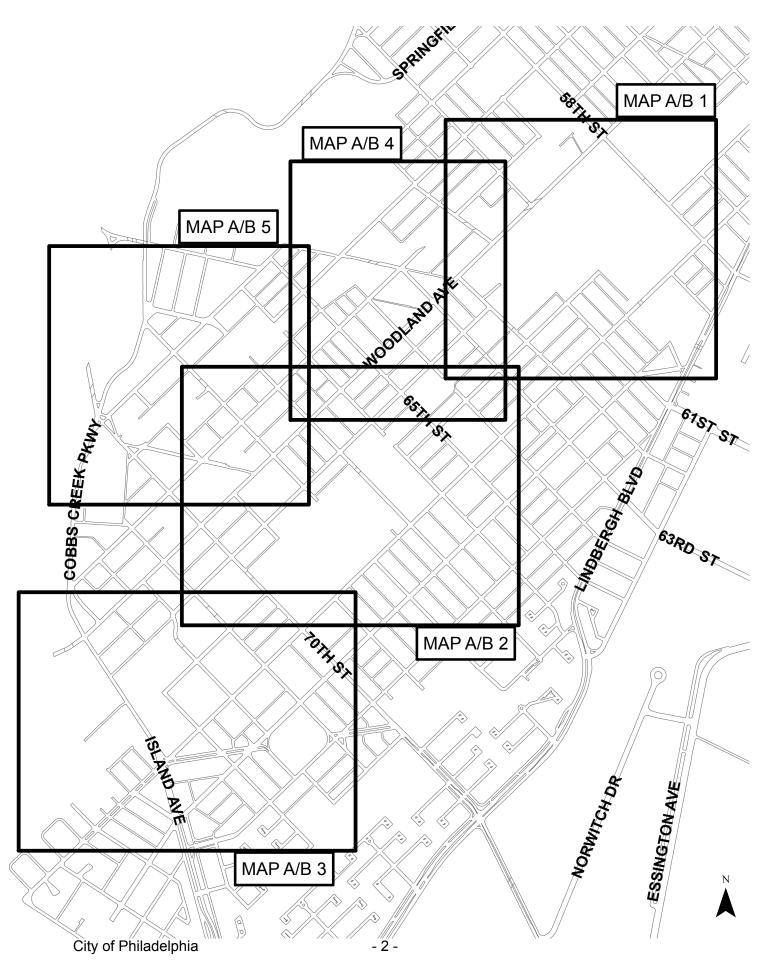
#### THE COUNCIL OF THE CITY OF PHILADELPHIA HEREBY ORDAINS:

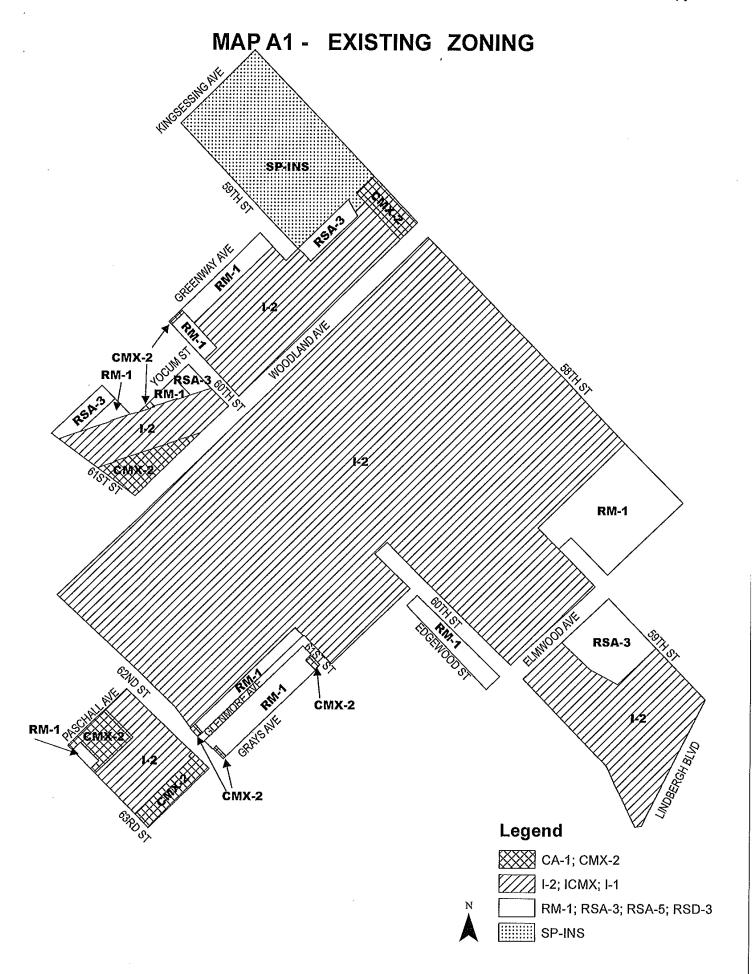
SECTION 1. Pursuant to Section 14-106 of The Philadelphia Code, the Philadelphia Zoning Maps are hereby amended by changing the zoning designations of certain areas of land within an area bounded by Springfield Avenue (extended), 58th Street, Lindbergh Boulevard, 60th Street, Elmwood Avenue, 77th Street (extended), and Cobbs Creek from the existing zoning designations indicated on Maps "A1" "A2" "A3" "A4" and "A5" set forth below to the zoning designations indicated on Maps "B1" "B2" "B3" "B4" and "B5" set forth below.

SECTION 2. This Ordinance shall become effective immediately.

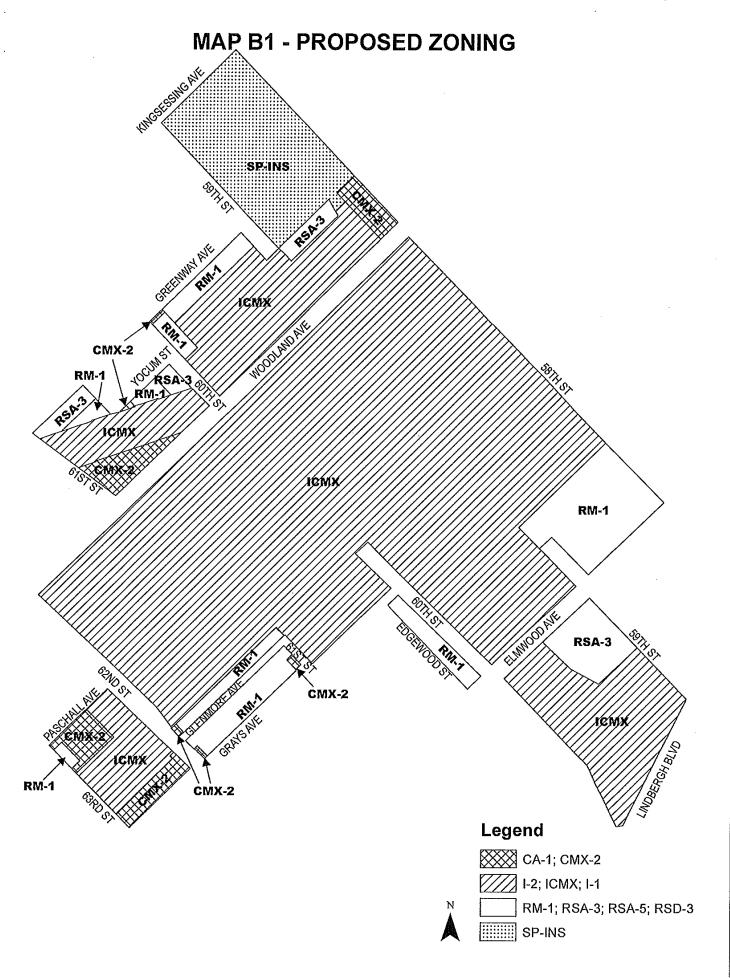
Certified Copy

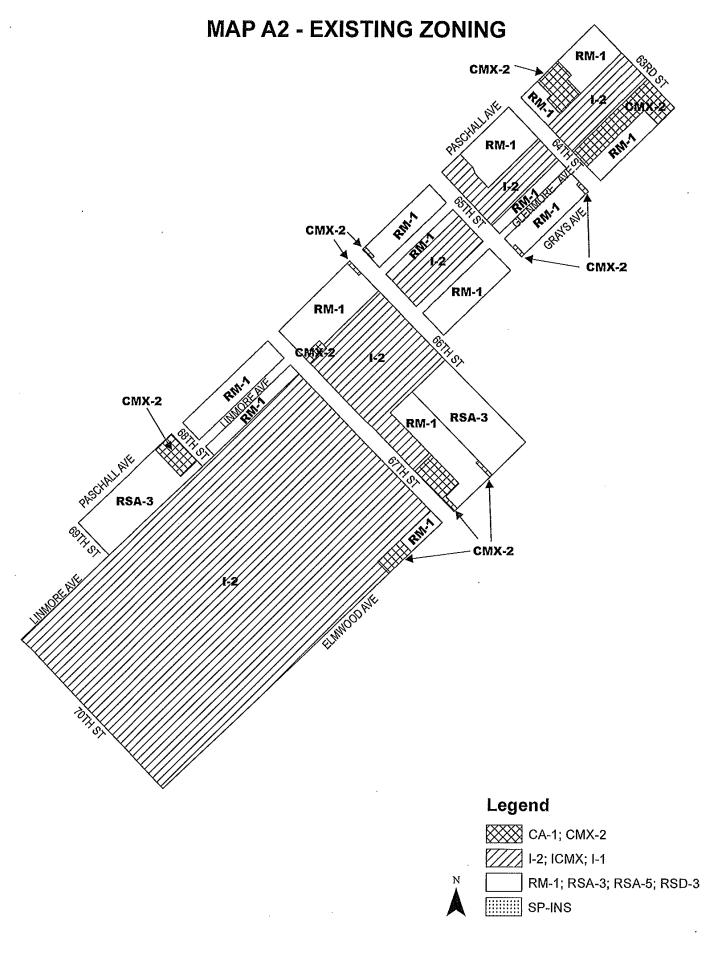
### Lower Southwest Area Map



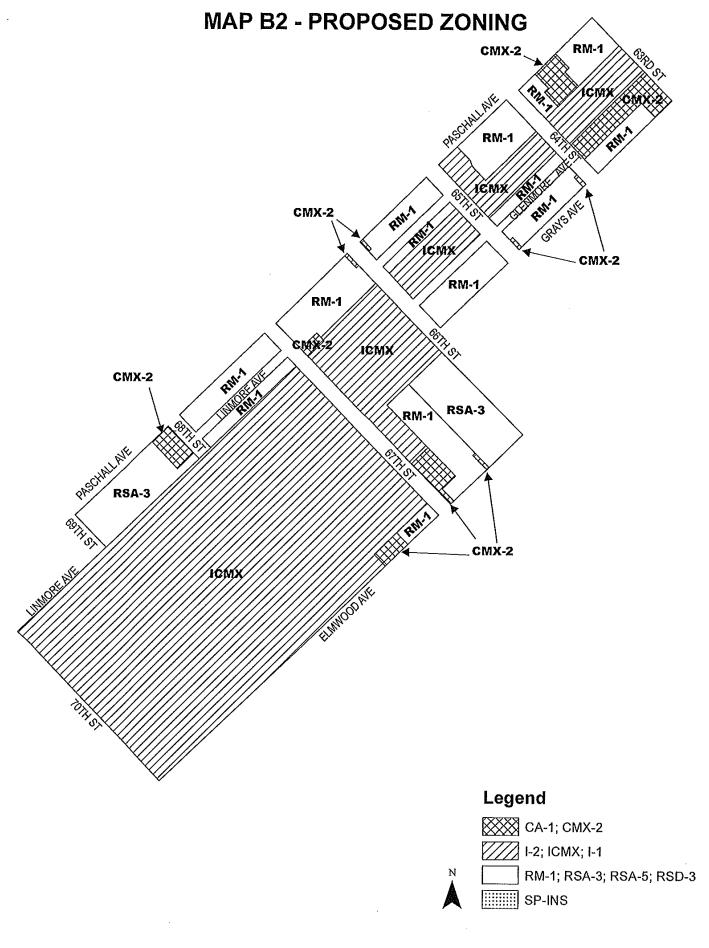


**Certified Copy** 

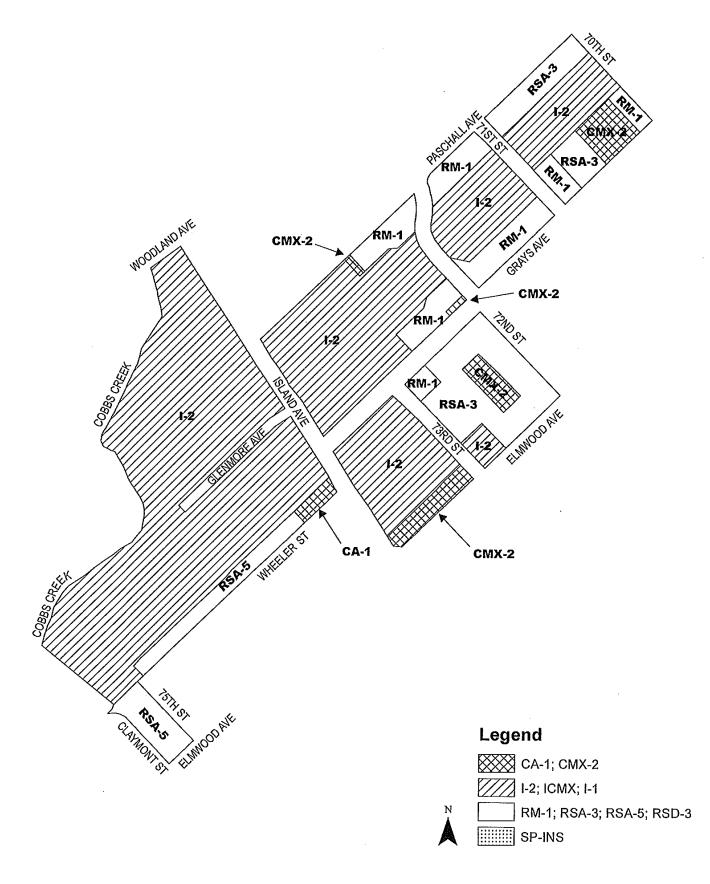




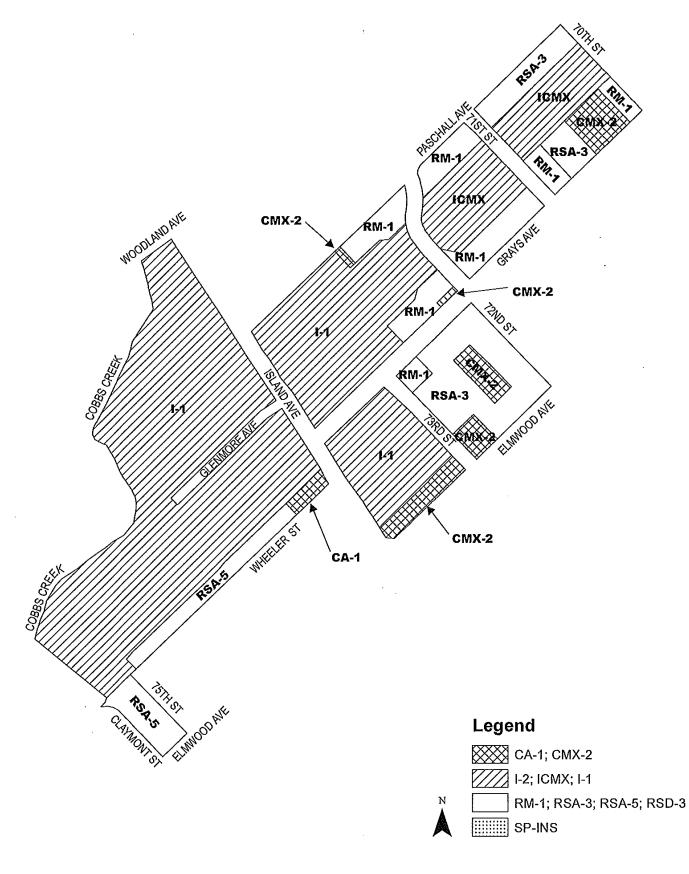
- 5 -



### **MAP A3 - EXISTING ZONING**

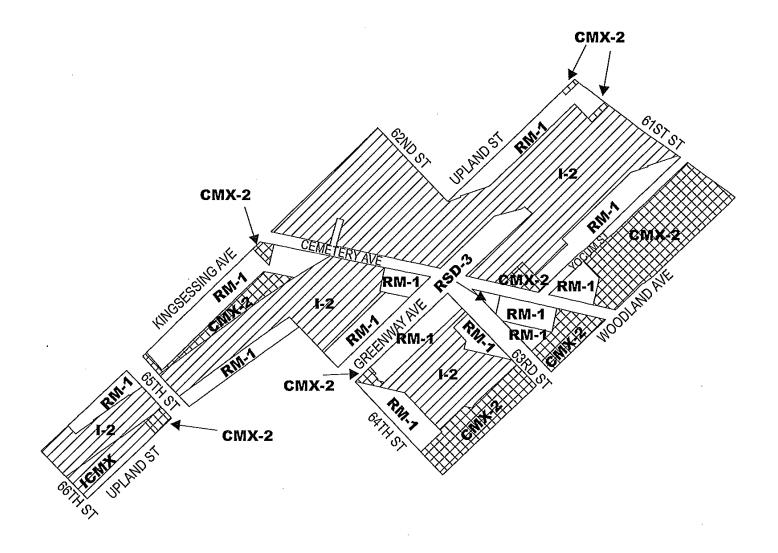


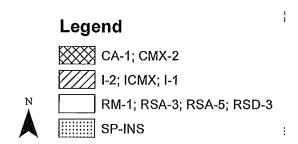
#### **MAP B3 - PROPOSED ZONING**



**Certified Copy** 

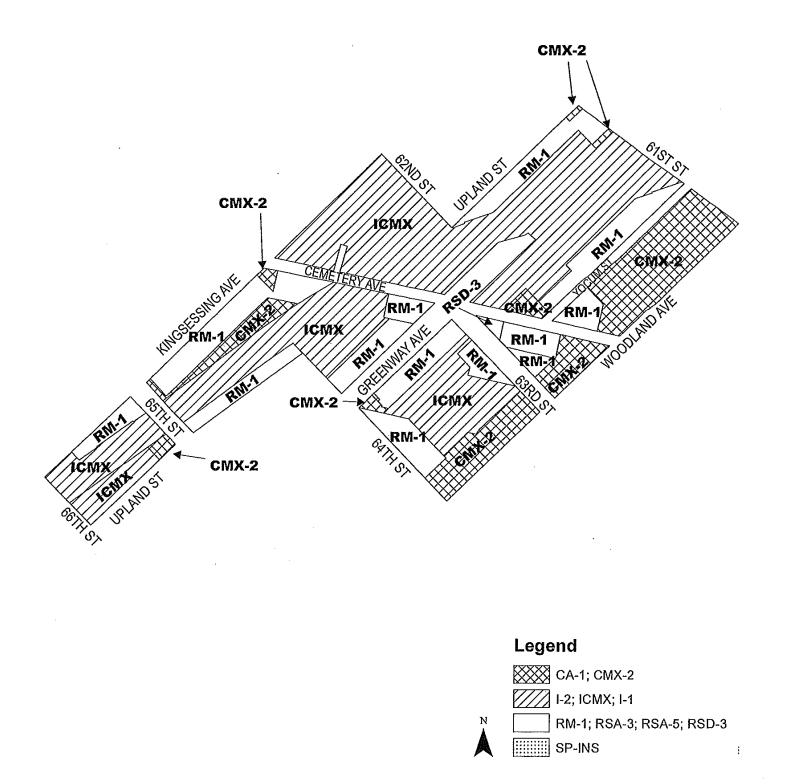
#### **MAP A4 - EXISTING ZONING**



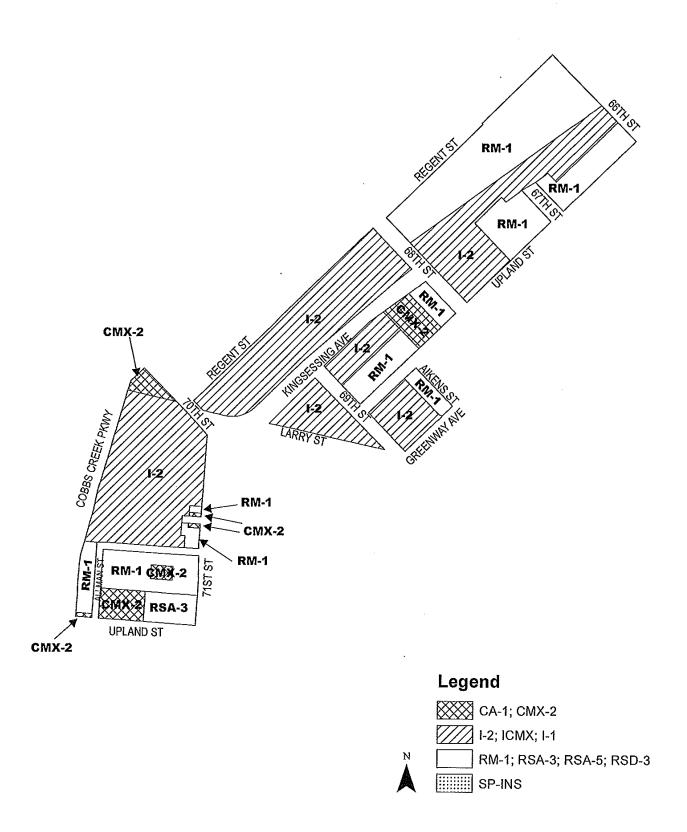


**Certified Copy** 

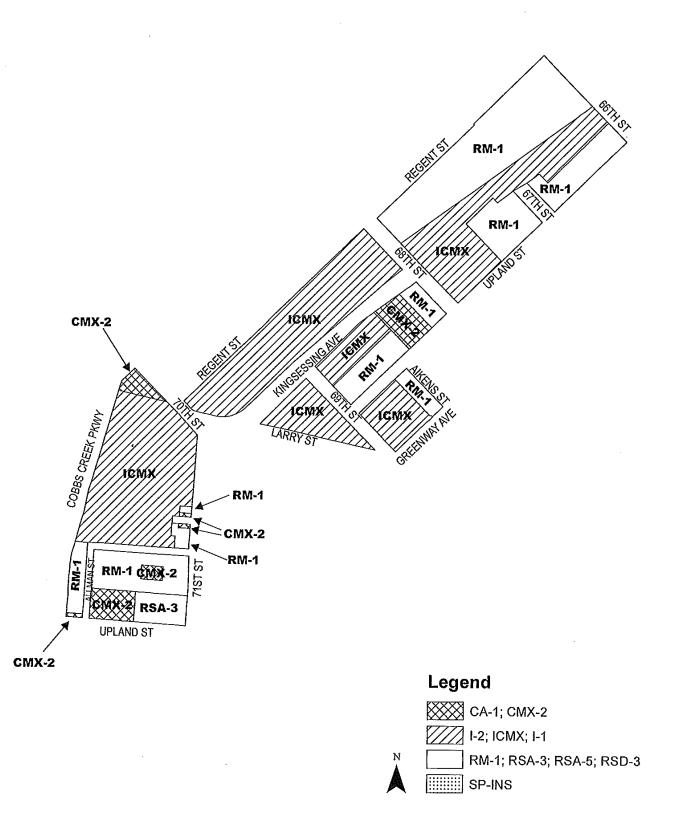
### **MAP B4 - PROPOSED ZONING**



### **MAP A5 - EXISTING ZONING**



#### **MAP B5 - PROPOSED ZONING**



BILL NO. 140053 continued

Certified Copy

BILL NO. 140053 continued

**Certified Copy** 

CERTIFICATION: This is a true and correct copy of the original Bill, Passed by the City Council on April 10, 2014. The Bill was Signed by the Mayor on April 23, 2014.

Michael A. Decker

Michael A. Decker Chief Clerk of the City Council