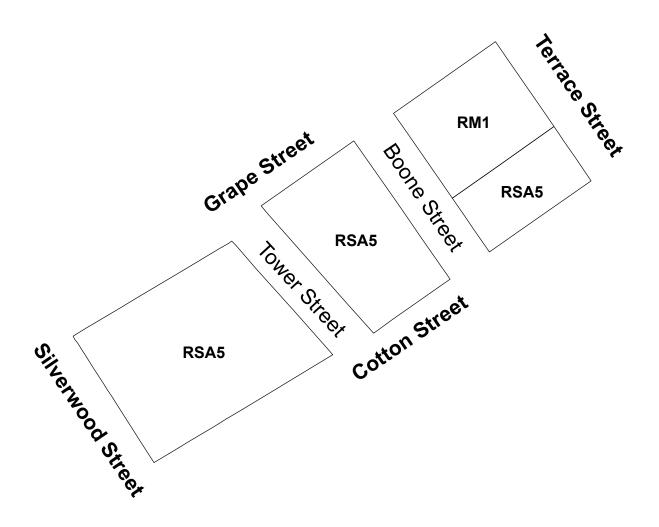
# **MAP A1 - EXISTING ZONING**



# Legend

RM1

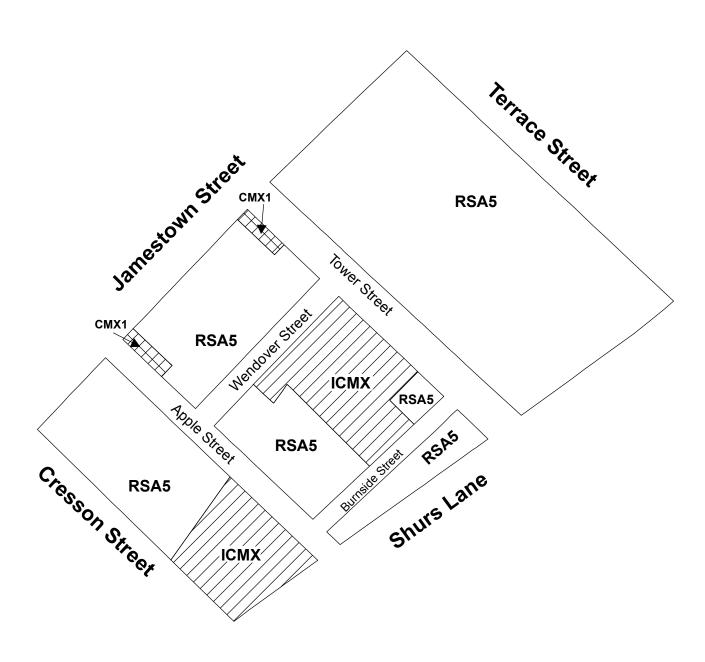
RM1 Residential Multi-Family

RSA5

RSA5 Residential Single Attached



#### **MAP A2 - EXISTING ZONING**



#### Legend

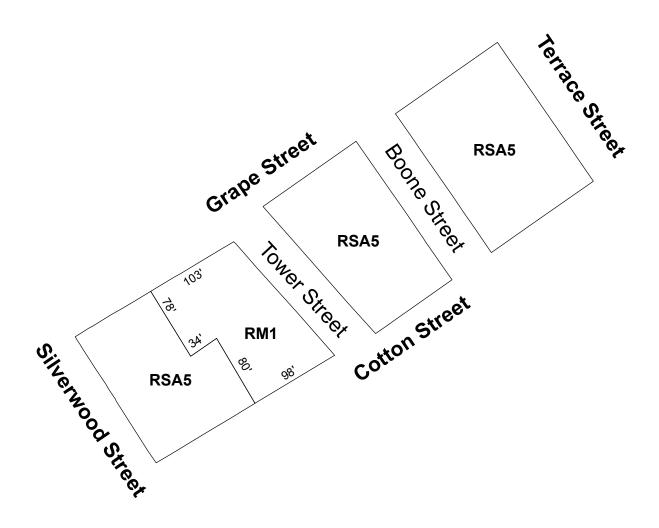
CMX1 Commercial Mixed-Use

ICMX Industrial Commercial Mixed-Use

RSA5 Residential Single Family



# **MAP B1 - PROPOSED ZONING**



#### Legend

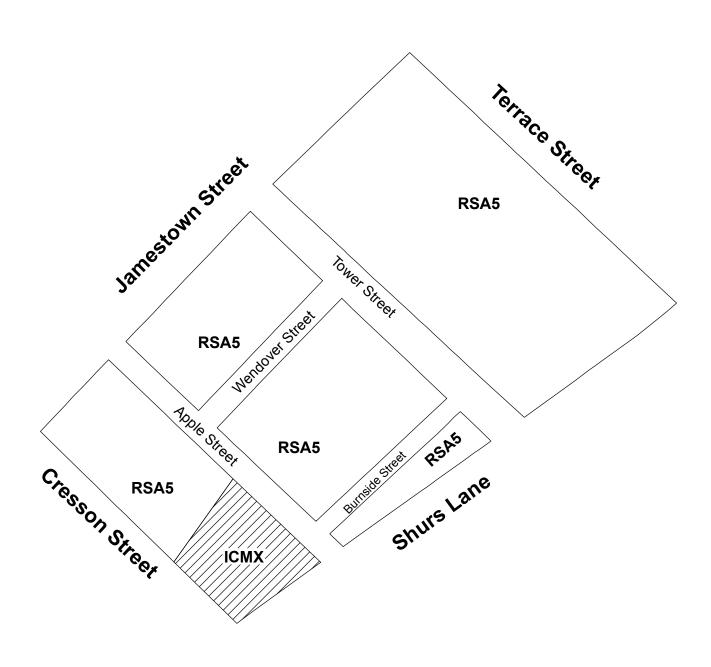
RM1

RM1 Residential Multi-Family

RSA5 Residential Single Family RSA5



# **MAP B2 - PROPSED ZONING**



# Legend



ICMX Industrial Commerical Mixed-Use



RSA5 Residential Single Family

