

City of Philadelphia

City Council Chief Clerk's Office 402 City Hall Philadelphia, PA 19107

Introduced October 29, 2015

Councilmember Tasco

Referred to the
Committee on Rules

AN ORDINANCE

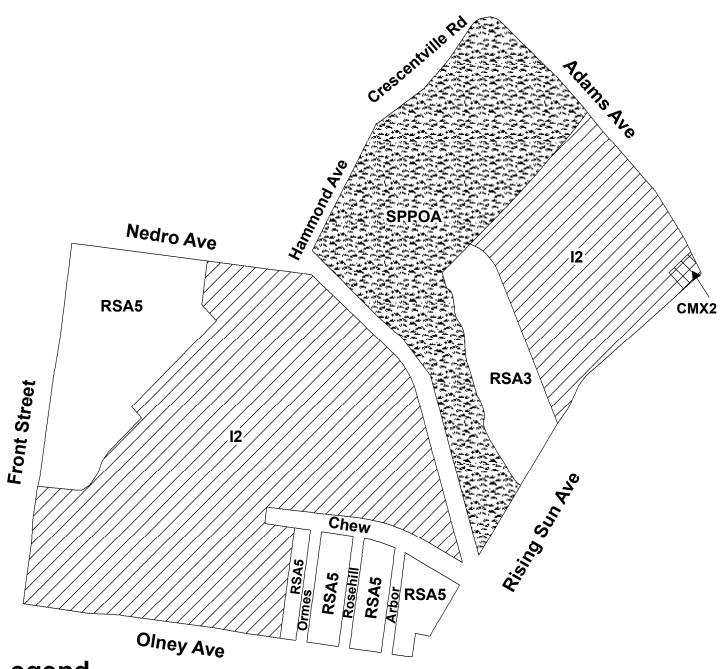
To amend the Philadelphia Zoning Maps by changing the zoning designations of certain areas of land located within an area bounded by Adams Avenue, Tabor Road, Harrison Street, Whitaker Avenue, Roosevelt Boulevard, Bingham Street, Olney Avenue, Front Street, Nedro Avenue, and Hammond Avenue.

THE COUNCIL OF THE CITY OF PHILADELPHIA HEREBY ORDAINS:

SECTION 1. Pursuant to Section 14-106 of The Philadelphia Code, the Philadelphia Zoning Maps are hereby amended by changing the zoning designations of certain areas of land within an area bounded by Adams Avenue, Tabor Road, Harrison Street, Whitaker Avenue, Roosevelt Boulevard, Bingham Street, Olney Avenue, Front Street, Nedro Avenue, and Hammond Avenue from the existing zoning designations indicated on Maps "A1," "A2," and "A3" set forth below to the zoning designations indicated on Maps "B1," "B2," and "B3" set forth below.

SECTION 2. This Ordinance shall become effective immediately.

MAP A1 - EXISTING ZONING



Legend

CMX2 CMX2 Neighborhood Commercial Mixed-Use

12 Medium Industrial

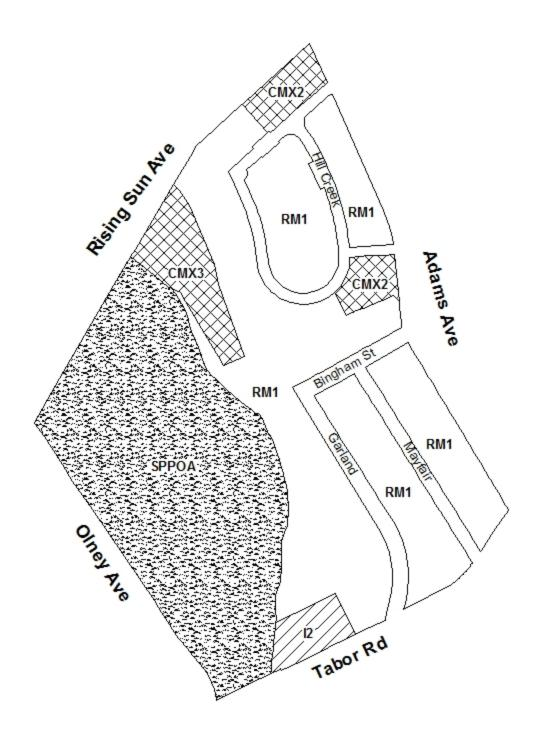
RSA3 Residential Single-Family Attached

RSA5 Residential Single-Family Attached

SPPOA SPPOA Active Parks and Open Space



MAP A2 - EXISTING ZONING



Legend

RM1

CMX2 Neighborhood Commercial Mixed-Use

CMX3 CMX3 Community Commercial Mixed-Use

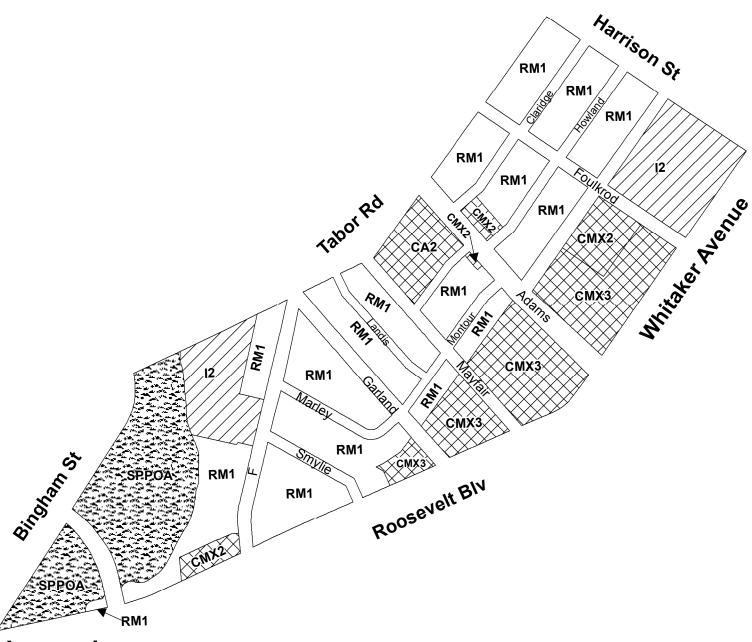
12 Medium Industrial

RM1 Residential Multi-Family

SPPOA Active Parks and Open Space



MAP A3 - EXISTING ZONING



Legend

RM1

CA2 Auto Oriented Commercial

CMX2 Neighborhood Commercial Mixed-Use

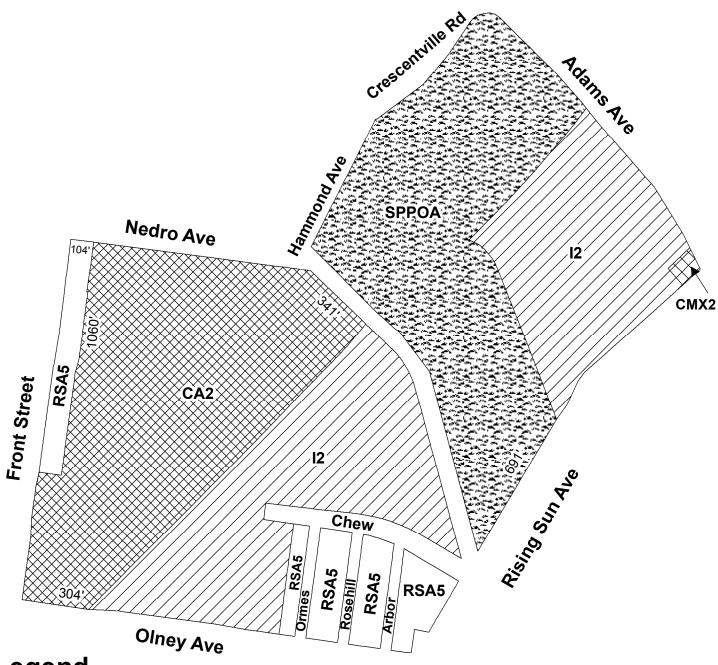
CMX3 CMX3 Community Commercial Mixed-Use

/ 12/ I2 Medium Industrial

RM1 Residential Multi-Family

SPPOA Active Parks and Open Space
City of Philadelphia - 4 -

MAP B1 - PROPOSED ZONING



Legend

CMX2 CMX2 Neighborhood Commercial Mixed-Use

CMX3 CA2 Commercial Mixed-Use

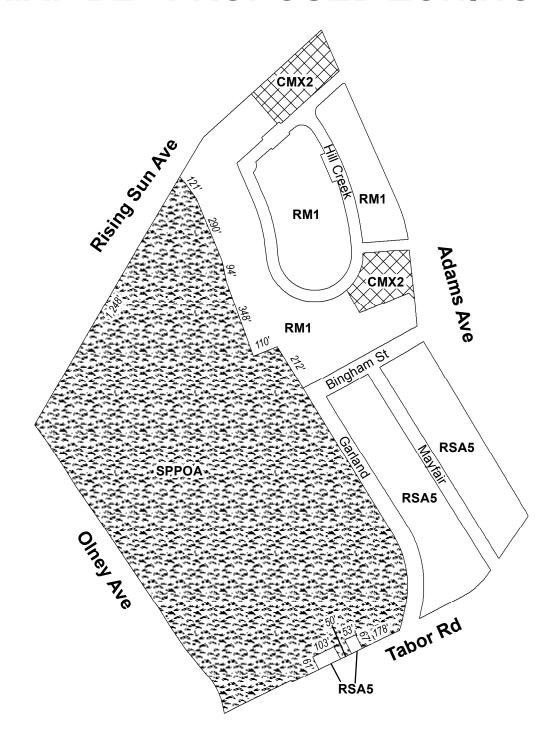
/l²// I2 Medium Industrial

RSA5 Residential Single-Family Attached

SPPOA SPPOA Active Parks and Open Space



MAP B2 - PROPOSED ZONING



Legend

RSA5

CMX2 CMX2 Neighborhood Commercial Mixed-Use

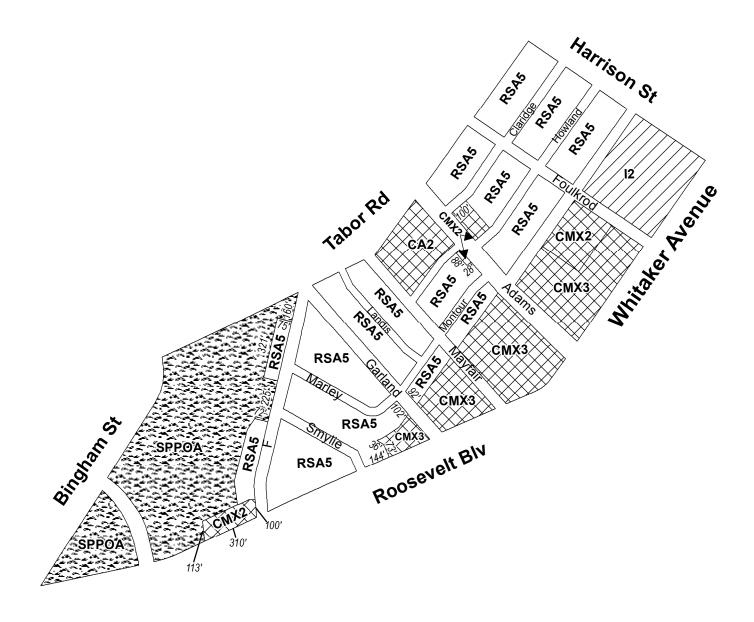
RM1 RM1 Residential Multi-Family

RSA5 Residential Single-Family Attached

SPPOA Active Parks and Open Space

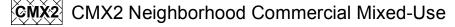


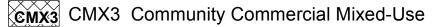
MAP B3 - PROPOSED ZONING



Legend







12 | I2 Medium Industrial

RSA5 Residential Single-Family Attached

SPPOA Active Parks and Open Space
City of Philadelphia



City of Philadelphia

BILL NO. 150810 continued