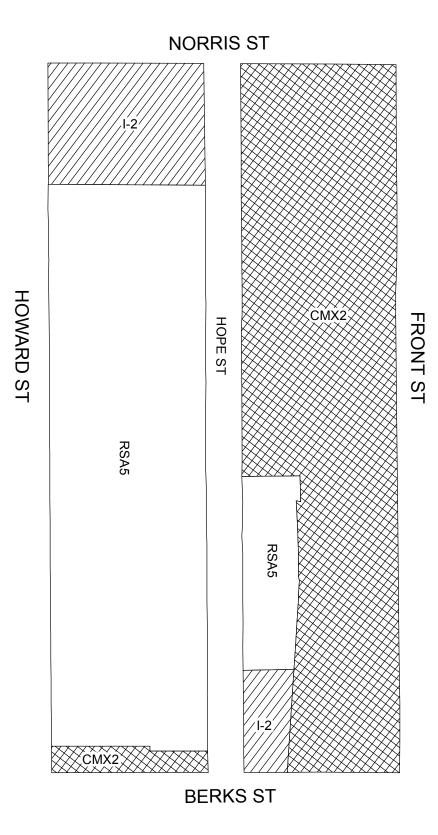
Map A1 Existing Zoning



Legend

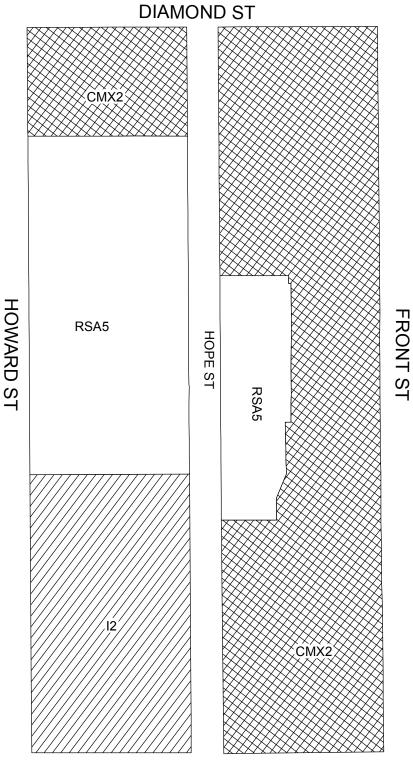
CMX-2, Neighborhood Commercial Mixed-Use

I-2, Medium Industrial

RSA-5, Residential Single Family



Map A2 Existing Zoning



NORRIS ST

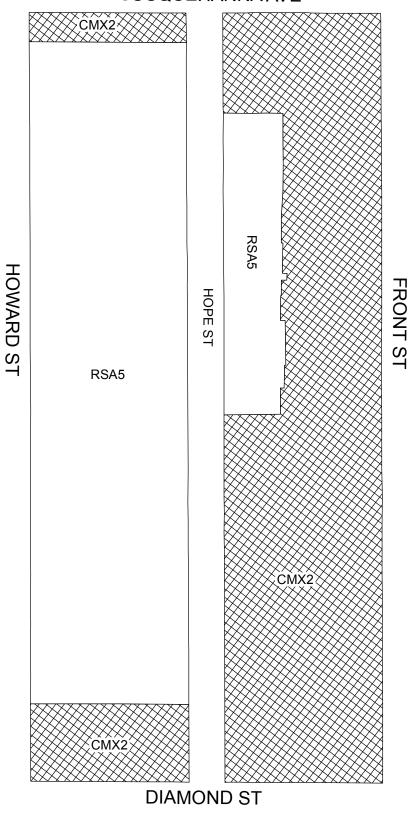
Legend

CMX-2, Neighborhood Commercial Mixed-Use
I-2, Medium Industrial
RSA-5, Residential Single-Family Attached



Map A3 Existing Zoning

SUSQUEHANNA AVE

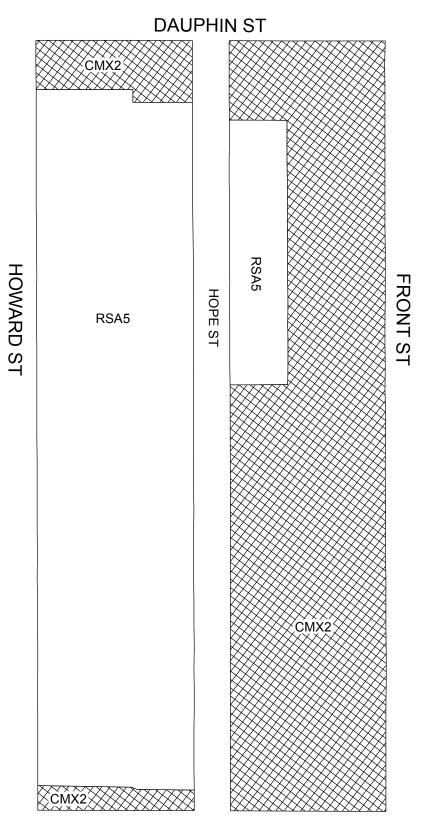


Legend

CMX-2, Neighborhood Commercial Mixed-Use RSA-5, Residential Single-Family Attached



Map A4 Existing Zoning



Legend

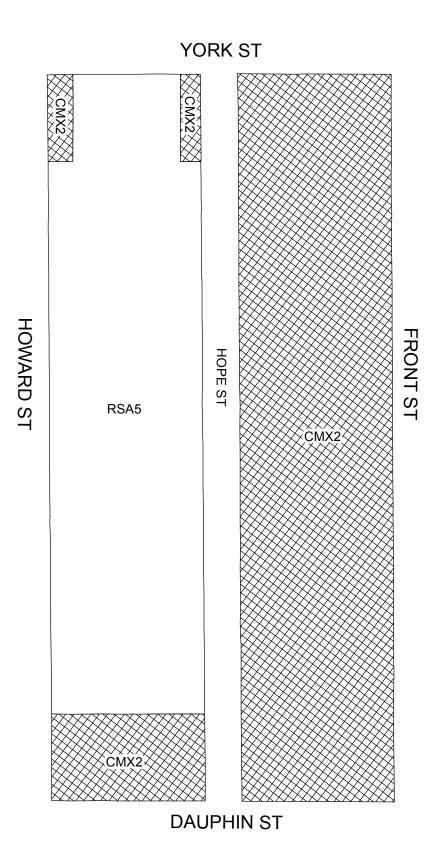
SUSQUEHANNA AVE

CMX-2, Neighborhood Commercial Mixed-Us

RSA-5, Residential Single-Family Attached



Map A5 Existing Zoning



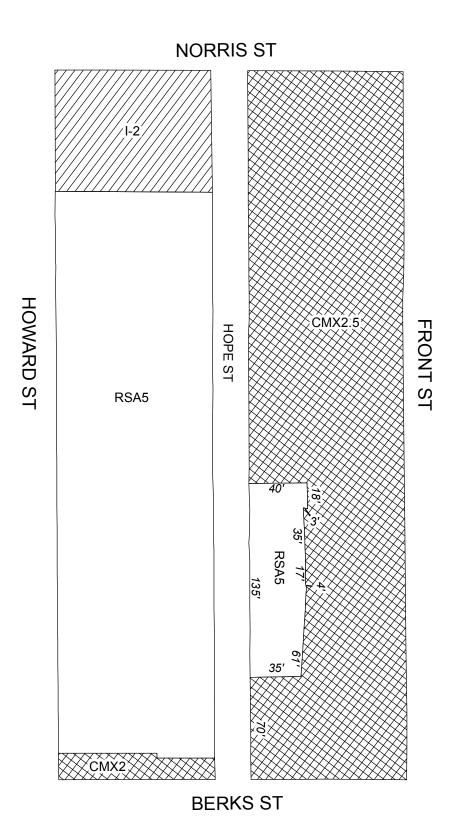
Legend

CMX-2, Neighborhood Commercial Mixed-Use

RSA-5, Residential Single-Family Attached



Map B1 Proposed Zoning

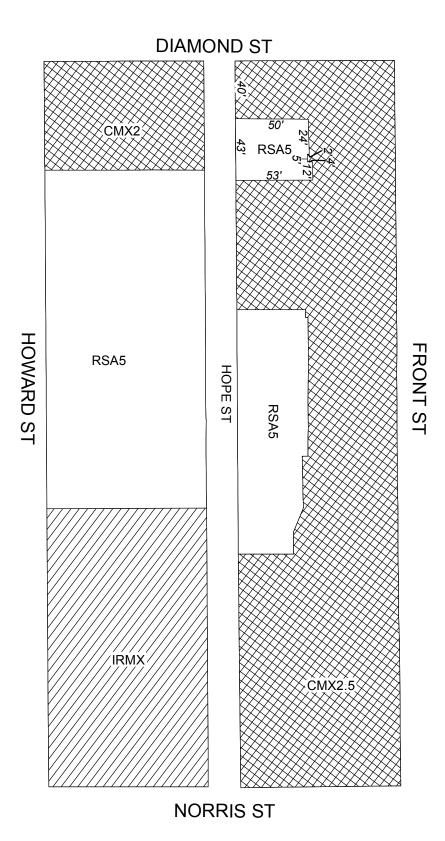


Legend

CMX-2, CMX-2.5, Neighborhood Commercial Mixed-Use RSA-5, Residential Single-Family Attached
I-2, General Industrial



Map B2 Proposed Zoning



Legend

CMX-2, CMX-2.5, Neighborhood Commercial Mixed-Use

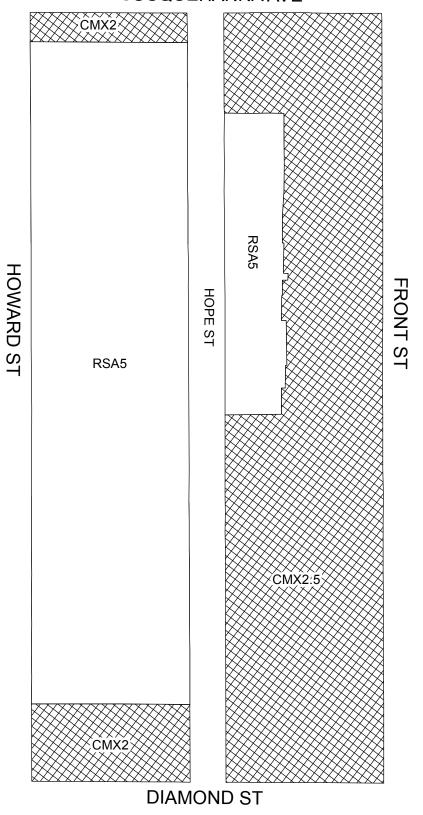
IRMX, Industrial Residential Mixed-Use

RSA-5, Residential Single-Family Attached

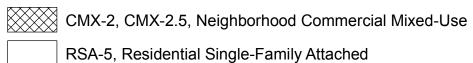


Map B3 Proposed Zoning

SUSQUEHANNA AVE

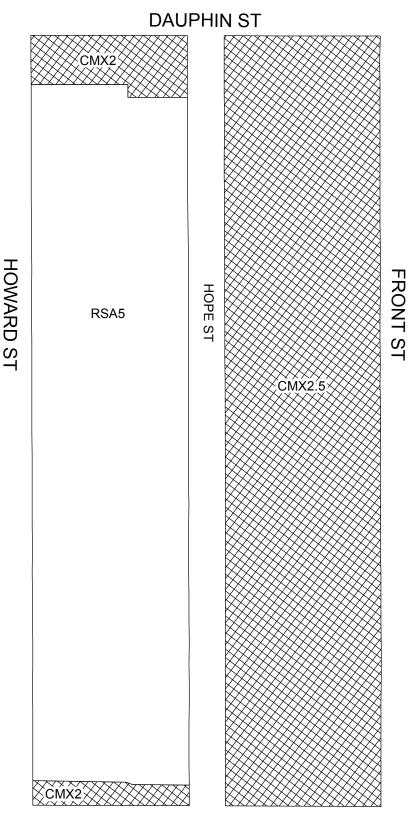


Legend





Map B4 Proposed Zoning



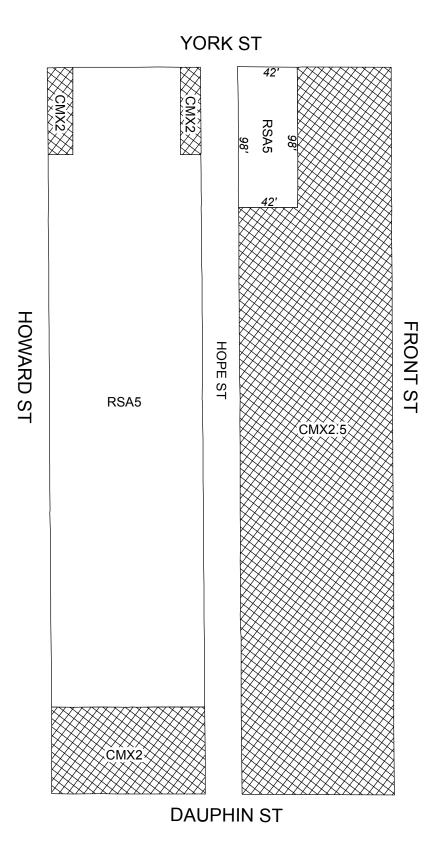
Legend

SUSQUEHANNA AVE

CMX-2; CMX-2.5, Neighborhood Commercial Mixed-Use RSA-5, Residential Single-Family Attached



Map B5 Proposed Zoning



Legend

CMX-2, CMX-2.5, Neighborhood Commercial Mixed-Use



