### City of Philadelphia



(Bill No. 160681)

#### AN ORDINANCE

To amend the Philadelphia Zoning Maps by changing the zoning designations of certain areas of land located within an area bounded by Front Street, York Street, Howard Street, and Berks Street.

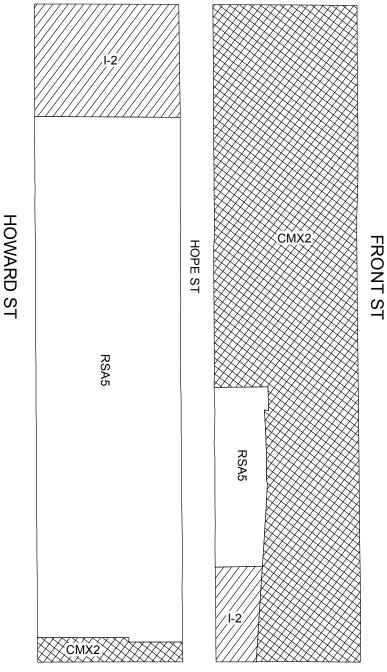
#### THE COUNCIL OF THE CITY OF PHILADELPHIA HEREBY ORDAINS:

SECTION 1. Pursuant to Section 14-106 of The Philadelphia Code, the Philadelphia Zoning Maps are hereby amended by changing the zoning designations of certain areas of land within an area bounded by Front Street, York Street, Howard Street, and Berks Street from the existing zoning designations indicated on Map(s) "A1", "A2", "A3", "A4", and "A5" set forth below to the zoning designations indicated on Map(s) "B1", "B2", "B3", "B4", and "B5" set forth below.

SECTION 2. This Ordinance shall become effective immediately.

# **Map A1 Existing Zoning**

# NORRIS ST



**BERKS ST** 

### Legend

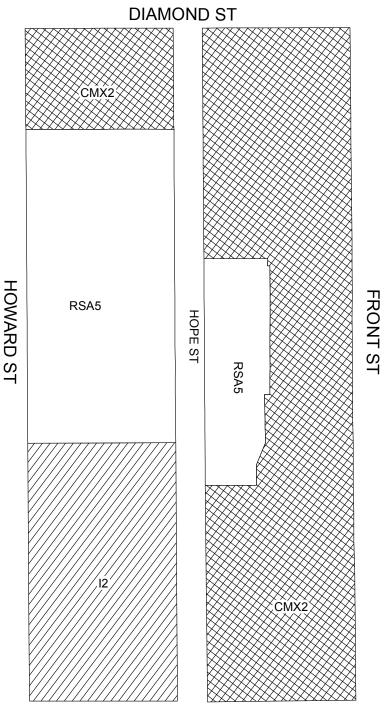
CMX-2, Neighborhood Commercial Mixed-Use

I-2, Medium Industrial

RSA-5, Residential Single Family



### **Map A2 Existing Zoning**



#### **NORRIS ST**

### Legend

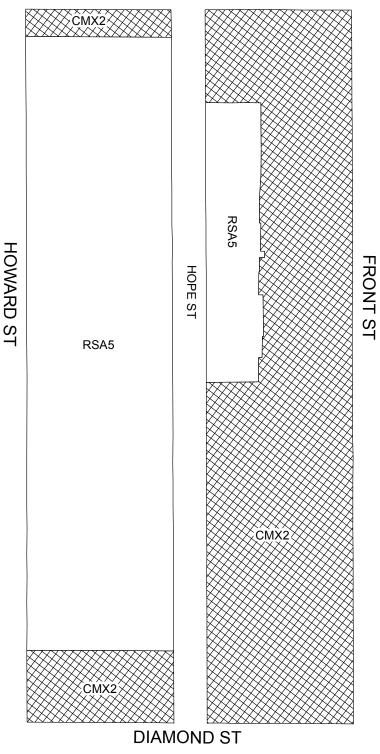
CMX-2, Neighborhood Commercial Mixed-Use

I-2, Medium Industrial



### **Map A3 Existing Zoning**

SUSQUEHANNA AVE

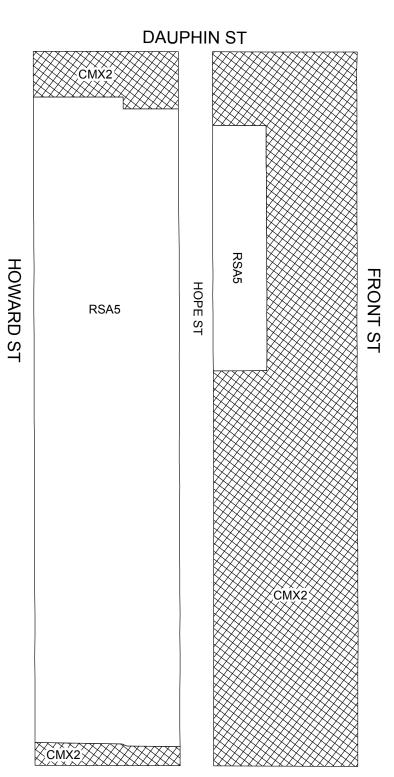


#### Legend

CMX-2, Neighborhood Commercial Mixed-Use



### **Map A4 Existing Zoning**



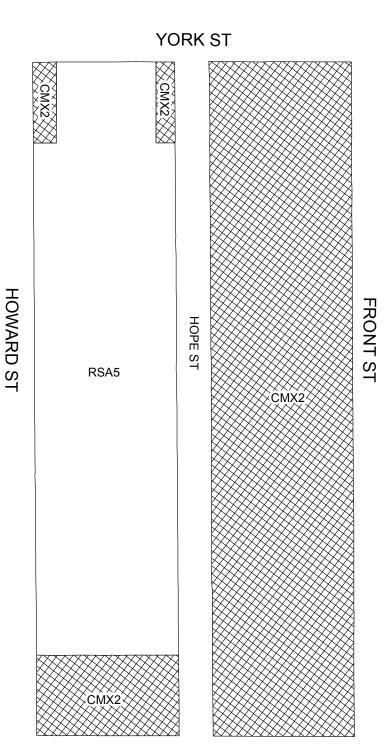
#### Legend

SUSQUEHANNA AVE

CMX-2, Neighborhood Commercial Mixed-Us



### **Map A5 Existing Zoning**



Legend

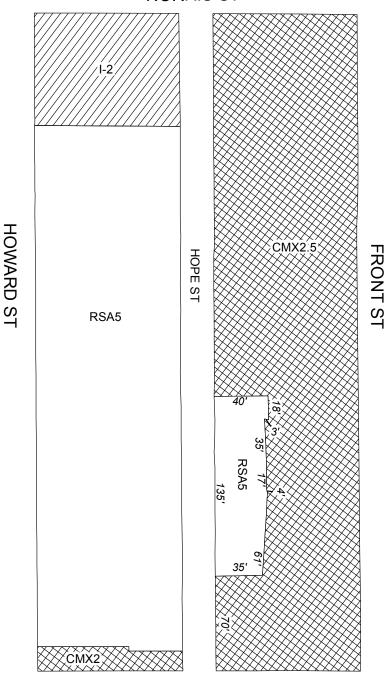
**DAUPHIN ST** 

CMX-2, Neighborhood Commercial Mixed-Use



## **Map B1 Proposed Zoning**





**BERKS ST** 

#### Legend

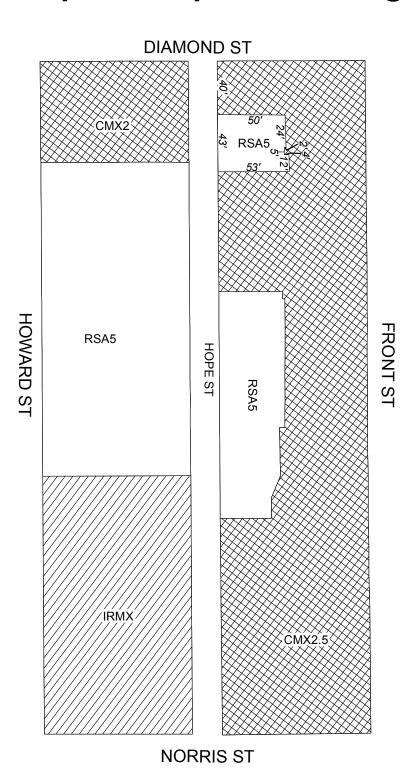
CMX-2, CMX-2.5, Neighborhood Commercial Mixed-Use

RSA-5, Residential Single-Family Attached

I-2, General Industrial



### **Map B2 Proposed Zoning**



#### Legend

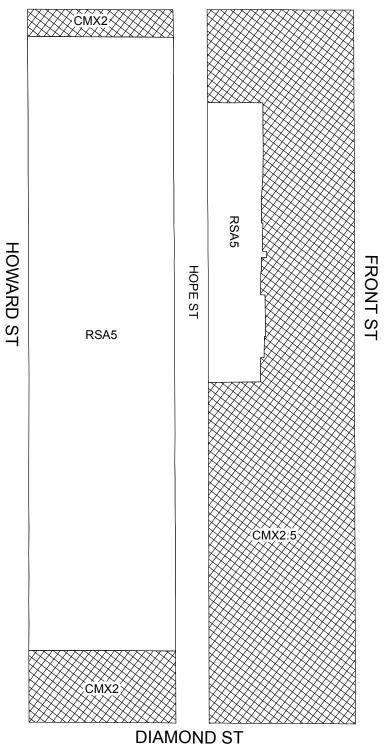
CMX-2, CMX-2.5, Neighborhood Commercial Mixed-Use

IRMX, Industrial Residential Mixed-Use



### **Map B3 Proposed Zoning**

SUSQUEHANNA AVE



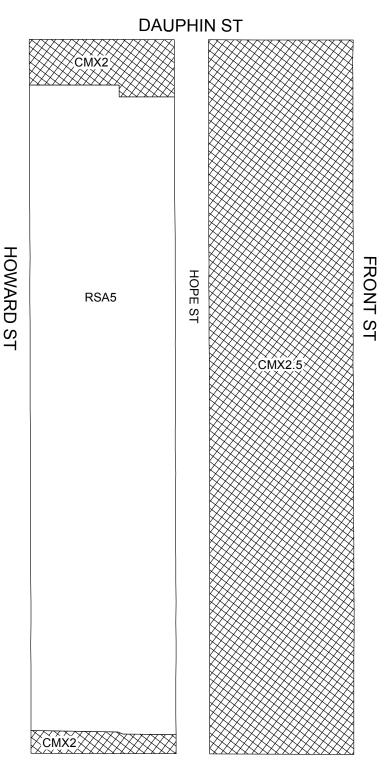
#### Legend

CMX-2, CMX-2.5, Neighborhood Commercial Mixed-Use





### **Map B4 Proposed Zoning**



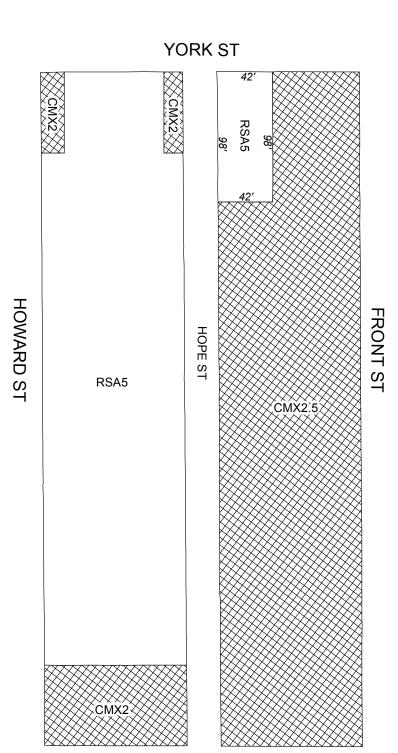
#### Legend

SUSQUEHANNA AVE

CMX-2; CMX-2.5, Neighborhood Commercial Mixed-Use



### **Map B5 Proposed Zoning**



Legend

**DAUPHIN ST** 

CMX-2, CMX-2.5, Neighborhood Commercial Mixed-Use



### City of Philadelphia

BILL NO. 160681 continued

**Certified Copy** 

CERTIFICATION: This is a true and correct copy of the original Bill, Passed by the City Council on September 15, 2016. The Bill was Signed by the Mayor on September 27, 2016.

Michael A. Decker

Michael A. Decker

Chief Clerk of the City Council