

(Bill No. 160776)

AN ORDINANCE

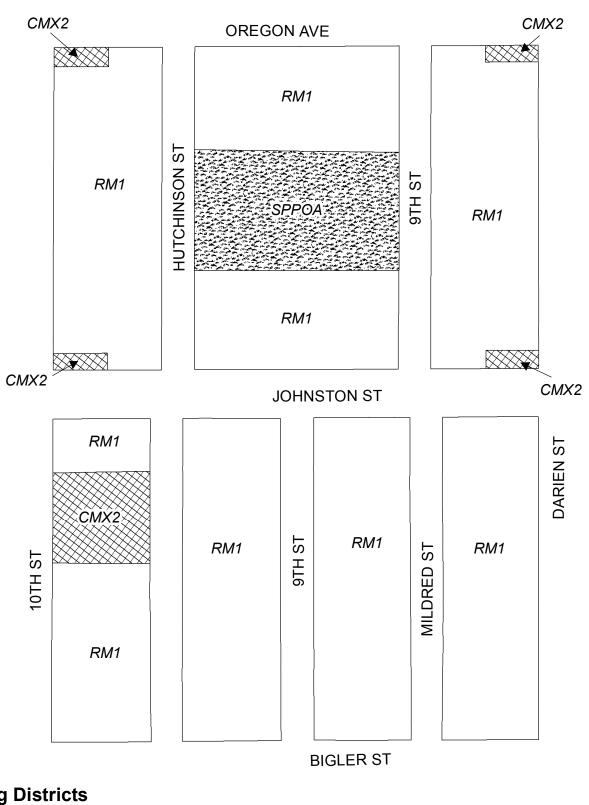
To amend the Philadelphia Zoning Maps by changing the zoning designations of certain areas of land located within an area bounded by Front Street, Oregon Avenue, 10th Street, and the Schuylkill Expressway (I-76).

THE COUNCIL OF THE CITY OF PHILADELPHIA HEREBY ORDAINS:

SECTION 1. Pursuant to Section 14-106 of The Philadelphia Code, the Philadelphia Zoning Maps are hereby amended by changing the zoning designations of certain areas of land within an area bounded by Front Street, Oregon Avenue, 10th Street, and the Schuylkill Expressway (I-76) from the existing zoning designations indicated on Maps "A1", "A2", "A3", "A4", and "A5" set forth below to the zoning designations indicated on Maps "B1", "B2", "B3", "B4", and "B5" set forth below.

SECTION 2. This Ordinance shall become effective immediately.

Map A1 Existing Zoning



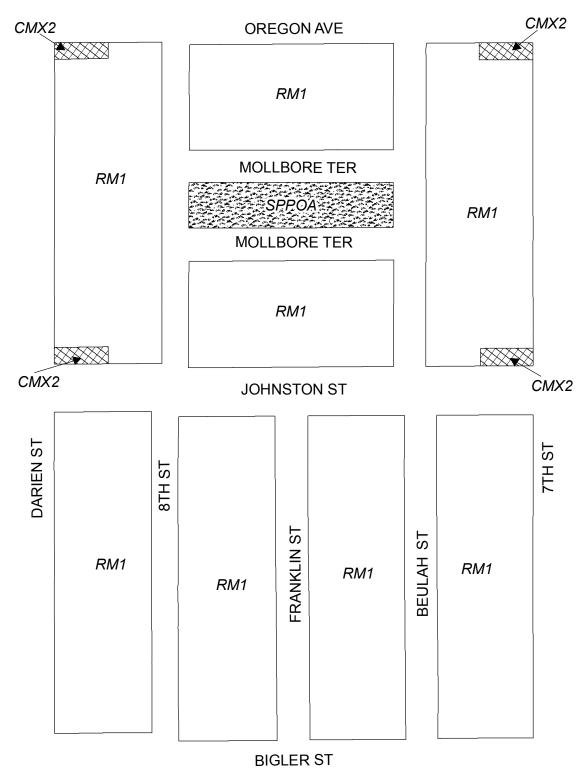
Zoning Districts

 \bowtie

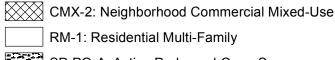
💥 CMX-2: Neighborhood Commercial Mixed-Use

RM-1: Residential Multi-Family

Map A2 Existing Zoning



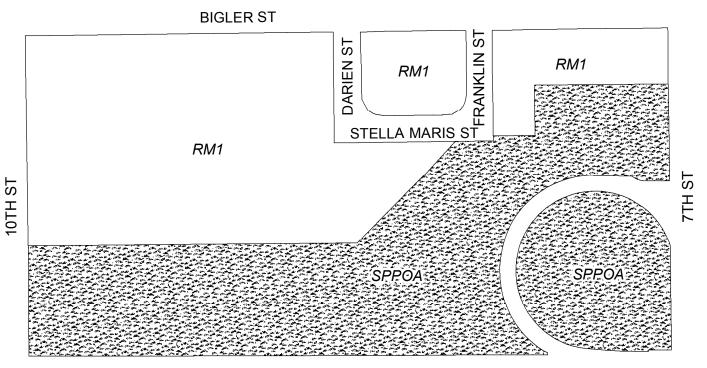
Zoning Districts



RM-1: Residential Multi-Family

Certified Copy

Map A3 Existing Zoning



SCHUYLKILL EXPY

Zoning Districts

RM-1: Residential Multi-Family

Map A4 Existing Zoning **OREGON AVE** CMX2 CMX2 \boxtimes SHERIDAN ST **RANDOLPH ST** RM1 FAIRHILL ST RM1 RM1 RM1 ST MARSHALL CMX2 CMX2 **7TH ST** JOHNSTONST CMX2 CMX2 RM1 RM1 RM1 RM1

BIGLER ST

Zoning Districts

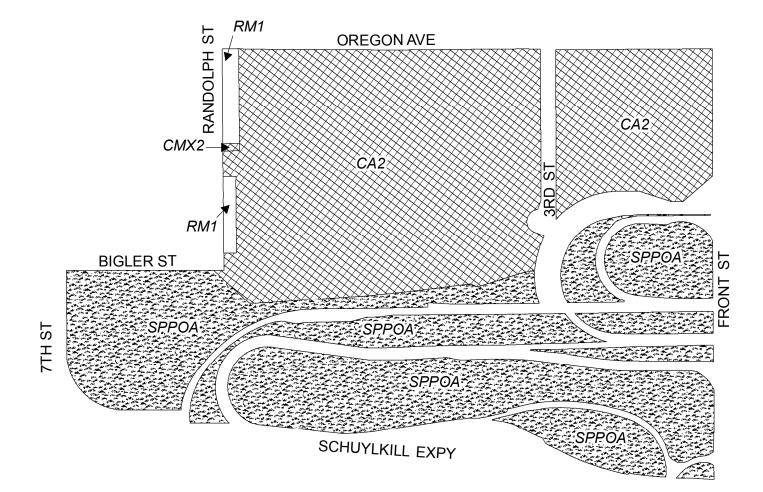
CMX-2: Neighborhood Commercial Mixed-Use

RM-1: Residential Multi-Family

City of Philadelphia

Ν

Map A5 Existing Zoning

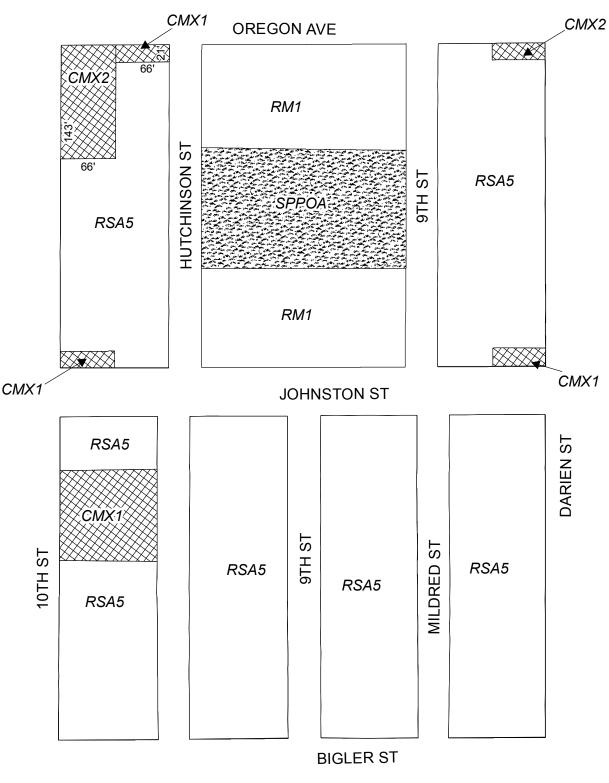


Zoning Districts

CA-2: Auto-Oriented Commercial, CMX-2: Neighborhood Commercial Mixed-Use

RM-1: Residential Multi-Family

Map B1 Proposed Zoning

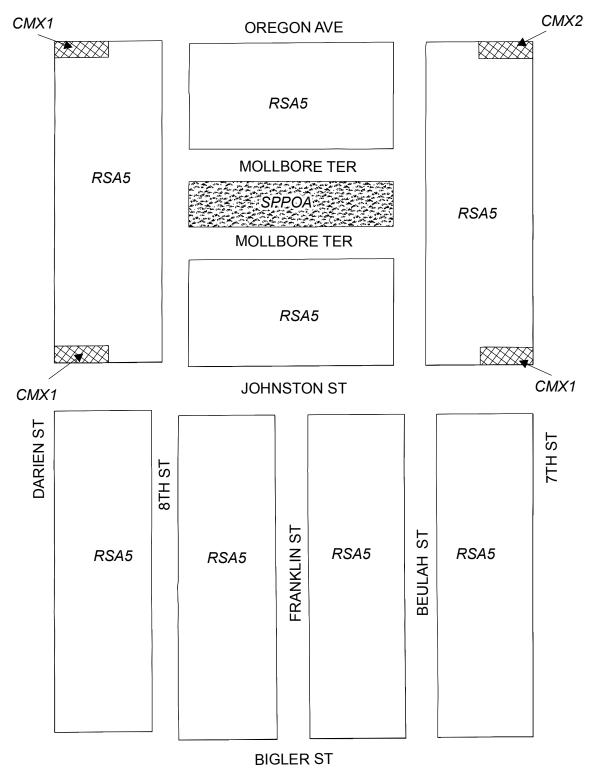


Zoning Districts

CMX-1/CMX-2: Neighborhood Commercial Mixed-Use

RM-1: Residential Multi-Family, RSA-5: Residential Single-Family Attached

Map B2 Proposed Zoning

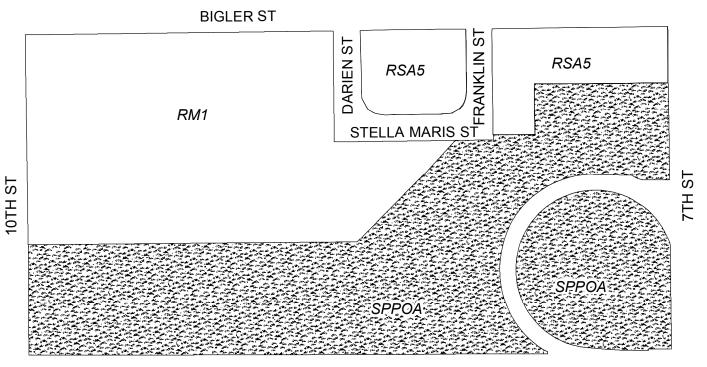


Zoning Districts

CMX-1/CMX-2: Neighborhood Commercial Mixed-Use

RSA-5: Residential Single-Family Attached

Map B3 Proposed Zoning

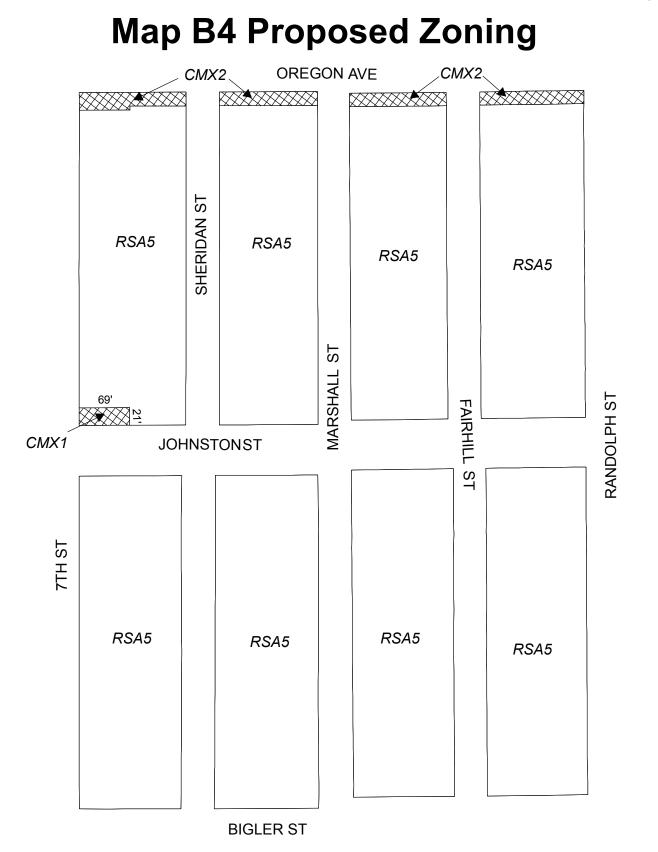


SCHUYLKILL EXPY

Zoning Districts

RM-1: Residential Multi-Family, RSA-5: Residential Single-Family Attached

Certified Copy



Zoning Districts

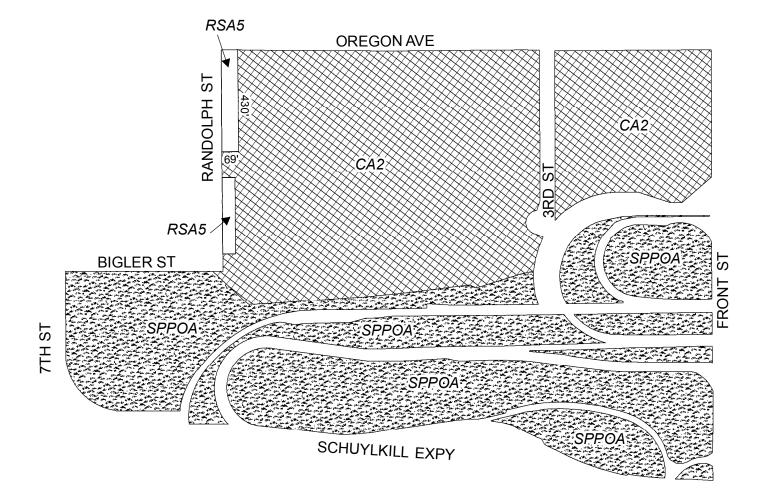
CMX-1/CMX-2: Neighborhood Commercial Mixed-Use

RSA-5: Residential Single-Family Attached

BILL NO. 160776 continued

Ν

Map B5 Proposed Zoning



Zoning Districts

CA-2: Auto-Oriented Commercial

RSA-5: Residential Single-Family Attached

BILL NO. 160776 continued

Certified Copy

CERTIFICATION: This is a true and correct copy of the original Bill, Passed by the City Council on December 1, 2016. The Bill was Signed by the Mayor on December 20, 2016.

Michael & Decker

Michael A. Decker Chief Clerk of the City Council