City of Philadelphia



(Bill No. 161112)

AN ORDINANCE

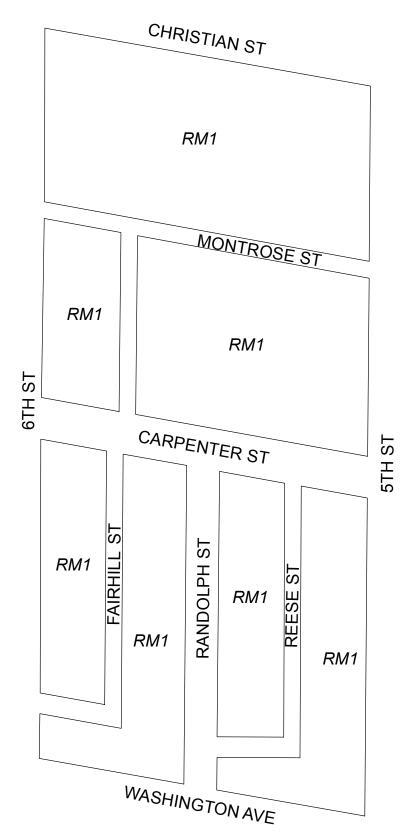
To amend the Philadelphia Zoning Maps by changing the zoning designations of certain areas of land located within an area bounded by 6th Street, South Street, the Delaware Expressway, and Washington Avenue.

THE COUNCIL OF THE CITY OF PHILADELPHIA HEREBY ORDAINS:

SECTION 1. Pursuant to Section 14-106 of The Philadelphia Code, the Philadelphia Zoning Maps are hereby amended by changing the zoning designations of certain areas of land within an area bounded by 6th Street, South Street, the Delaware Expressway, and Washington Avenue from the existing zoning designations indicated on Maps "A1," "A2," "A3," "A4," "A5," "A6," "A7," "A8," "A9," "A10," "A11," "A12," "A13," "A14," "A15," and "A16" set forth below to the zoning designations indicated on Maps "B1," "B2," "B3," "B4," "B5," "B6," "B7," "B8," "B9," "B10," "B11," "B12," "B13," "B14," "B15," and "B16" set forth below.

SECTION 2. This Ordinance shall become effective immediately.

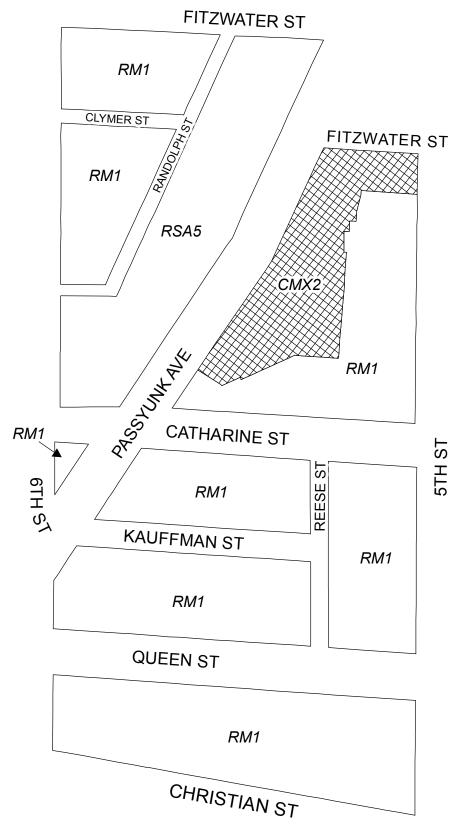
Map A1 Existing Zoning



Zoning Districts



Map A2 Existing Zoning

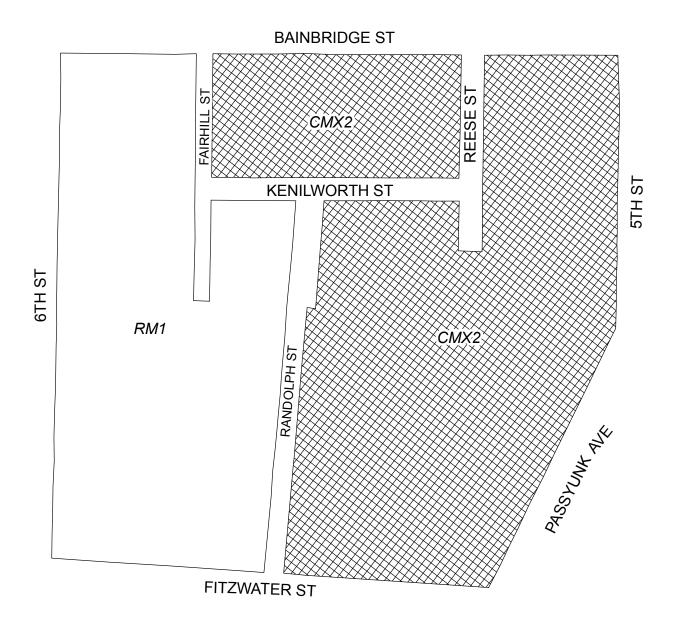


Zoning Districts

CMX-2: Neighborhood Commercial Mixed-Use



Map A3 Existing Zoning

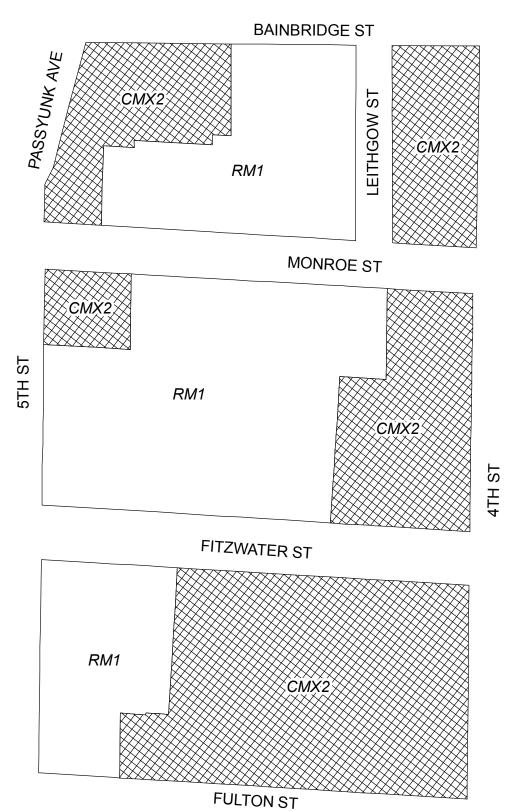


Zoning Districts

CMX-2: Neighborhood Commercial Mixed-Use



Map A4 Existing Zoning

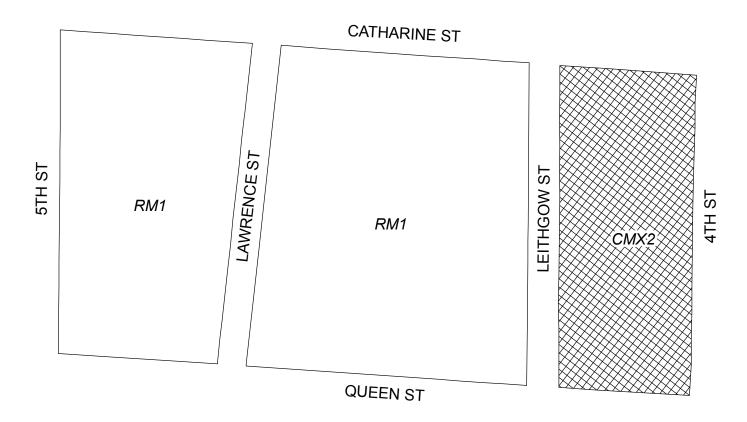


Zoning Districts

CMX-2: Neighborhood Commercial Mixed-Use



Map A5 Existing Zoning



Zoning Districts

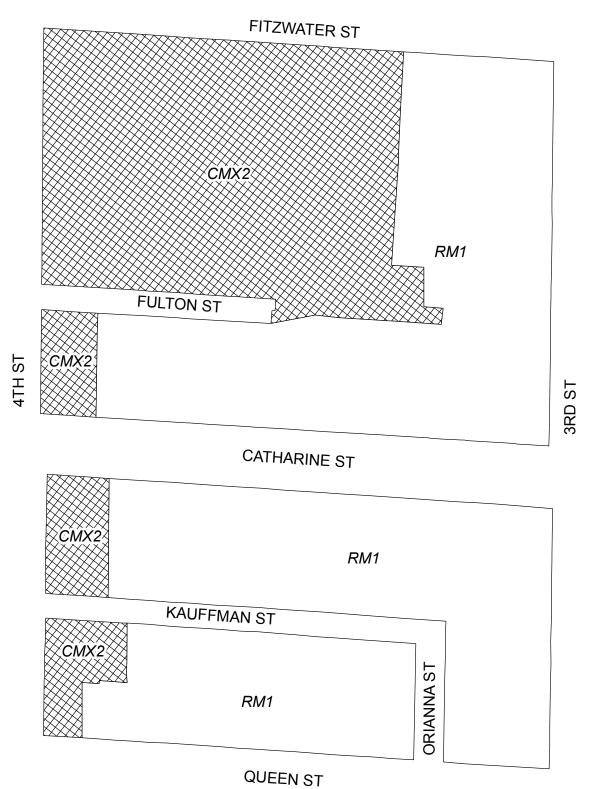
CMX-2: Neighborhood Commercial Mixed-Use

RM-1: Residential Multi-Family



City of Philadelphia

Map A6 Existing Zoning



Zoning Districts

CMX-2: Neighborhood Commercial Mixed-Use



Map A7 Existing Zoning

BAINBRIDGE ST RM1 LS QBE MONROE ST

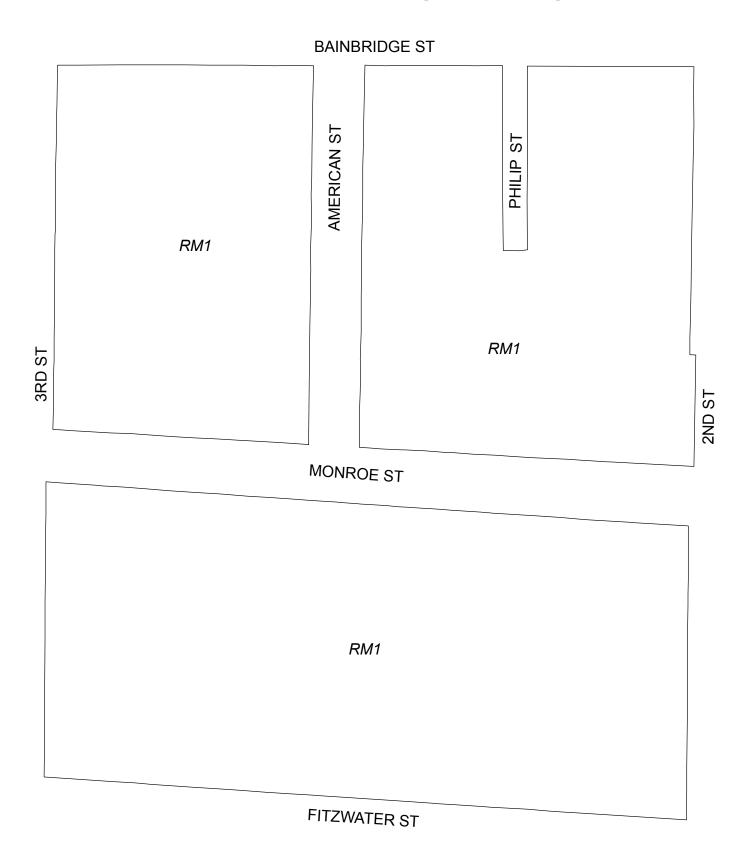
Zoning Districts

CMX-2: Neighborhood Commercial Mixed-Use

RM-1: Residential Multi-Family

 $\sum_{\mathbf{Z}}$

Map A8 Existing Zoning

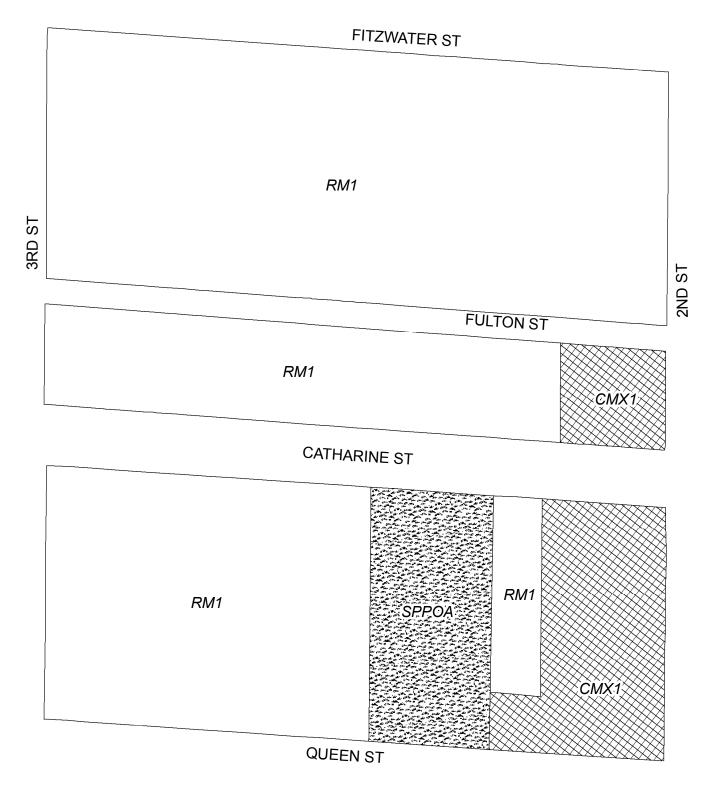


Zoning Districts





Map A9 Existing Zoning



Zoning Districts

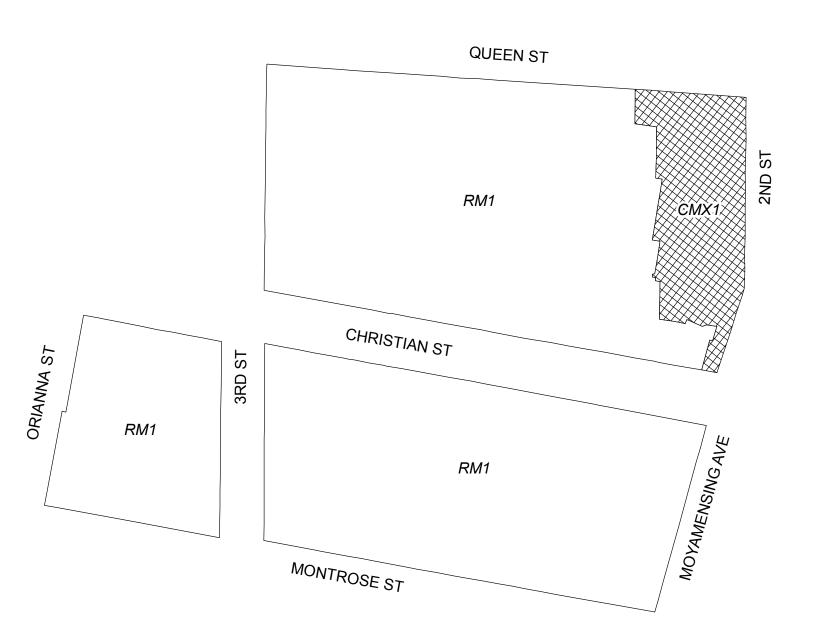
CMX-1: Neighborhood Commercial Mixed-Use

RM-1: Residential Multi-Family

SP-PO-A: Active Parks and Open Space



Map A10 Existing Zoning



Zoning Districts

CMX-1: Neighborhood Commercial Mixed-Use

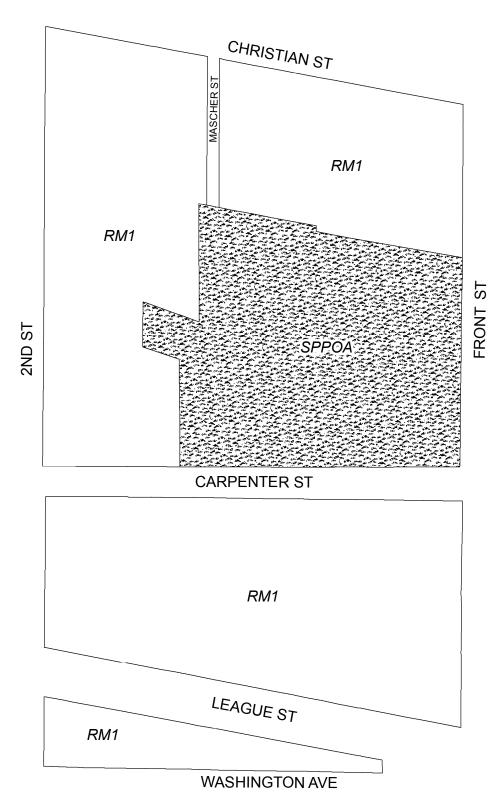


Map A11 Existing Zoning MONTROSE ST RM1 RM1 HALL ST BODINE ST RM1 2ND ST MOYAMENSING AVE RM1 CARPENTER ST RM1 RM1 **WASHINGTON AVE**

Zoning Districts



Map A12 Existing Zoning



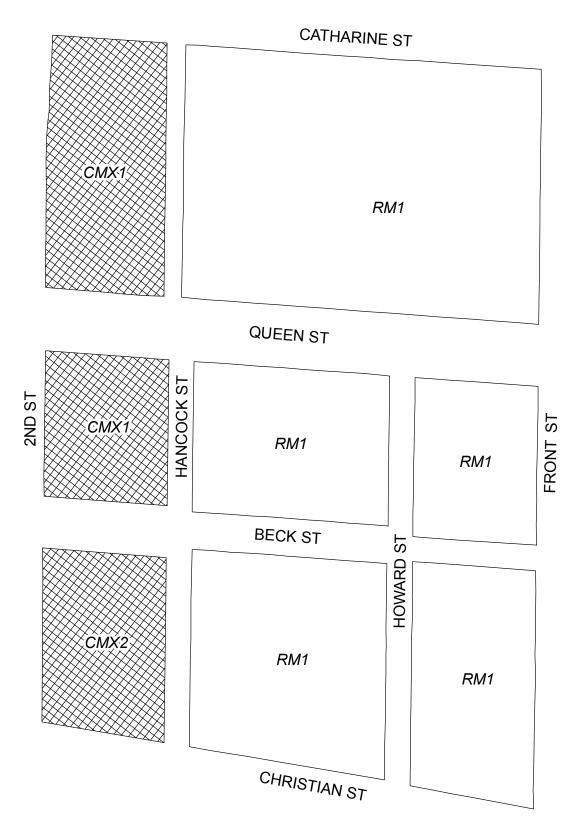
Zoning Districts

RM-1: Residential Multi-Family

SP-PO-A: Active Parks and Open Space



Map A13 Existing Zoning

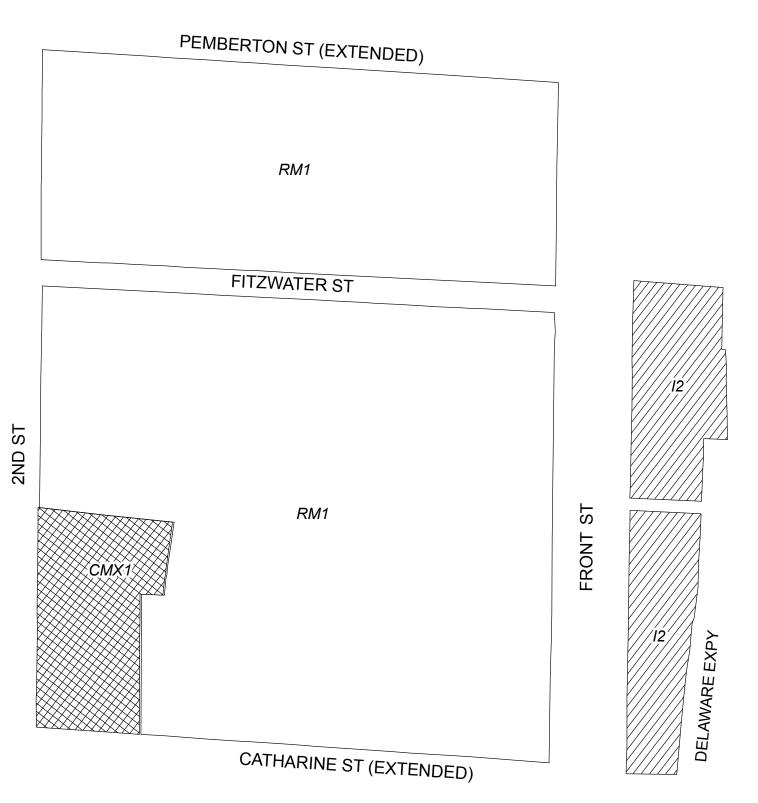


Zoning Districts

CMX-1, CMX-2: Neighborhood Commercial Mixed-Use



Map A14 Existing Zoning



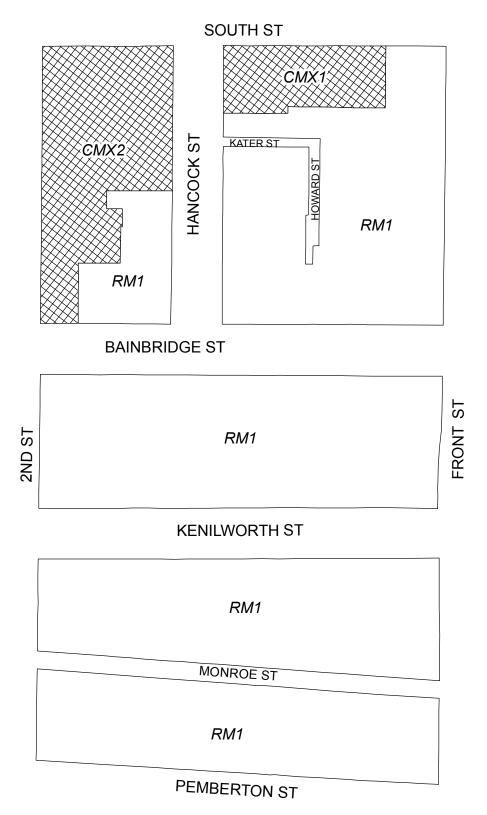
Zoning Districts

CMX-1: Neighborhood Commercial Mixed-Use

//// I-2: Medium Industrial



Map A15 Existing Zoning

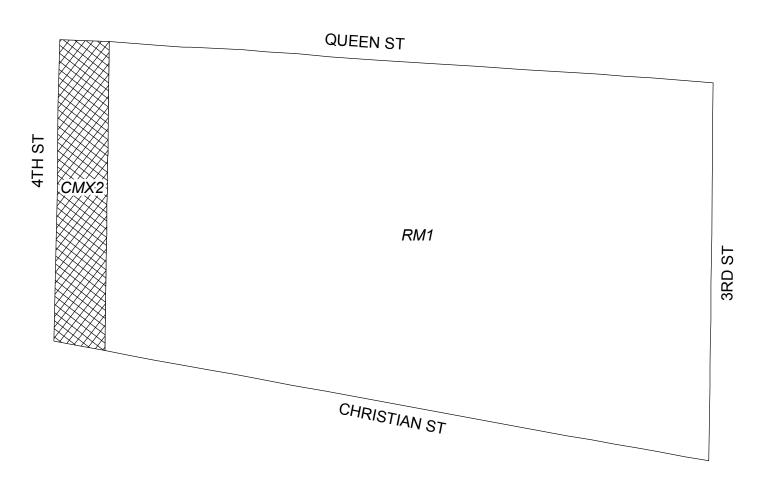


Zoning Districts

CMX-1, CMX-2: Neighborhood Commercial Mixed-Use



Map A16 Existing Zoning

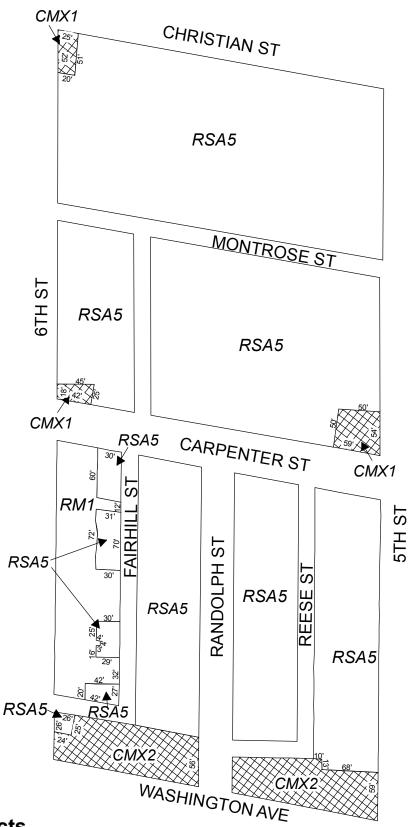


Zoning Districts

CMX-2: Neighborhood Commercial Mixed-Use



Map B1 Proposed Zoning

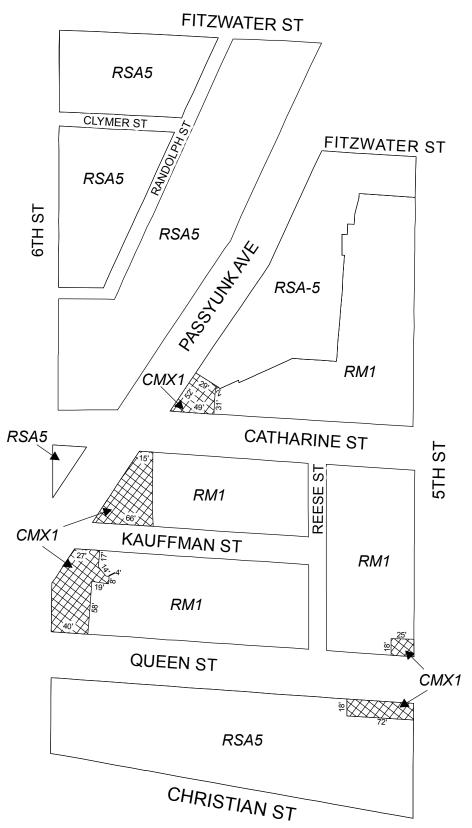


Zoning Districts

CMX-1, CMX-2: Neighborhood Commercial Mixed-Use



Map B2 Proposed Zoning

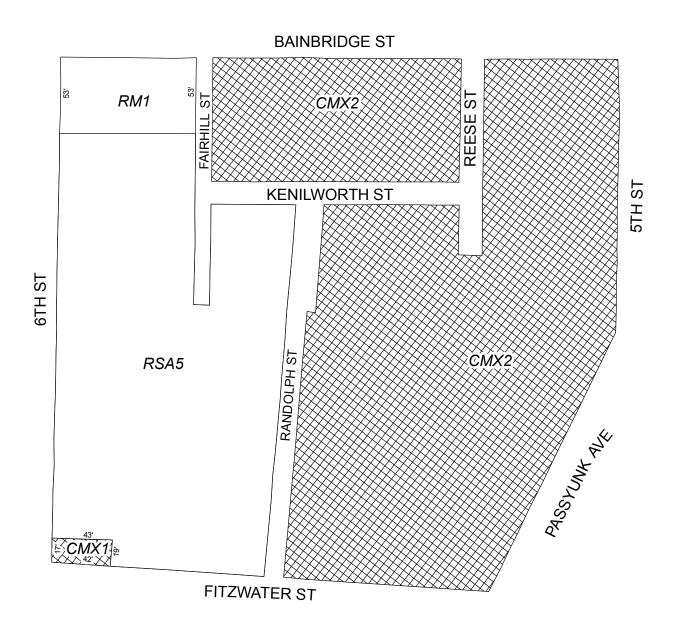


Zoning Districts

CMX-1: Neighborhood Commercial Mixed-Use



Map B3 Proposed Zoning

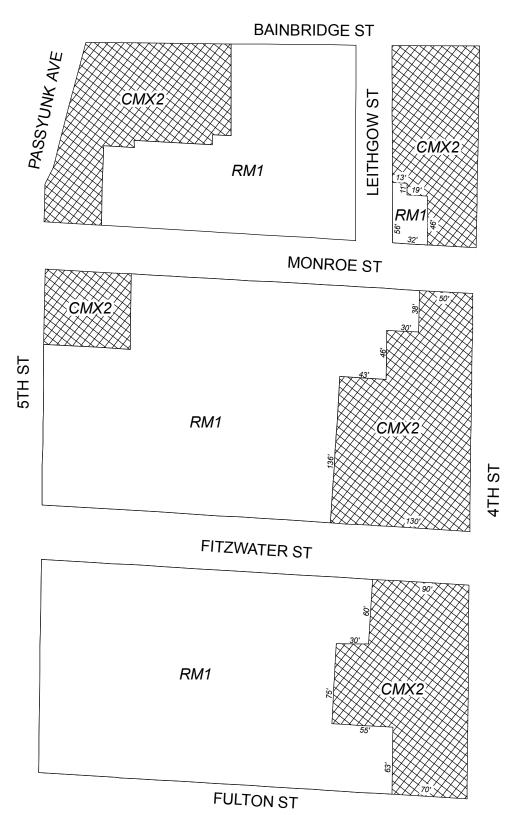


Zoning Districts

CMX-1, CMX-2: Neighborhood Commercial Mixed-Use



Map B4 Proposed Zoning

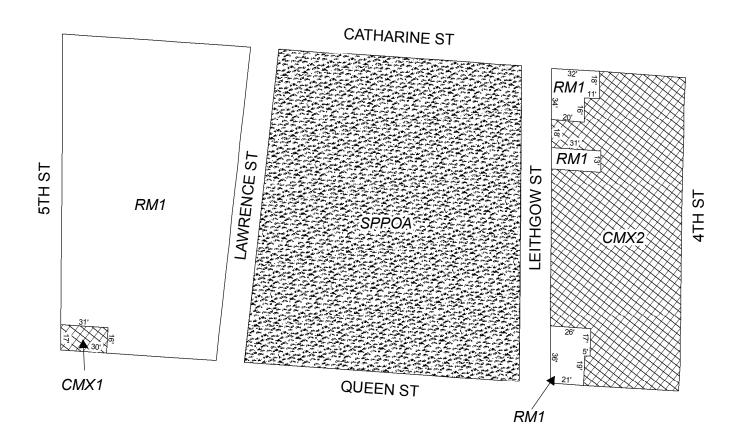


Zoning Districts

CMX-2: Neighborhood Commercial Mixed-Use



Map B5 Proposed Zoning



Zoning Districts

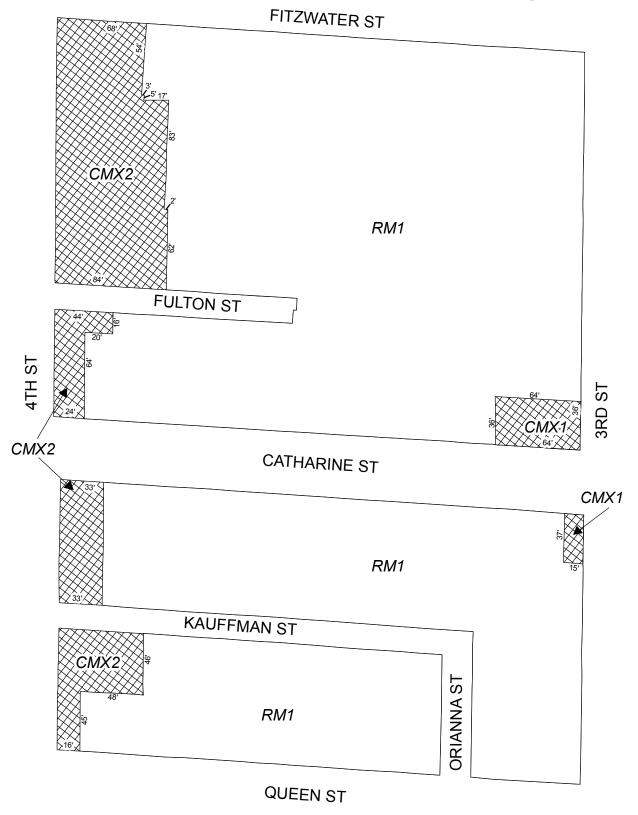
CMX-1, CMX-2: Neighborhood Commercial Mixed-Use

RM-1: Residential Multi-Family

SP-PO-A: Active Parks and Open Space



Map B6 Proposed Zoning



Zoning Districts

CMX-1, CMX-2: Neighborhood Commercial Mixed-Use



Map B7 Proposed Zoning

BAINBRIDGE ST RM1 SGWX2 MONROE ST

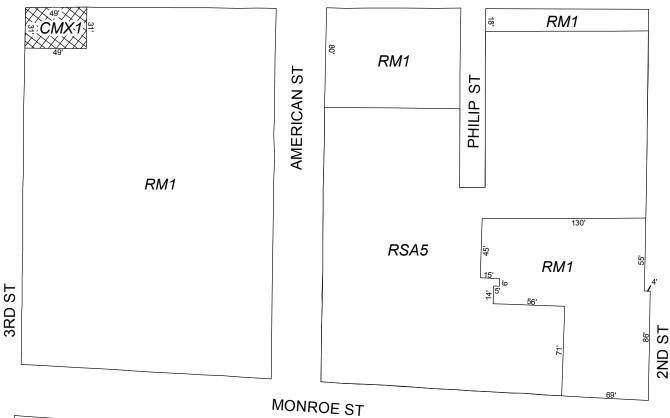
Zoning Districts

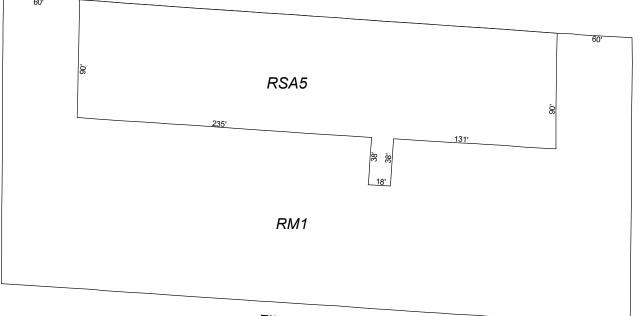
CMX-2: Neighborhood Commercial Mixed-Use



Map B8 Proposed Zoning

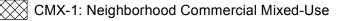
BAINBRIDGE ST





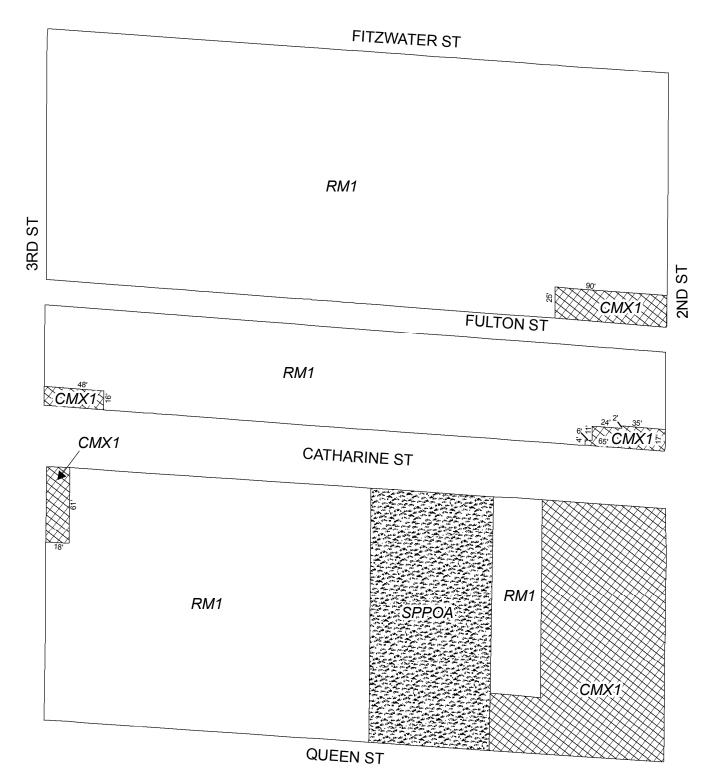
FITZWATER ST

Zoning Districts





Map B9 Proposed Zoning



Zoning Districts

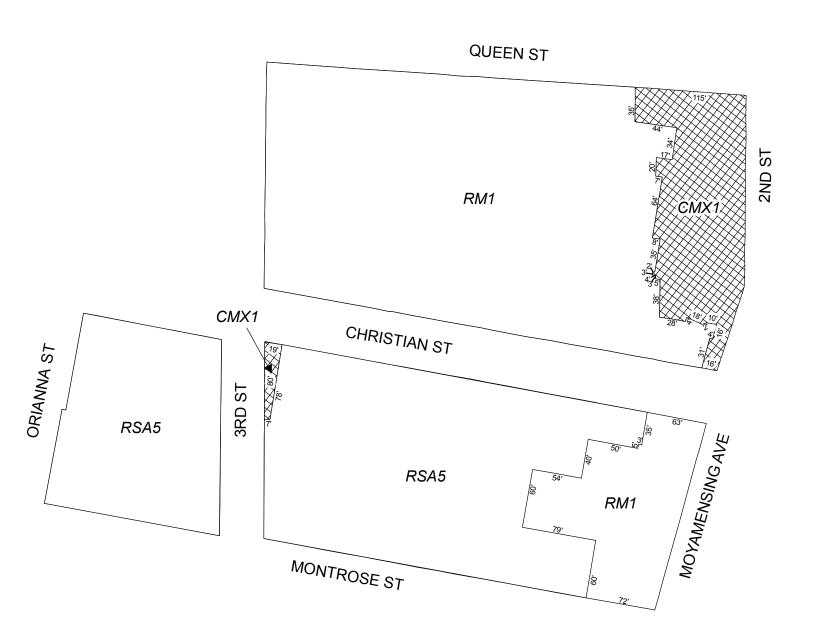
CMX-1: Neighborhood Commercial Mixed-Use

RM-1: Residential Multi-Family

SP-PO-A: Active Parks and Open Space



Map B10 Proposed Zoning



Zoning Districts

CMX-1: Neighborhood Commercial Mixed-Use



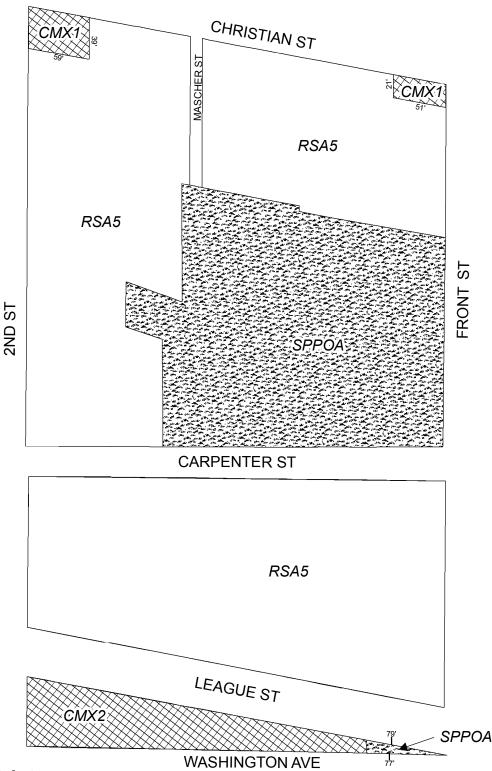
Map B11 Proposed Zoning MONTROSE ST CMX1 RSA5 RSA5 RM1 HALL ST RSA5 BODINE ST 2ND ST CMX1 MOYAMENSING AVE RSA5 CARPENTER ST RSA5 RSA5 3RD ST RM1 ČMX1 RSA5 CMX2 **WASHINGTON AVE**

Zoning Districts

CMX-1, CMX-2: Neighborhood Commercial Mixed-Use



Map B12 Proposed Zoning



Zoning Districts

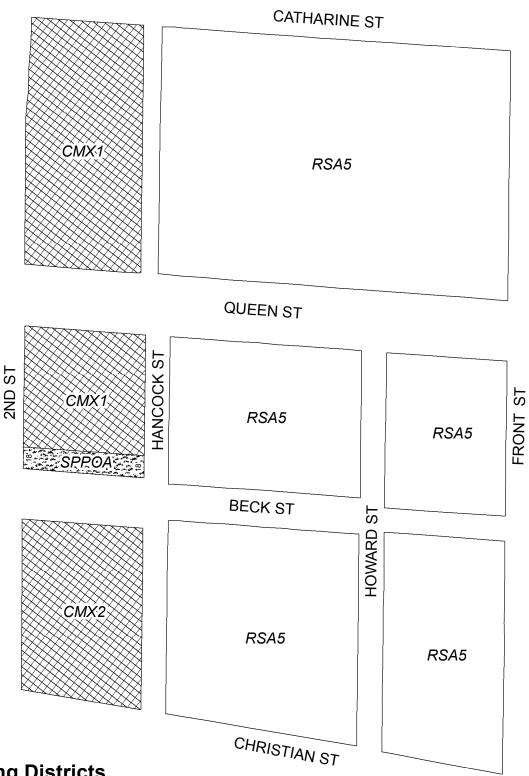
CMX-1, CMX-2: Neighborhood Commercial Mixed-Use

RSA-5, Residential Single-Family Attached

SP-PO-A: Active Parks and Open Space



Map B13 Proposed Zoning



Zoning Districts

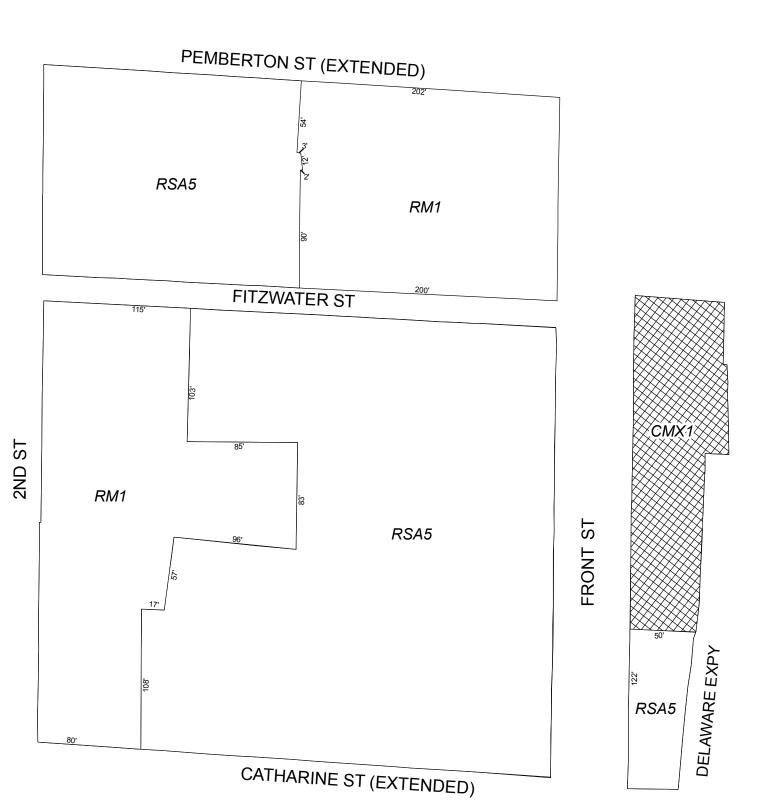
CMX-1, CMX-2: Neighborhood Commercial Mixed-Use

RSA-5, Residential Single-Family Attached

SP-PO-A: Active Parks and Open Space



Map B14 Proposed Zoning

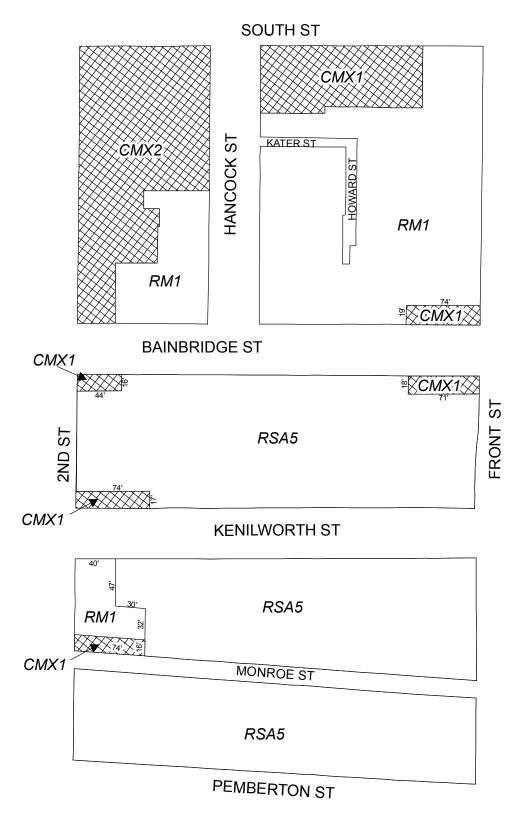


Zoning Districts

CMX-1: Neighborhood Commercial Mixed-Use



Map B15 Proposed Zoning

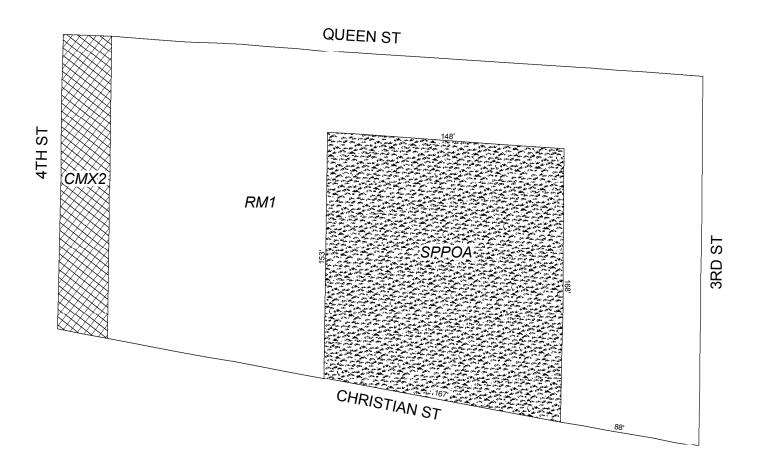


Zoning Districts

CMX-1, CMX-2: Neighborhood Commercial Mixed-Use



Map B16 Proposed Zoning



Zoning Districts

SP-PO-A: Active Parks and Open Space

CMX-2: Neighborhood Commercial Mixed-Use



City of Philadelphia

BILL NO. 161112 continued

Certified Copy

CERTIFICATION: This is a true and correct copy of the original Bill, Passed by the City Council on April 20, 2017. The Bill was Signed by the Mayor on May 1, 2017.

Michael A. Decker

Michael A. Decker

Chief Clerk of the City Council