

#### (Bill No. 170398)

#### AN ORDINANCE

To amend the Philadelphia Zoning Maps by changing the zoning designations of certain areas of land located within an area bounded by 40th Street, Girard Avenue, 34th Street, Mantua Avenue, 31st Street, Spring Garden Street, and Lancaster Avenue.

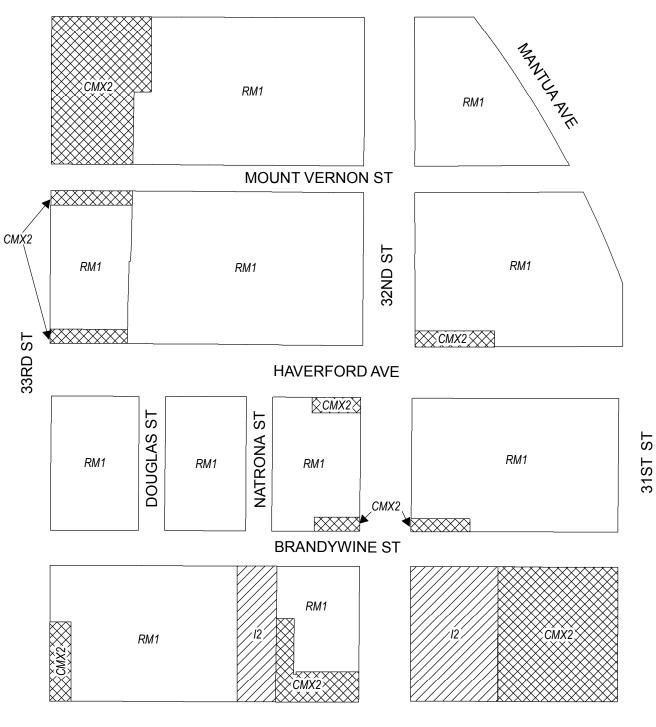
#### THE COUNCIL OF THE CITY OF PHILADELPHIA HEREBY ORDAINS:

SECTION 1. Pursuant to Section 14-106 of The Philadelphia Code, the Philadelphia Zoning Maps are hereby amended by changing the zoning designations of certain areas of land within an area bounded by 40th Street, Girard Avenue, 34th Street, Mantua Avenue, 31st Street, Spring Garden Street, and Lancaster Avenue from the existing zoning designations indicated on Maps "A1," "A2," "A3," "A4," "A5," "A6," "A7," "A8," "A9," and "A10" set forth below to the zoning designations indicated on Maps "B1," "B2," "B3," "B4," "B5," "B6," "B7," "B8," "B9," and "B10" set forth below.

SECTION 2. This Ordinance shall become effective immediately.

# **Map A1 Existing Zoning**





SPRING GARDEN ST

### **Zoning Districts**

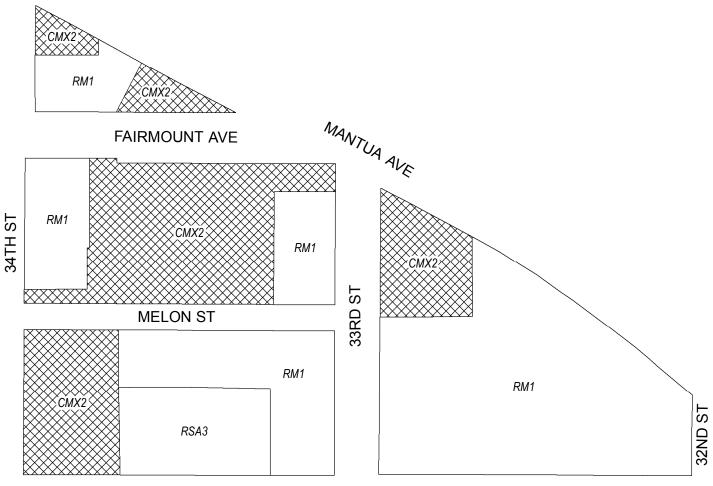
RM-1 Residential Multi-Family

CMX-2 Commercial Mixed-Use

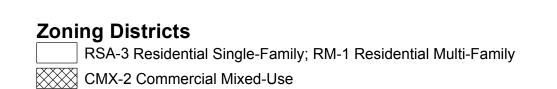
I-2 Medium Industrial

Certified Copy

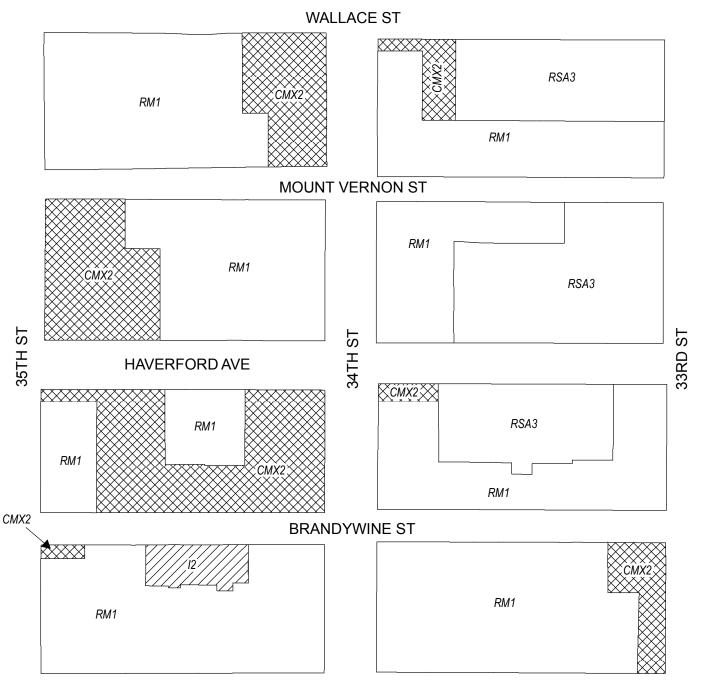
# Map A2 Existing Zoning



WALLACE ST



# Map A3 Existing Zoning



SPRING GARDEN ST

### **Zoning Districts**

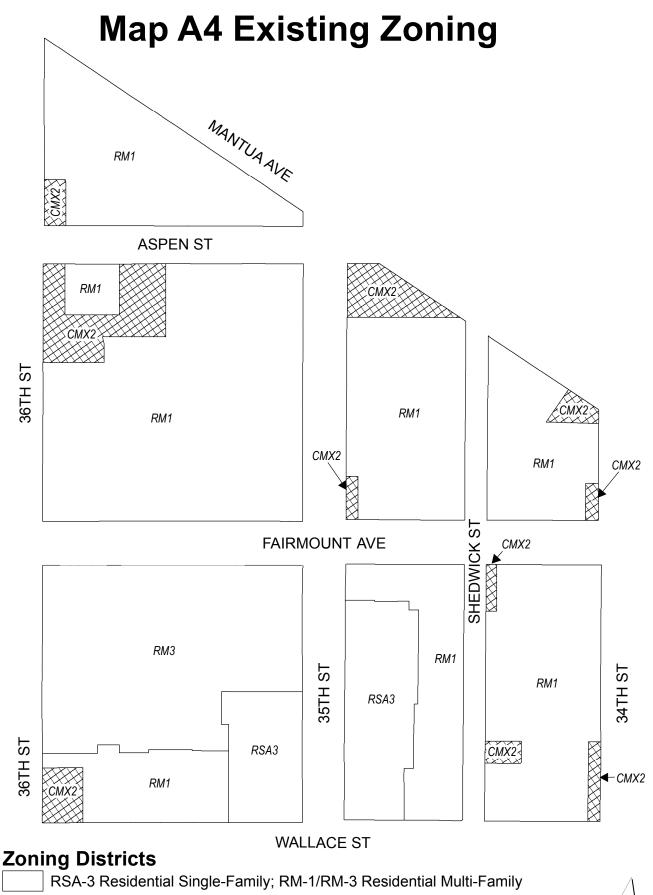
RSA-3 Residential Single-Family; RM-1 Residential Multi-Family

CMX-2 Commercial Mixed-Use

I-2 Medium Industrial

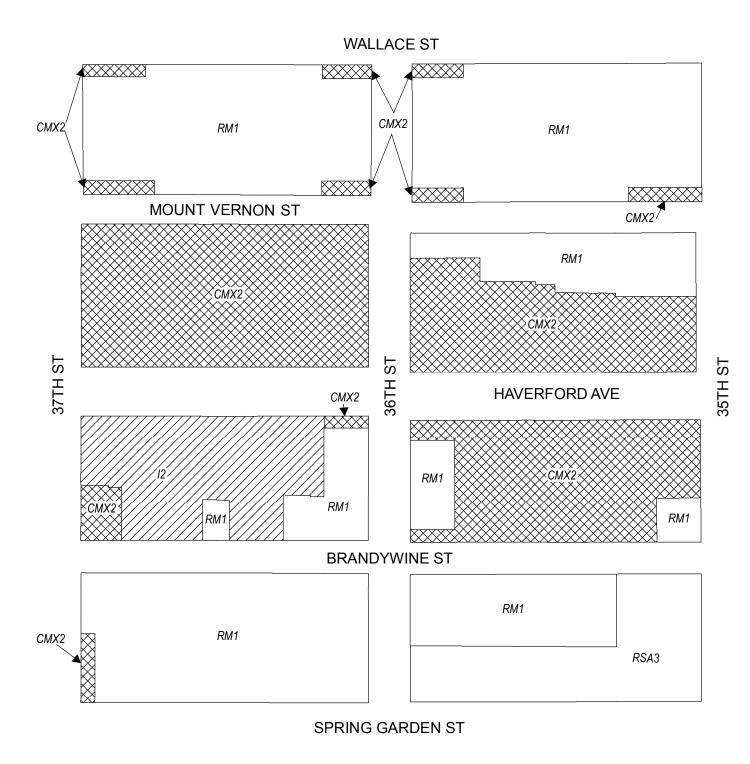
 $\int_{\mathbf{N}}$ 

**Certified Copy** 



CMX-2 Commercial Mixed-Use

# Map A5 Existing Zoning



### **Zoning Districts**

RSA-3 Residential Single-Family; RM-1 Residential Multi-Family

CMX-2 Commercial Mixed-Use

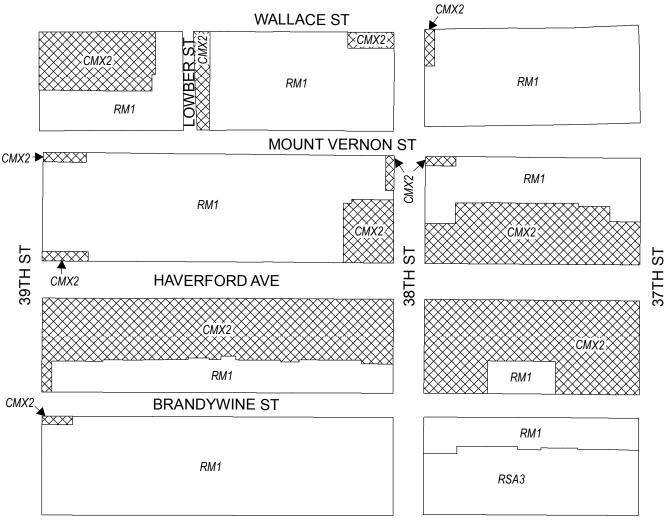
I-2 Medium Industrial

#### Map A6 Existing Zoning MANTUAAVE CMX2 RM1 CMX2 **BROWN ST** CMX2 -RSA3 CMX2 Ś മ CMX: DEKAL RM1 RM1 RM1 <u>Č</u>MX2 CMX2-RM1 **38TH ST** ČMX2 ASPEN ST ČŴŽ2 S **36TH ST** 37TH RSA3 RM1 CMX2 RM1 OLIVE ST RM1 RSA3 CMX2 FAIRMOUNT AVE CMX2 CMX2 CMX RM1 RM1 MELON ST CMX2 CMX2 $\langle XX \rangle$ ST RM1 36TH ( RM1 CMX2 WALLACE ST CMX2

### **Zoning Districts**

RSA-3 Residential Single-Family; RM-1 Residential Multi-Family CMX-2 Commercial Mixed-Use

# Map A7 Existing Zoning



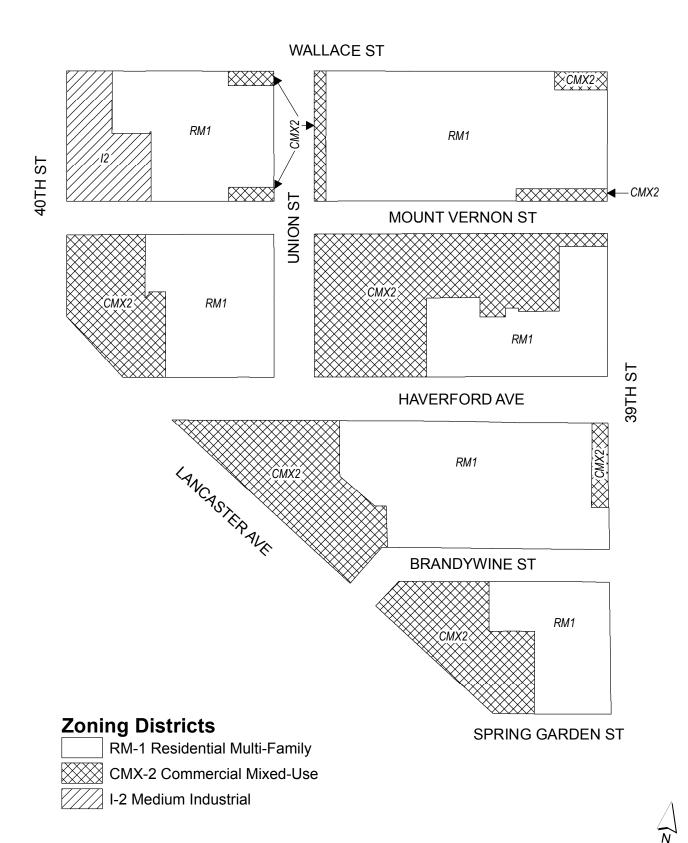
SPRING GARDEN ST

### Zoning Districts

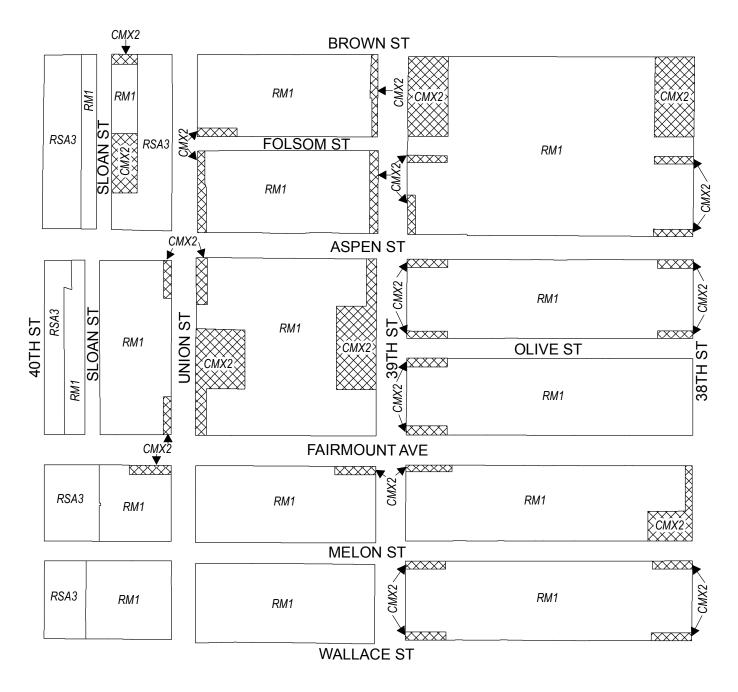
RSA-3 Residential Single-Family; RM-1 Residential Multi-Family

CMX-2 Commercial Mixed-Use

# Map A8 Existing Zoning



# **Map A9 Existing Zoning**



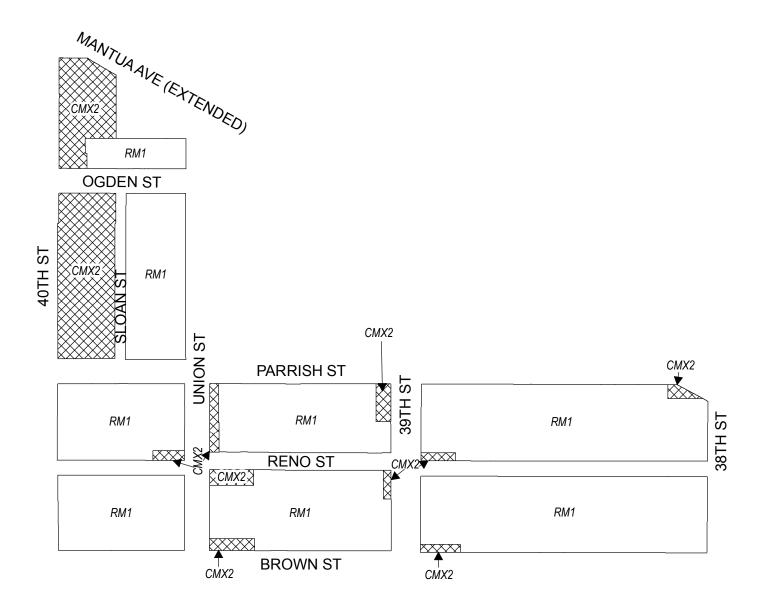
### **Zoning Districts**

RSA-3 Residential Single-Family; RM-1 Residential Multi-Family

CMX-2 Commercial Mixed-Use

**Certified Copy** 

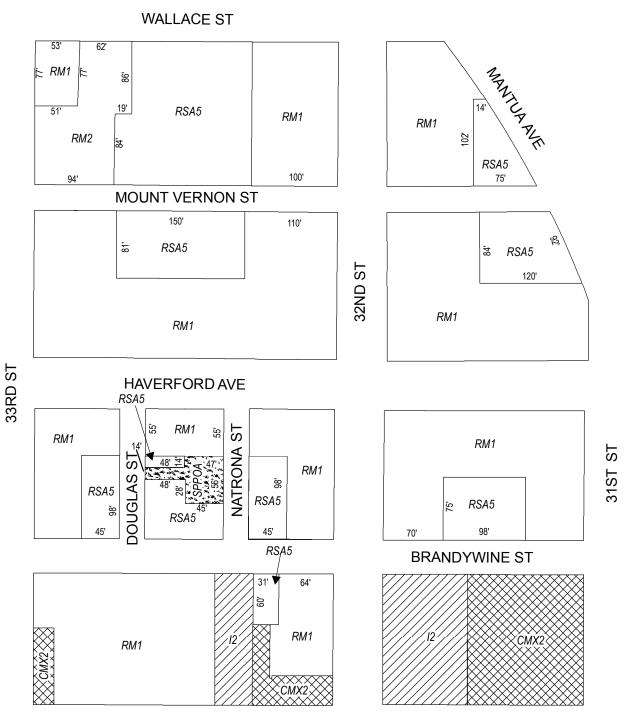
# Map A10 Existing Zoning



### **Zoning Districts**

RM-1 Residential Multi-Family

## Map B1 Proposed Zoning



#### SPRING GARDEN ST

### **Zoning Districts**

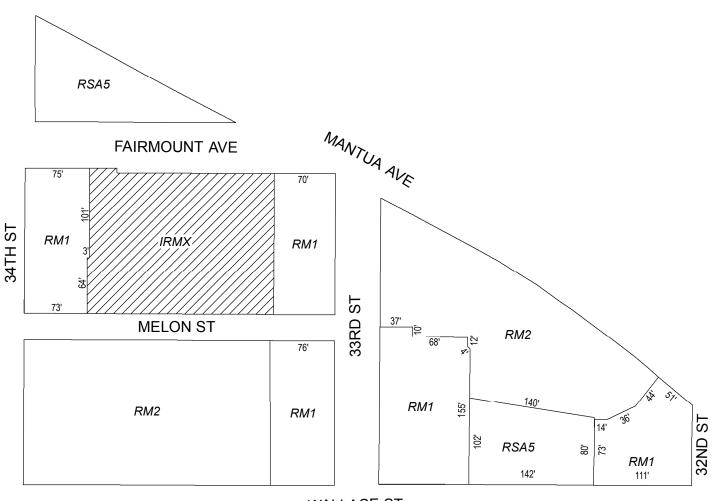
RSA-5 Residential Single-Family; RM-1/RM-2 Residential Multi-Family

CMX-2 Commercial Mixed-Use

SP-PO-A Parks and Open Space

I-2 MediumIndustrial

# Map B2 Proposed Zoning



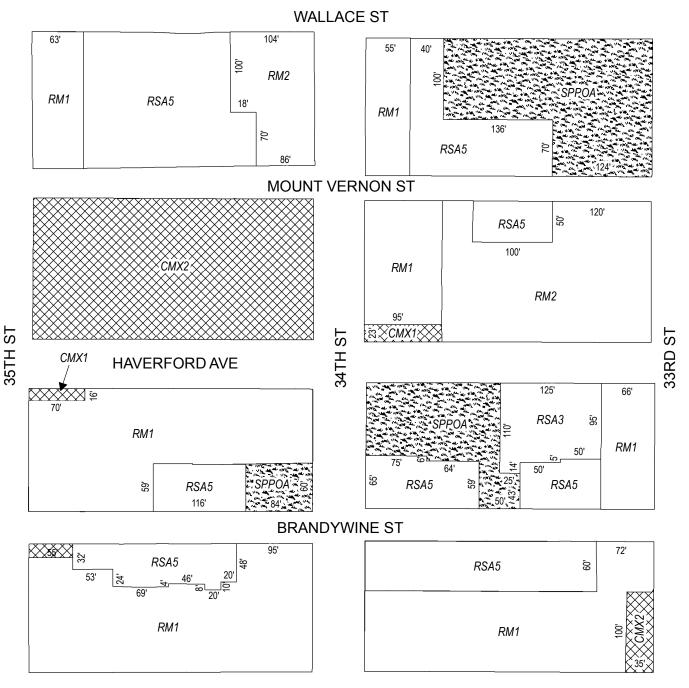
WALLACE ST

### **Zoning Districts**

RSA-5 Residential Single-Family; RM-1/RM-2 Residential Multi-Family

// IRMX Industrial Residential Mixed-Use

## Map B3 Proposed Zoning

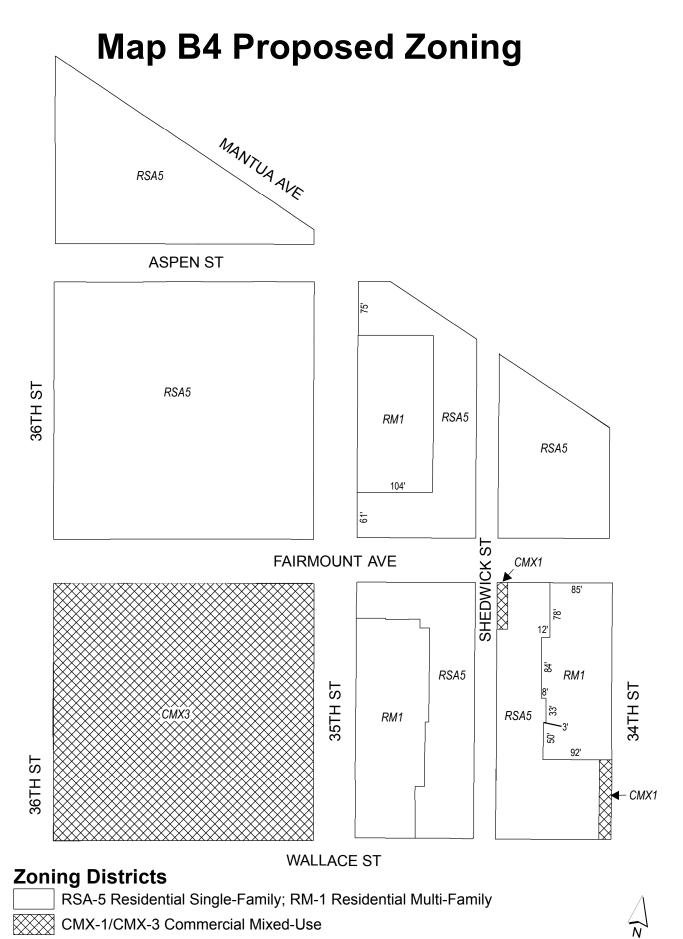


#### SPRING GARDEN ST

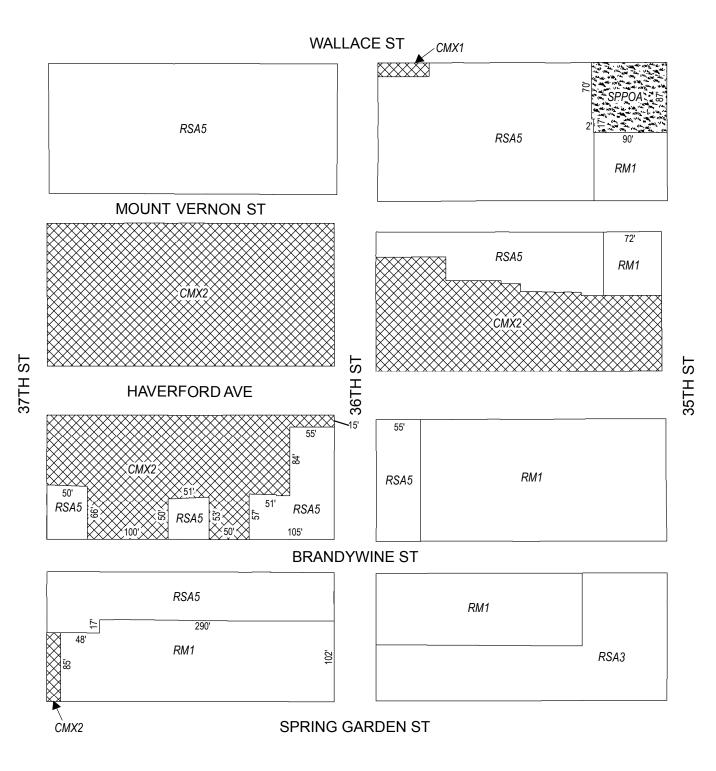
### **Zoning Districts**

RSA-3/RSA-5 Residential Single-Family; RM-1/RM-2 Residential Multi-Family

CMX-1/CMX-2 Commercial Mixed-Use



## Map B5 Proposed Zoning

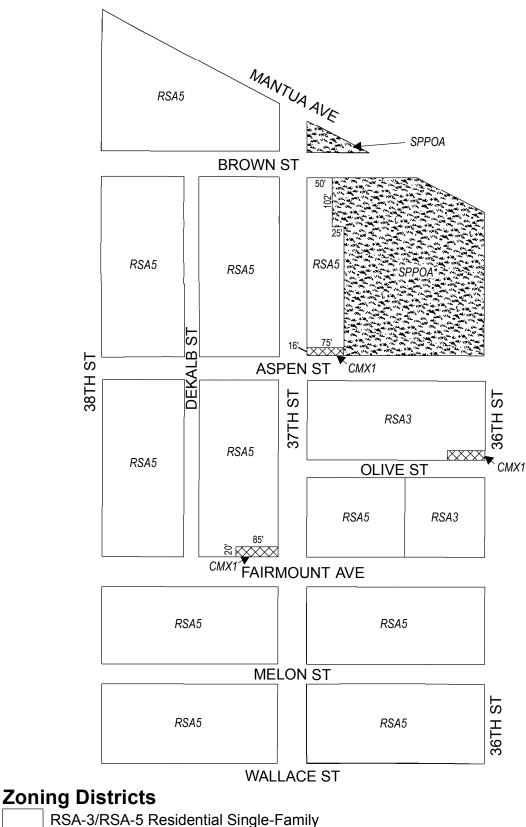


### **Zoning Districts**

RSA-3/RSA-5 Residential Single-Family; RM-1 Residential Multi-Family

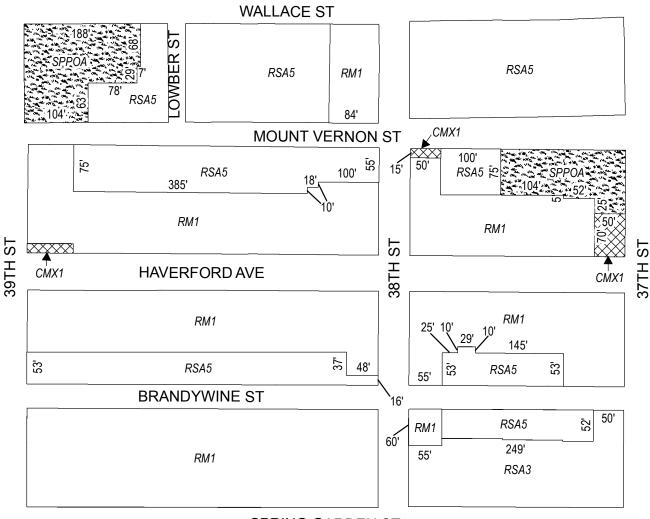
CMX-1; CMX-2 Commercial Corridor Mixed-Use

# Map B6 Proposed Zoning



### CMX-1 Commercial Mixed-Use

# Map B7 Proposed Zoning



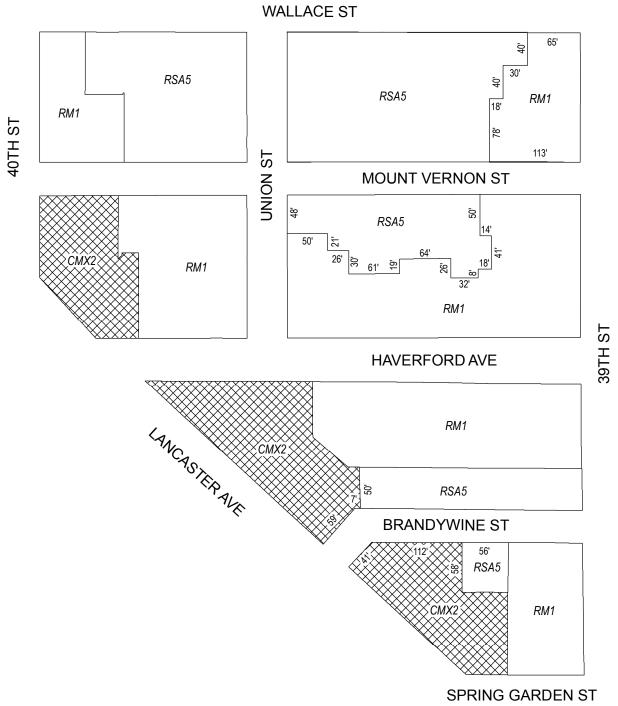
SPRING GARDEN ST

## **Zoning Districts**

RSA-3/RSA-5 Residential Single-Family; RM-1 Residential Multi-Family

CMX-1 Commercial Mixed-Use

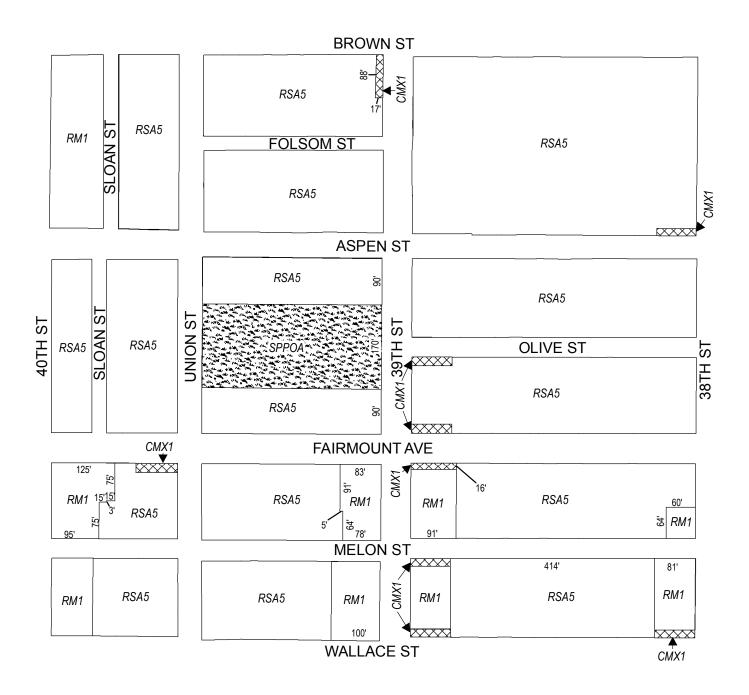
# Map B8 Proposed Zoning



### **Zoning Districts**

RSA-5 Residential Single-Family; RM-1 Residential Multi-Family

# Map B9 Proposed Zoning

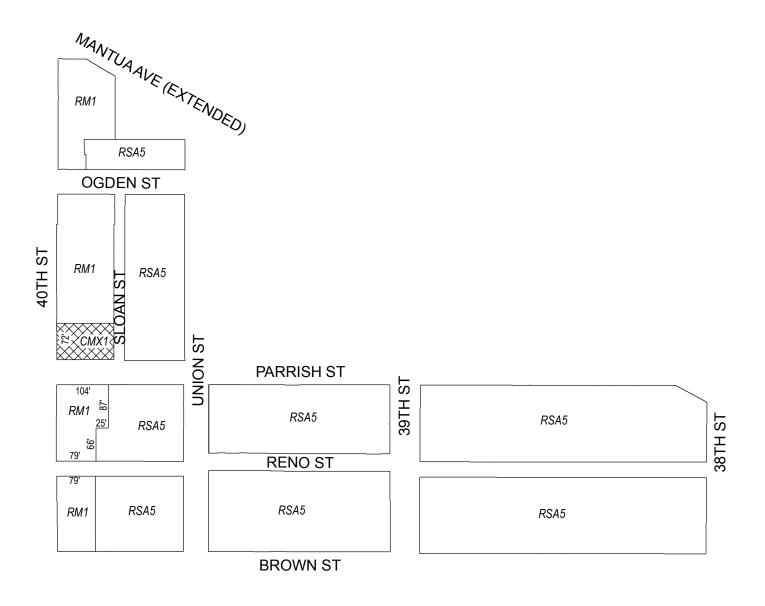


### **Zoning Districts**

RSA-5 Residential Single-Family; RM-1 Residential Multi-Family

🖄 CMX-1 Commercial Mixed-Use

# Map B10 Proposed Zoning



### **Zoning Districts**

RSA-5 Residential Single-Family; RM-1 Residential Multi-Family

BILL NO. 170398 continued

**Certified Copy** 

CERTIFICATION: This is a true and correct copy of the original Bill, Passed by the City Council on June 22, 2017. The Bill was Signed by the Mayor on July 11, 2017.

Michael & Decker

Michael A. Decker Chief Clerk of the City Council