

#### (Bill No. 171003)

#### AN ORDINANCE

To amend the Philadelphia Zoning Maps by changing the zoning designations of certain areas of land located within an area bounded by Allegheny Avenue, 2nd Street, Lehigh Avenue, and 6th Street, all under certain terms and conditions.

#### THE COUNCIL OF THE CITY OF PHILADELPHIA HEREBY ORDAINS:

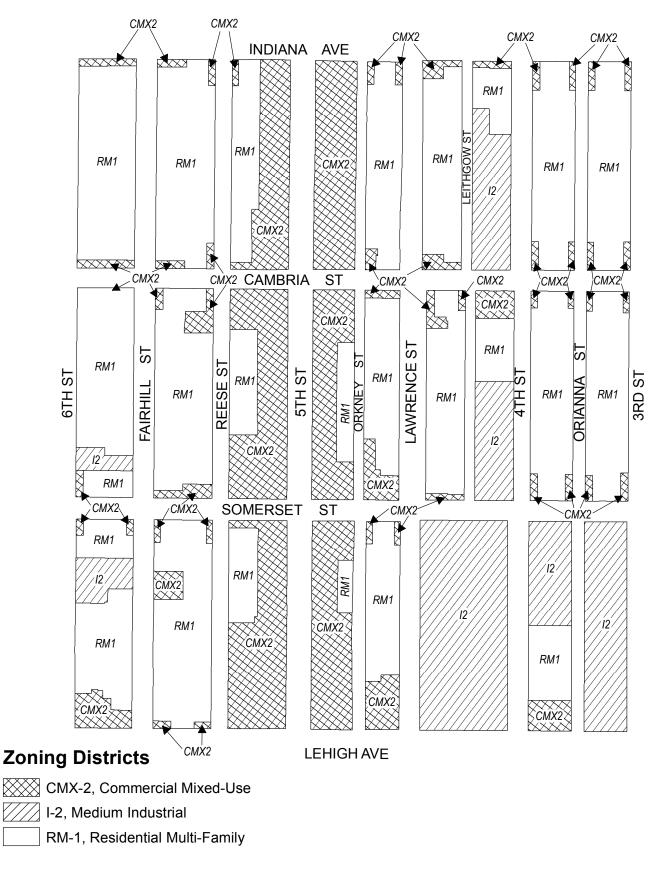
SECTION 1. Pursuant to Section 14-106 of The Philadelphia Code, the Philadelphia Zoning Maps are hereby amended by changing the zoning designations of certain areas of land within an area bounded Allegheny Avenue, 2nd Street, Lehigh Avenue, and 6th Street, from the existing zoning designations indicated on Maps "A1" and "A2" set forth below to the zoning designations indicated on Maps "B1" and "B2" set forth below.

SECTION 2. This Ordinance shall become effective immediately.

Certified Copy

Z

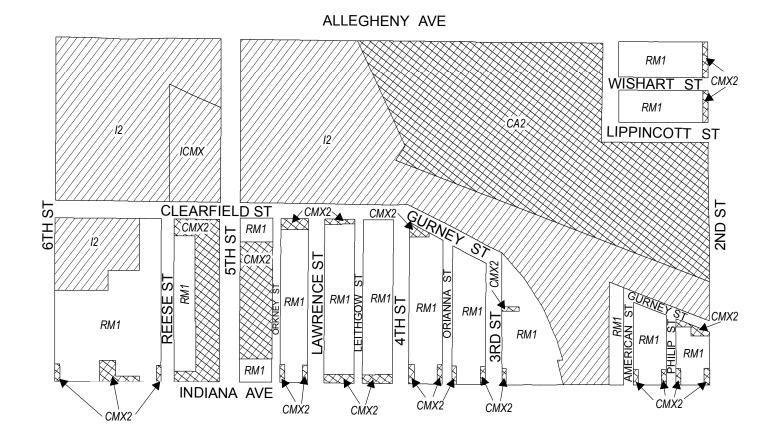
# Map A1 Existing Zoning



Certified Copy

Ν

# Map A2 Existing Zoning



### **Zoning Districts**

CMX-2, Commercial Mixed-Use; CA-2, Auto-Oriented Commercial

ICMX, Industrial Commercial Mixed-Use; I-2, Medium Industrial

RM-1, Residential Multi-Family

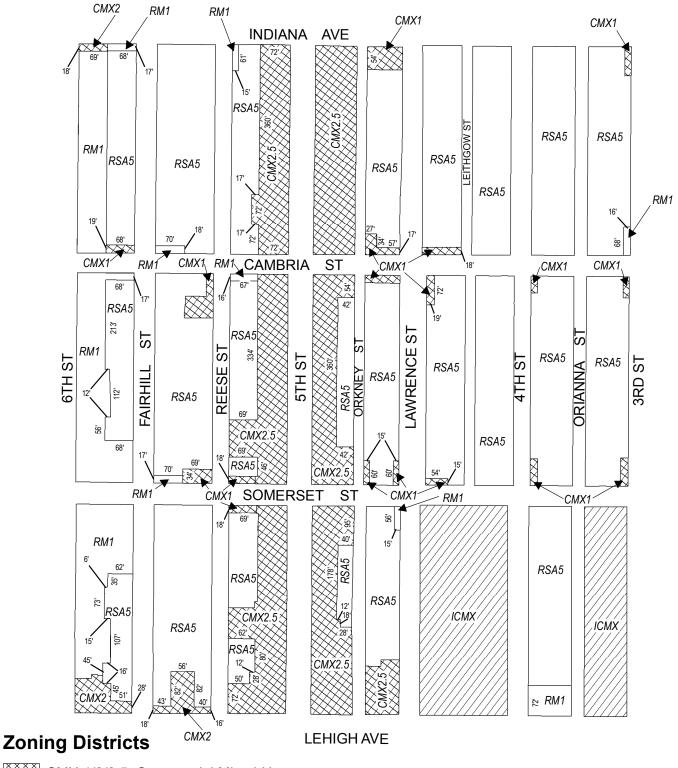
City of Philadelphia

Certified Copy

Ν

Å

## Map B1 Proposed Zoning





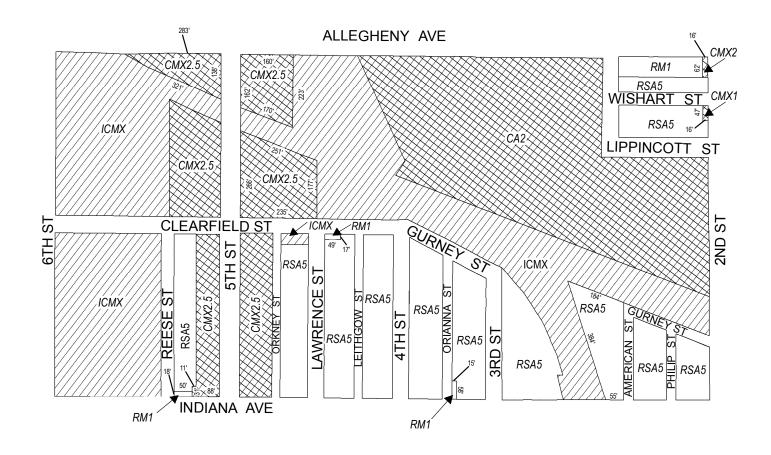
CMX-1/2/2.5, Commercial Mixed-Use

ICMX, Industrial Commercial Mixed-Use

RSA-5, Residential Single-Family; RM-1, Residential Multi-Family

Certified Copy

## Map B2 Proposed Zoning



### **Zoning Districts**

CMX-1/2/2.5, Commercial Mixed-Use

ICMX, Industrial Commercial Mixed-Use

RM-1, Residential Multi-Family; RSA-5, Residential Single-Family

BILL NO. 171003 continued

**Certified Copy** 

CERTIFICATION: This is a true and correct copy of the original Bill, Passed by the City Council on March 8, 2018. The Bill was Signed by the Mayor on March 20, 2018.

Michael & Decker

Michael A. Decker Chief Clerk of the City Council