City of Philadelphia



(Bill No. 180137)

AN ORDINANCE

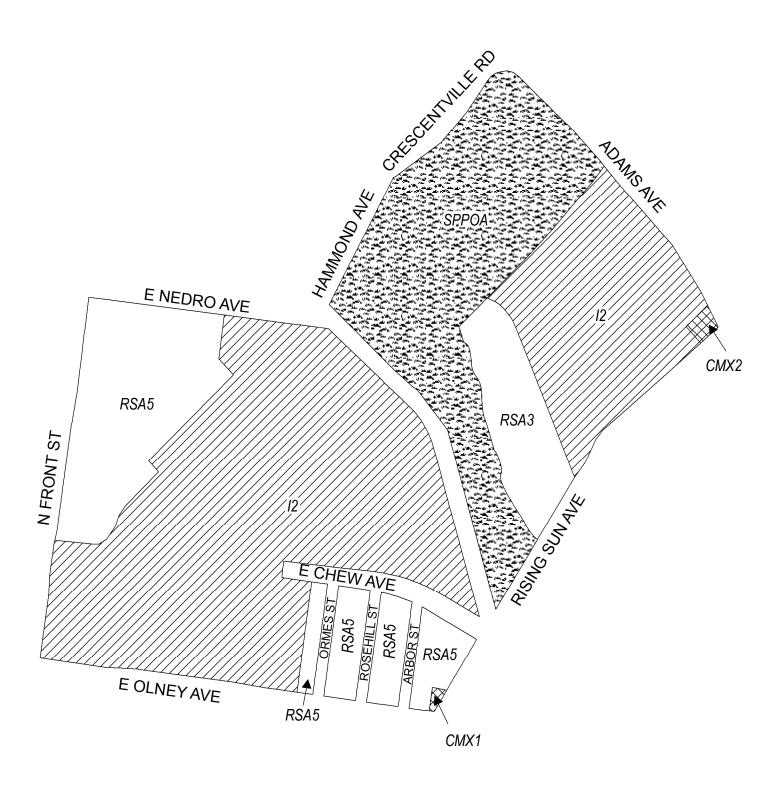
To amend the Philadelphia Zoning Maps by changing the zoning designations of certain areas of land located within an area bounded by Adams Avenue, Tabor Avenue, Harrison Street, Whitaker Avenue, Roosevelt Boulevard, Bingham Street, East Olney Avenue, North Front Street, Nedro Avenue, Hammond Avenue, and Crescentville Road.

THE COUNCIL OF THE CITY OF PHILADELPHIA HEREBY ORDAINS:

SECTION 1. Pursuant to Section 14-106 of The Philadelphia Code, the Philadelphia Zoning Maps are hereby amended by changing the zoning designations of certain areas of land within an area bounded by Adams Avenue, Tabor Avenue, Harrison Street, Whitaker Avenue, Roosevelt Boulevard, Bingham Street, East Olney Avenue, North Front Street, Nedro Avenue, Hammond Avenue, and Crescentville Road from the existing zoning designations indicated on Maps "A1," "A2," "A3" and "A4"set forth below to the zoning designations indicated on Maps "B1," "B2," "B3" and "B4" set forth below.

SECTION 2. This Ordinance shall become effective immediately.

Map A1 Existing Zoning



Zoning Districts

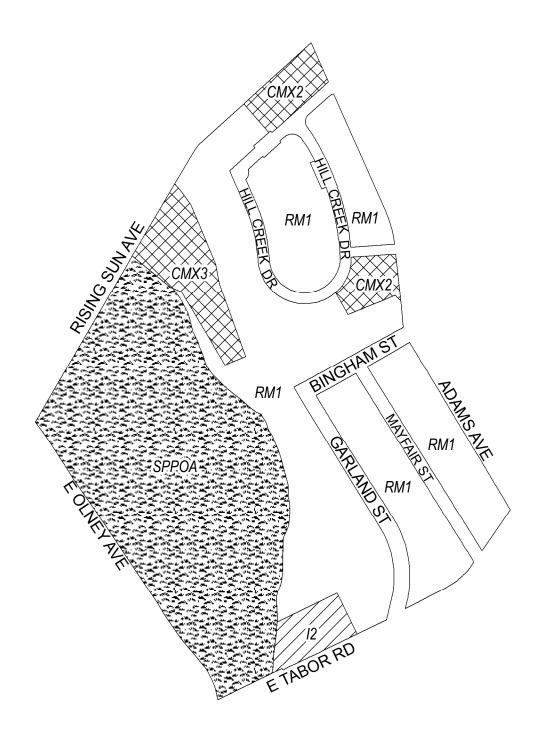
CMX-1/CMX-2 Commercial Mixed-Use

I-2 Medium Industrial

RSA-3, RSA-5 Single-Family Attached



Map A2 Existing Zoning



Zoning Districts

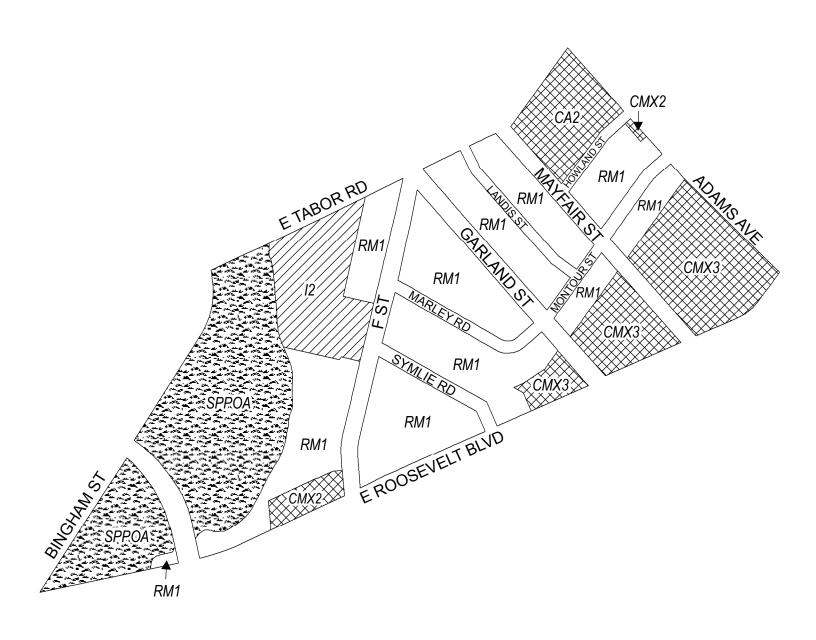
CMX-2, CMX-3 Commercial Mixed-Use

// I-2 Medium Industrial

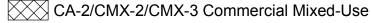
RM-1 Residential Multi-Family



Map A3 Existing Zoning



Zoning Districts



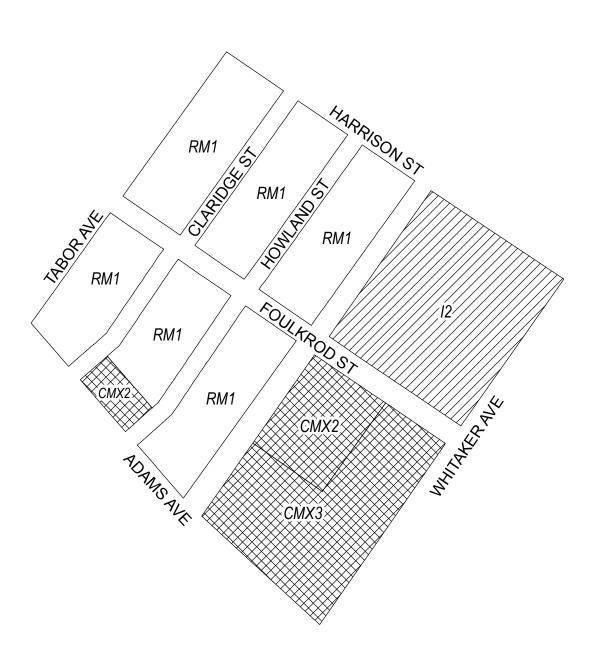








Map A4 Existing Zoning



Zoning Districts

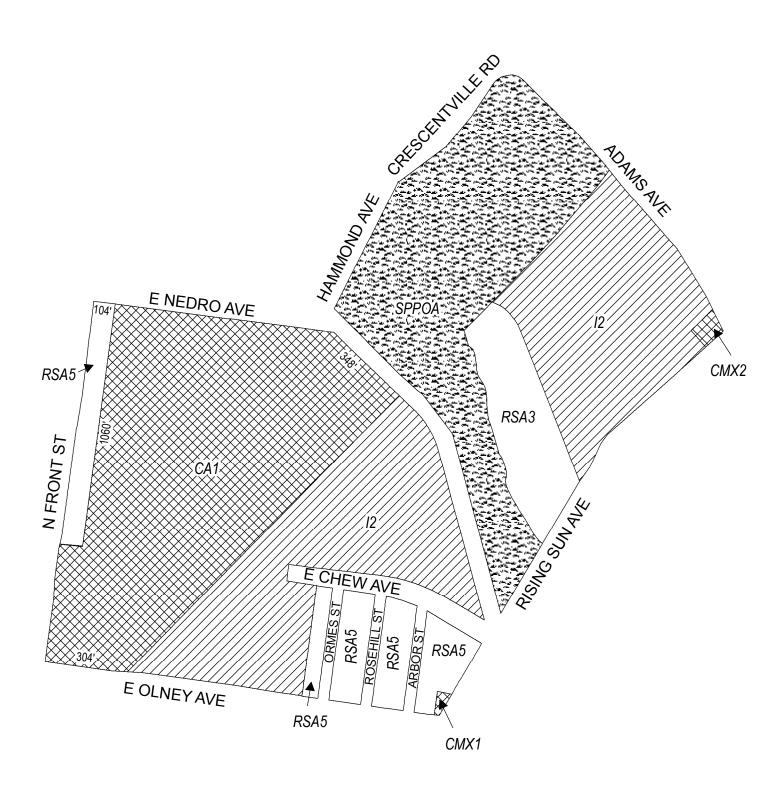
CMX-2/CMX-3 Commercial Mixed-Use

I-2 Medium Industrial

RM-1 Residential Multi-Family, RSA-5 Single-Family Attached



Map B1 Proposed Zoning



Zoning Districts

CMX-1/CMX-2 Commercial Mixed-Use, CA-1 Auto-Oriented Commercial

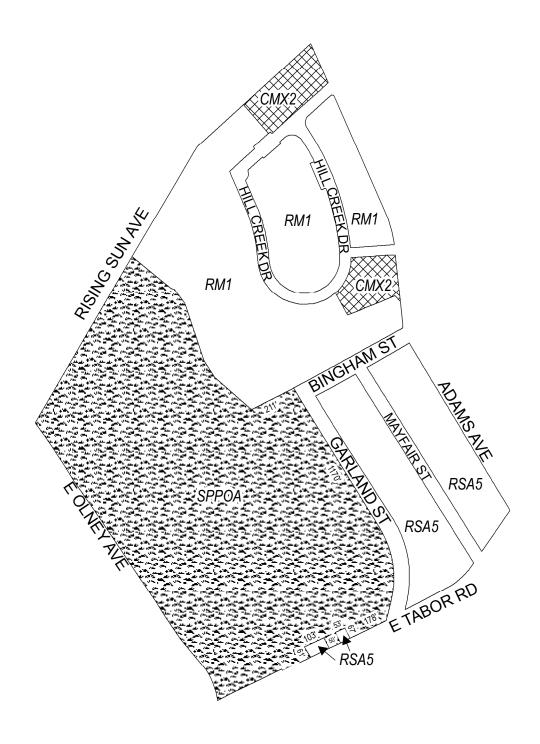
I-2 Medium Industrial

RSA-3/RSA-5 Single-Family Attached





Map B2 Proposed Zoning



Zoning Districts

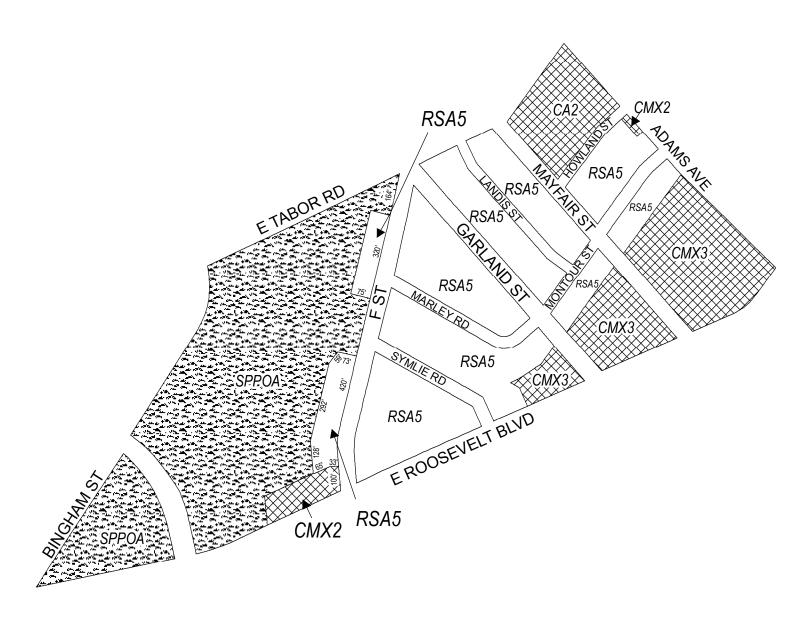
CMX-2, CMX-3 Commercial Mixed-Use

I-2 Medium Industrial

RM-1 Residential Multi-Family



Map B3 Proposed Zoning



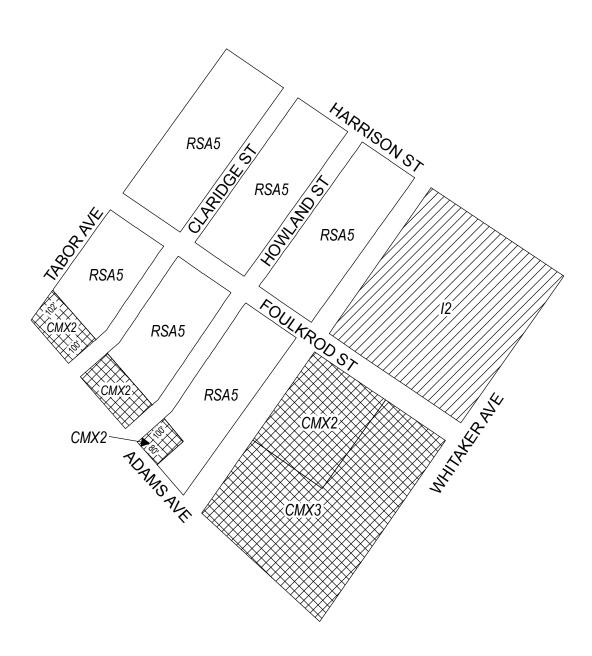
Zoning Districts

CA-2 Auto-Oriented Commercial, CMX-2/CMX-3 Commercial Mixed-Use

RSA-5 Residential Single-Family Attached



Map B4 Proposed Zoning



Zoning Districts

CMX-2/CMX-3 Commercial Mixed-Use

I-2 Medium Industrial

RSA-5 Single-Family Attached



City of Philadelphia

BILL NO. 180137 continued

Certified Copy

CERTIFICATION: This is a true and correct copy of the original Bill, Passed by the City Council on April 5, 2018. The Bill was Signed by the Mayor on April 18, 2018.

Michael A. Decker

Michael a Decker

Chief Clerk of the City Council