

(Bill No. 180173)

AN ORDINANCE

To amend the Philadelphia Zoning Maps by changing the zoning designations of certain areas of land located within an area bounded by Sheffield Avenue, Leon Street, Solly Avenue, Frankford Avenue, Stanwood Street, and Erdrick Street.

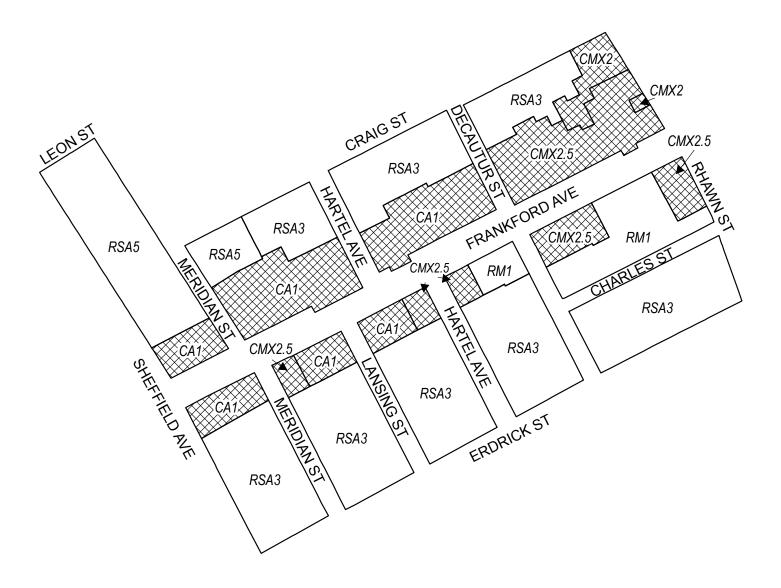
THE COUNCIL OF THE CITY OF PHILADELPHIA HEREBY ORDAINS:

SECTION 1. Pursuant to Section 14-106 of The Philadelphia Code, the Philadelphia Zoning Maps are hereby amended by changing the zoning designations of certain areas of land within an area bounded by Sheffield Avenue, Leon Street, Solly Avenue, Frankford Avenue, Stanwood Street, and Erdrick Street, from the existing zoning designations indicated on Maps "A1" and "A2", set forth below to the zoning designations indicated on Maps "B1" and "B2", set forth below.

SECTION 2. This Ordinance shall become effective immediately.

Ν

Map A1 Existing Zoning

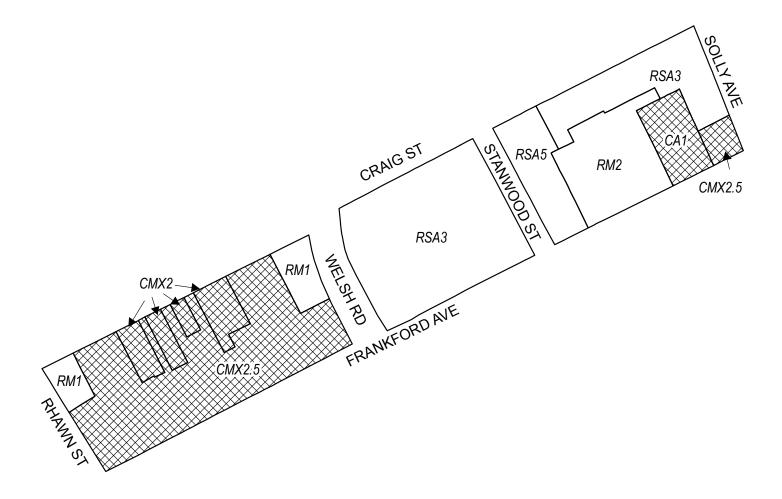


Zoning Districts

CA-1 Auto-Oriented Commercial, CMX-2/CMX-2.5 Commercial Mixed-Use RM-1 Residential Multi-Family, RSA-3/RSA-5 Residential Single-Family Attached

Certified Copy

Map A2 Existing Zoning

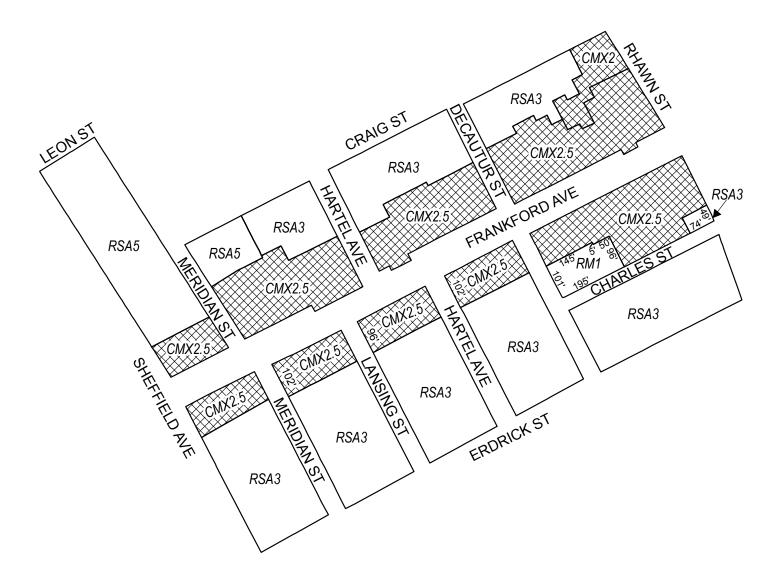


Zoning Districts

CA-1 Auto-Oriented Commercial, CMX-2/CMX-2.5 Commercial Mixed-Use RM-1/RM-2 Residential Multi-Family, RSA-3/RSA-5 Residential Single-Family Attached

Certified Copy

Map B1 Proposed Zoning



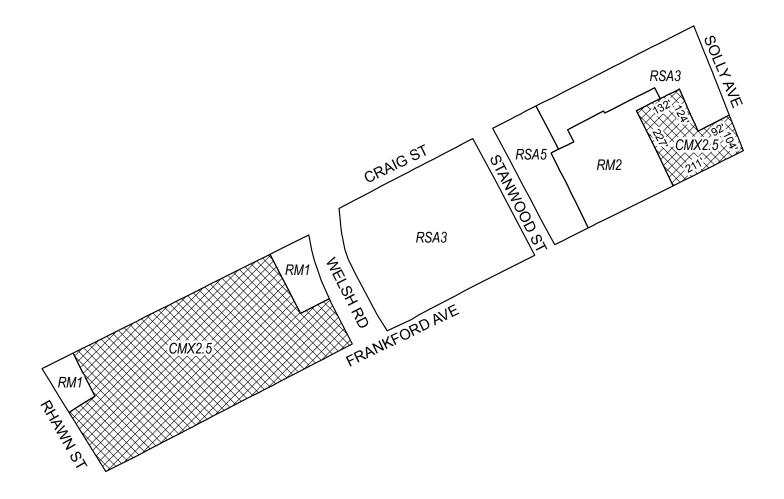
Zoning Districts

CMX-2/CMX-2.5 Commercial Mixed-Use

RM-1 Residential Multi-Family, RSA-3/RSA-5 Residential Single-Family Attached

Certified Copy

Map B2 Proposed Zoning



Zoning Districts

CMX-2.5 Commercial Mixed-Use

RM-1/RM-2 Residential Multi-Family, RSA-3/RSA-5 Residential Single-Family Attached

BILL NO. 180173 continued

Certified Copy

CERTIFICATION: This is a true and correct copy of the original Bill, Passed by the City Council on April 19, 2018. The Bill was Signed by the Mayor on May 2, 2018.

Michael & Decker

Michael A. Decker Chief Clerk of the City Council