City of Philadelphia



AN ORDINANCE

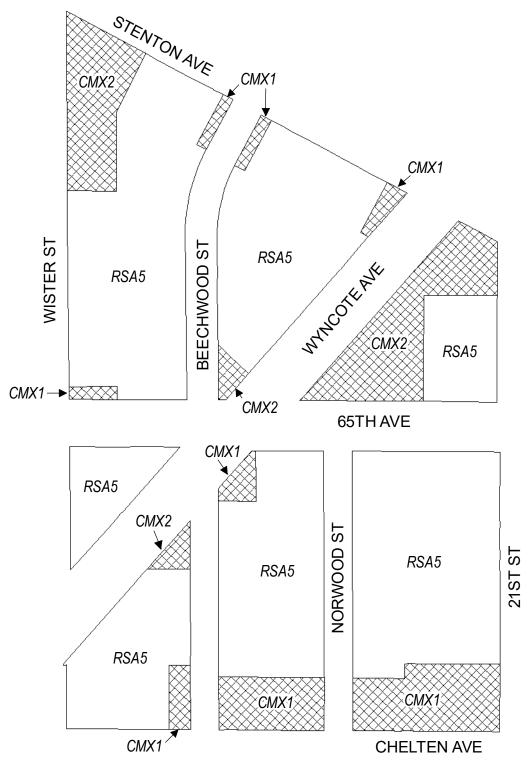
To amend the Philadelphia Zoning Maps by changing the zoning designations of certain areas of land located within an area bounded by Stenton Avenue, Chelten Avenue, Broad Street, Windrim Avenue, Belfield Avenue, and Wister Street.

THE COUNCIL OF THE CITY OF PHILADELPHIA HEREBY ORDAINS:

SECTION 1. Pursuant to Section 14-106 of The Philadelphia Code, the Philadelphia Zoning Maps are hereby amended by changing the zoning designations of certain areas of land within an area bounded by Stenton Avenue, Chelten Avenue, Broad Street, Windrim Avenue, Belfield Avenue, and Wister Street. from the existing zoning designations indicated on Maps "A1," "A2," "A3," "A4," "A5," "A6," "A7," "A8," "A9," "A10," "A11," "A12," "A13," "A14," "A15," "A16," "A17," "A18," "A19," "A20," "A21," "A22," "A23," and "A24" set forth below to the zoning designations indicated on Maps "B1," "B2," "B3," "B4," "B5," "B6," "B7," "B8," "B9," "B10," "B11," "B12," "B13," "B14," "B15," "B16," "B17," "B18," "B19," "B20," "B21," "B22," "B23," and "B24" set forth below.

SECTION 2. This Ordinance shall become effective immediately.

Map A1 Existing Zoning



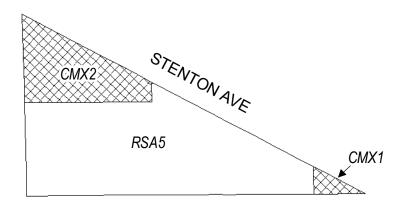
Zoning Districts

CMX-1/CMX-2, Commercial Mixed-Use

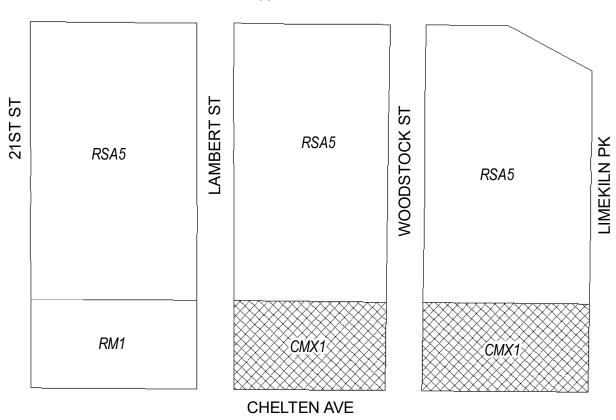
RSA-5, Residential Single-Family Attached



Map A2 Existing Zoning



65TH AVE

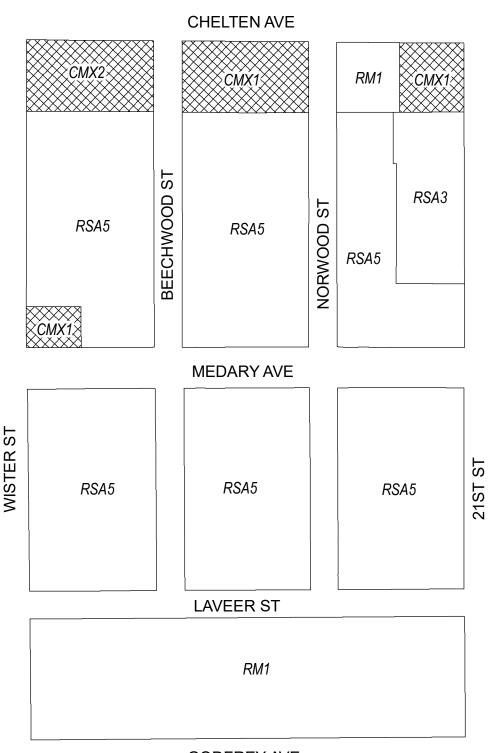


Zoning Districts

CMX-1/CMX-2, Commercial Mixed-Use



Map A3 Existing Zoning



GODFREY AVE

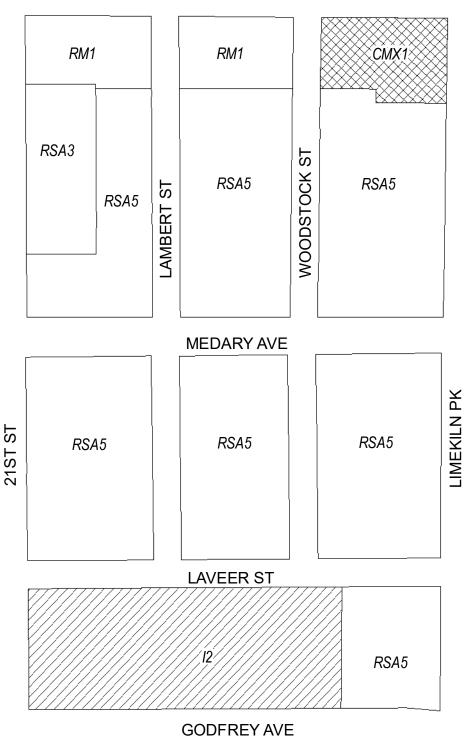
Zoning Districts

CMX-1/CMX-2, Commercial Mixed-Use



Map A4 Existing Zoning

CHELTEN AVE



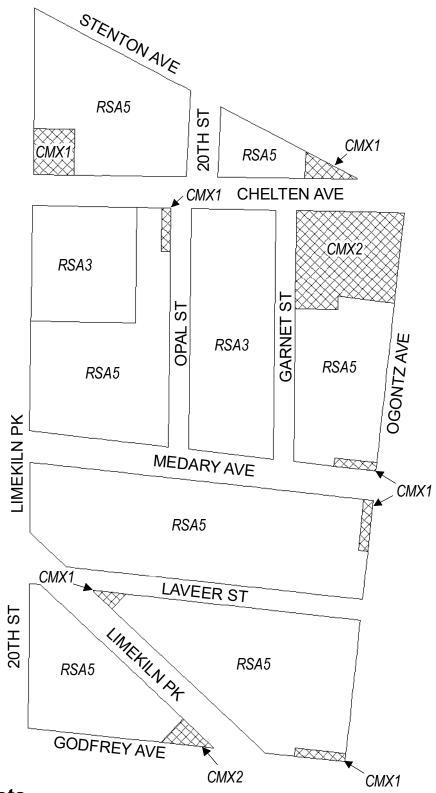
Zoning Districts

CMX-1, Commercial Mixed-Use

I-2, Medium Industrial



Map A5 Existing Zoning



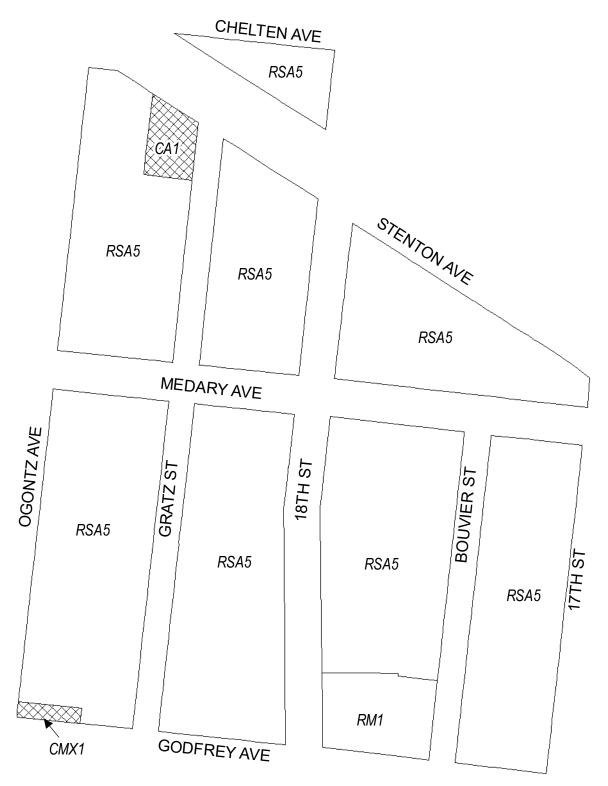
Zoning Districts

CMX-1/CMX-2, Commercial Mixed-Use

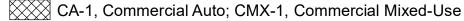
RSA-3/RSA-5, Residential Single-Family Attached



Map A6 Existing Zoning

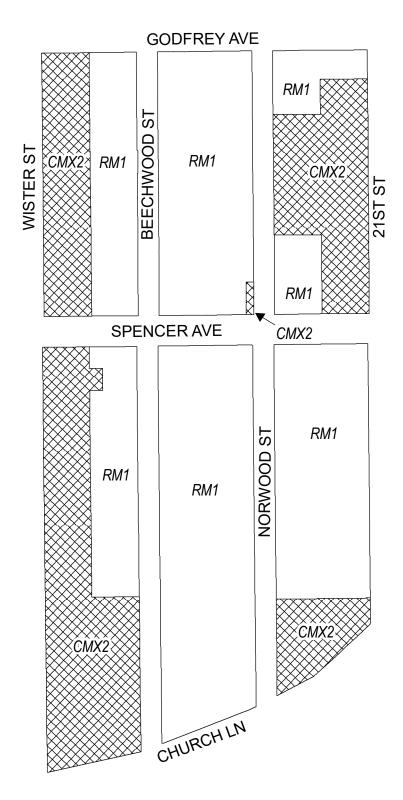


Zoning Districts





Map A7 Existing Zoning



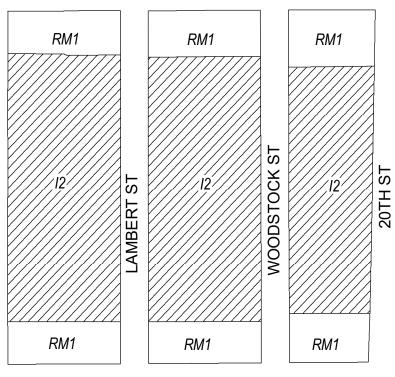
Zoning Districts

CMX-2, Commercial Mixed-Use

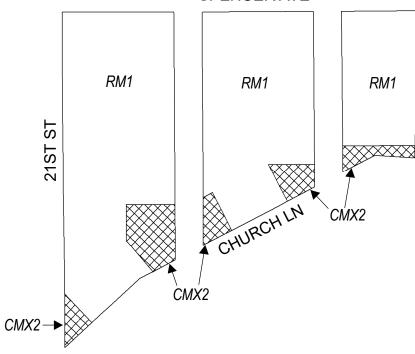


Map A8 Existing Zoning

GODFREY AVE



SPENCER AVE



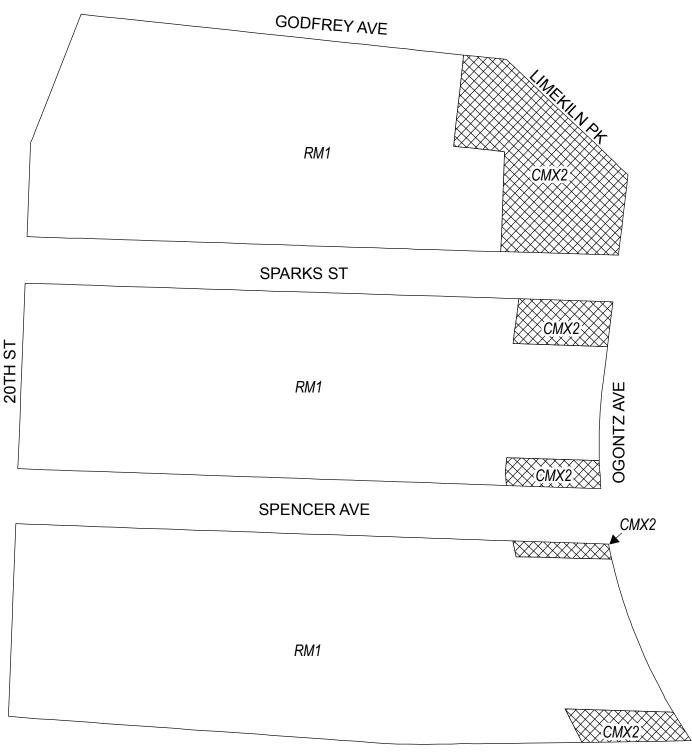
Zoning Districts

CMX-2, Commercial Mixed-Use

// I-2, Medium Industrial



Map A9 Existing Zoning



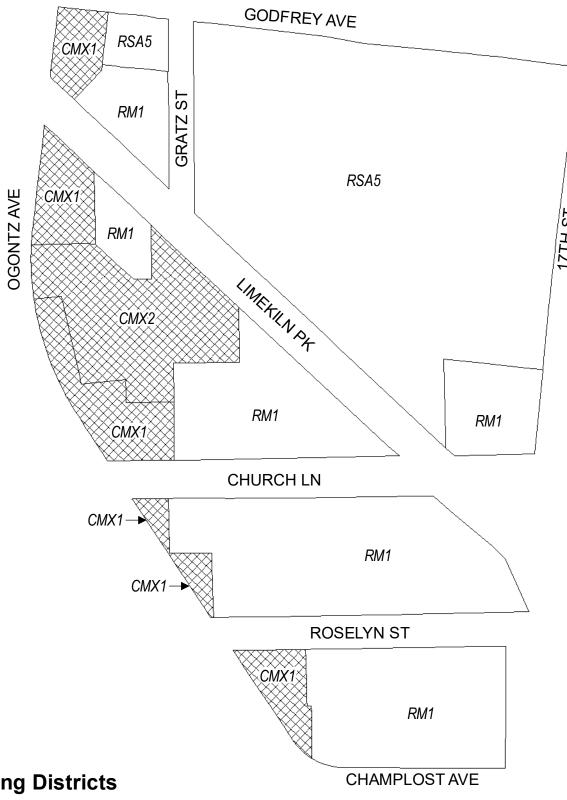
CHURCH LN

Zoning Districts

CMX-2, Commercial Mixed-Use



Map A10 Existing Zoning

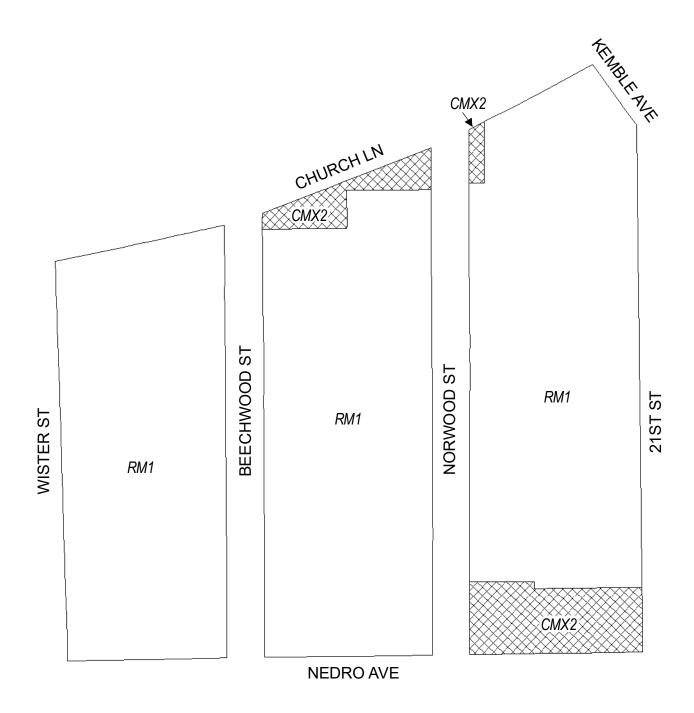




X CMX-1/CMX-2, Commercial Mixed-Use



Map A11 Existing Zoning

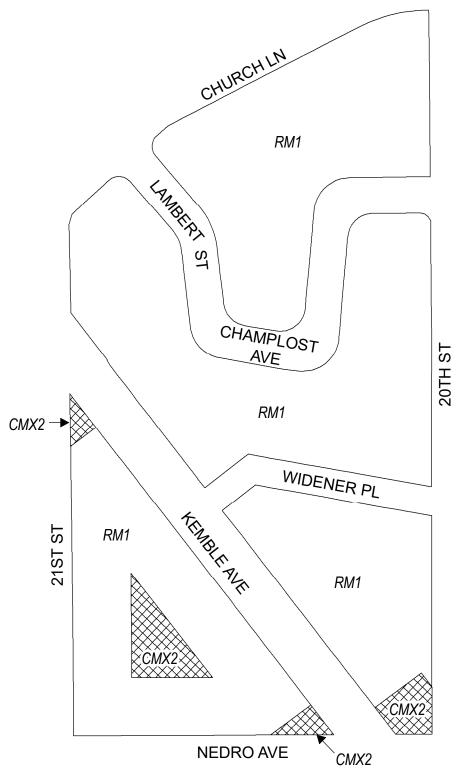


Zoning Districts

CMX-2, Commercial Mixed-Use



Map A12 Existing Zoning

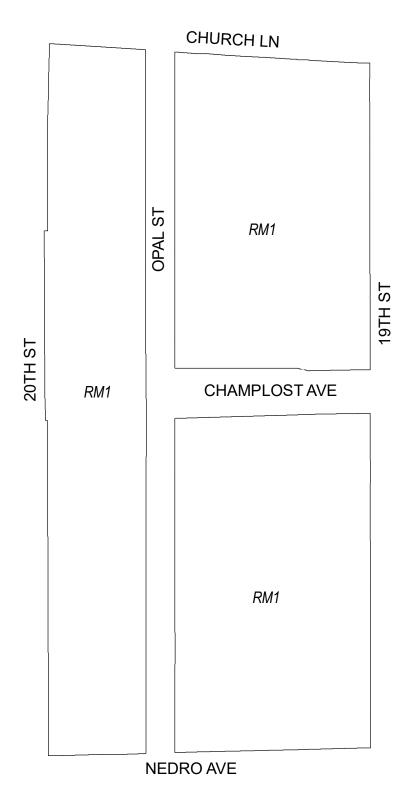


Zoning Districts

CMX-2, Commercial Mixed-Use



Map A13 Existing Zoning



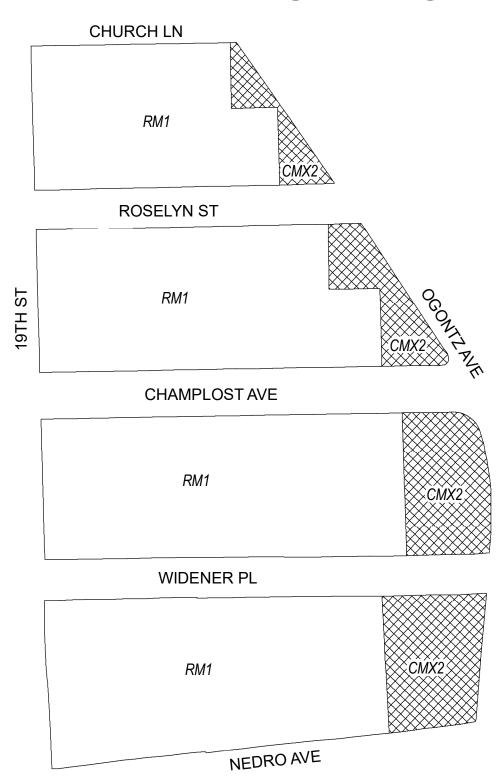
Zoning Districts



City of Philadelphia

Certified Copy

Map A14 Existing Zoning

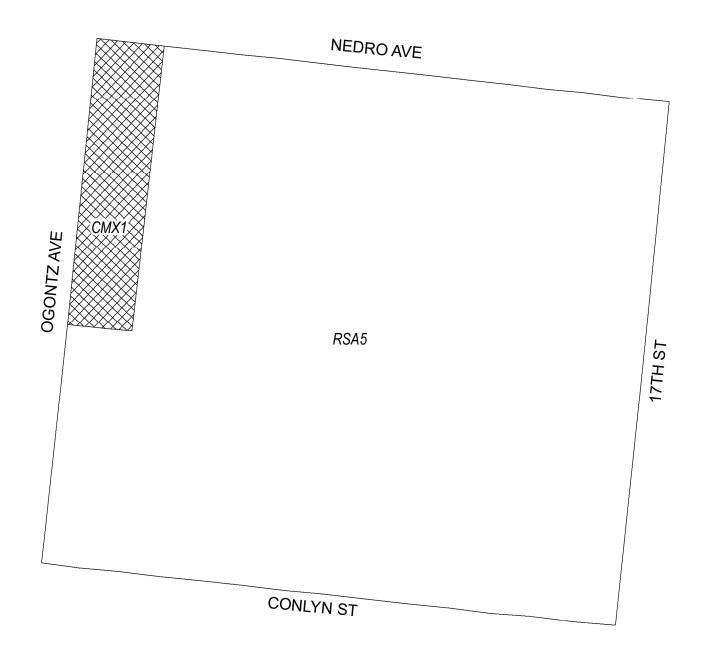


Zoning Districts

CMX-2, Commercial Mixed-Use



Map A15 Existing Zoning



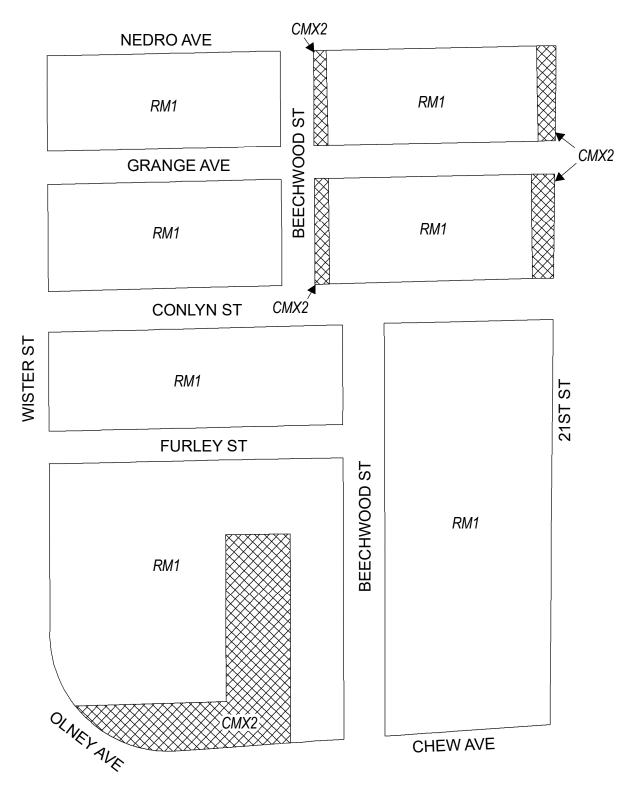
Zoning Districts

CMX-1, Commercial Mixed-Use

RSA-5, Residential Single-Family Attached



Map A16 Existing Zoning

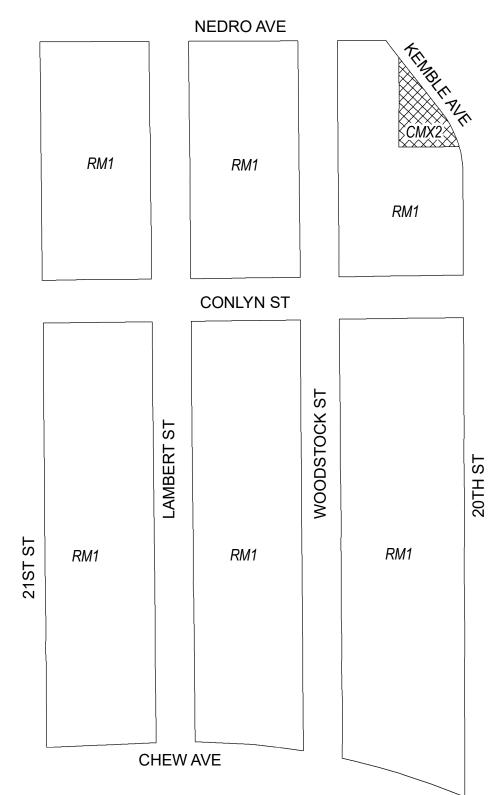


Zoning Districts

CMX-2, Commercial Mixed-Use



Map A17 Existing Zoning

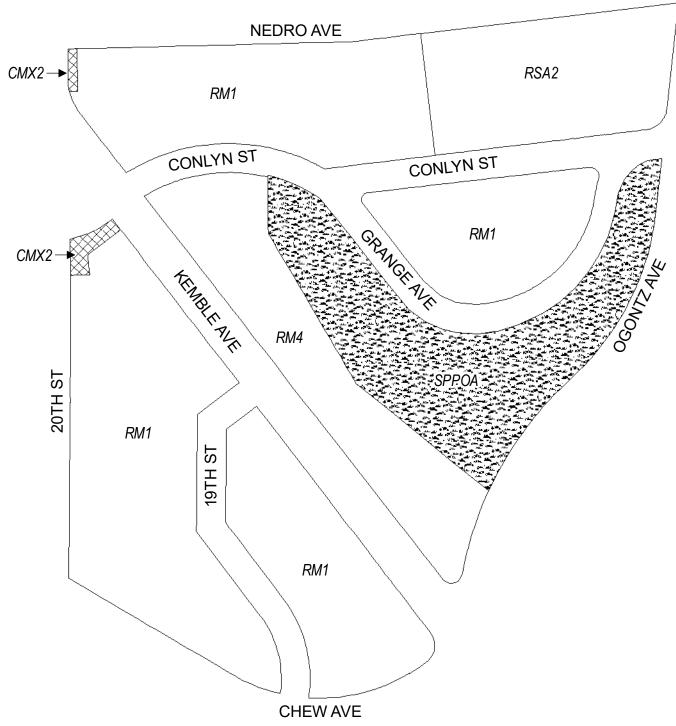




CMX-2, Commercial Mixed-Use



Map A18 Existing Zoning



Zoning Districts

CMX-2, Commercial Mixed-Use

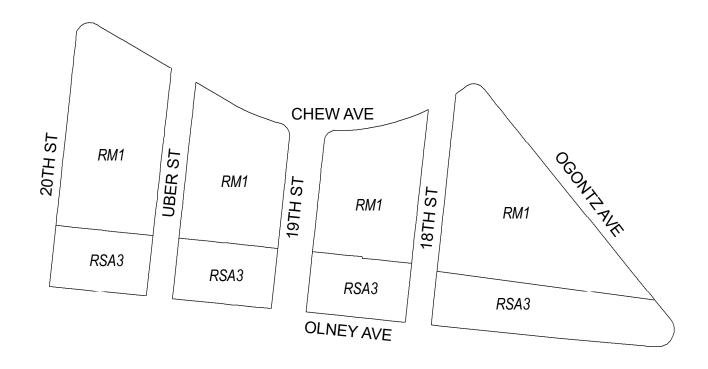








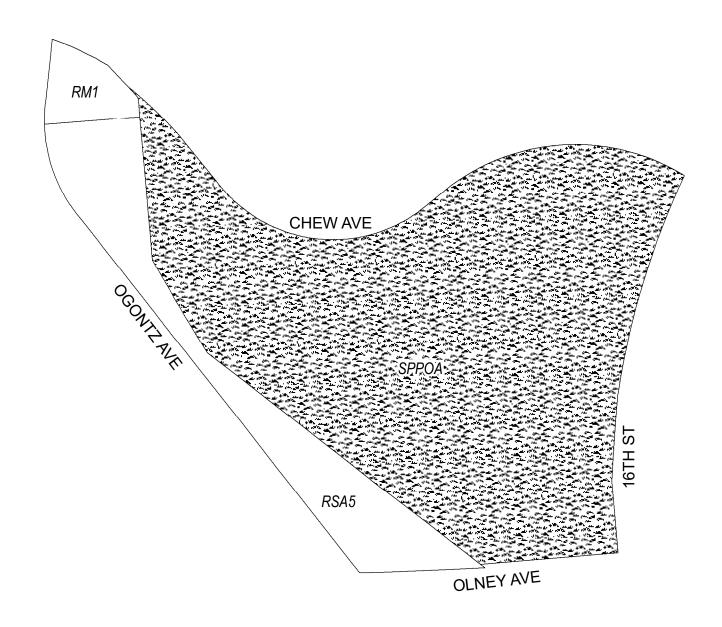
Map A19 Existing Zoning



Zoning Districts



Map A20 Existing Zoning

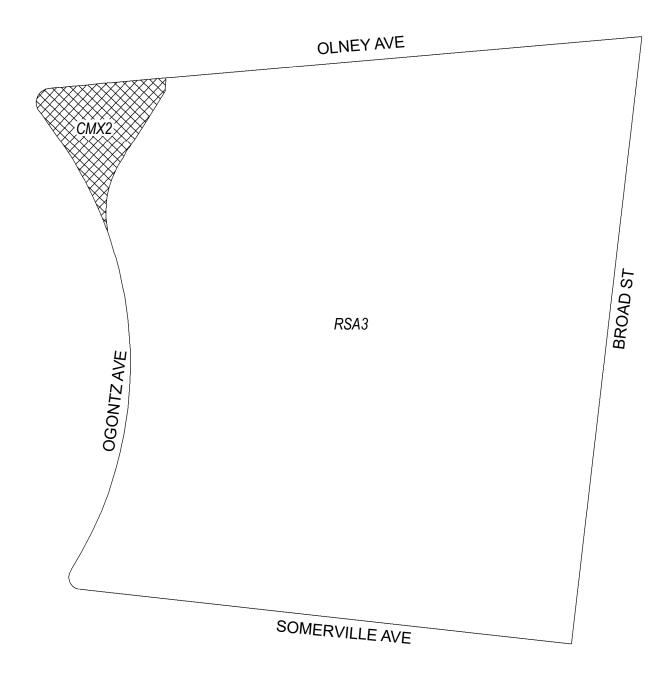


Zoning Districts





Map A21 Existing Zoning



Zoning Districts

CMX-2, Commercial Mixed-Use

RSA-3, Residential Single-Family Attached



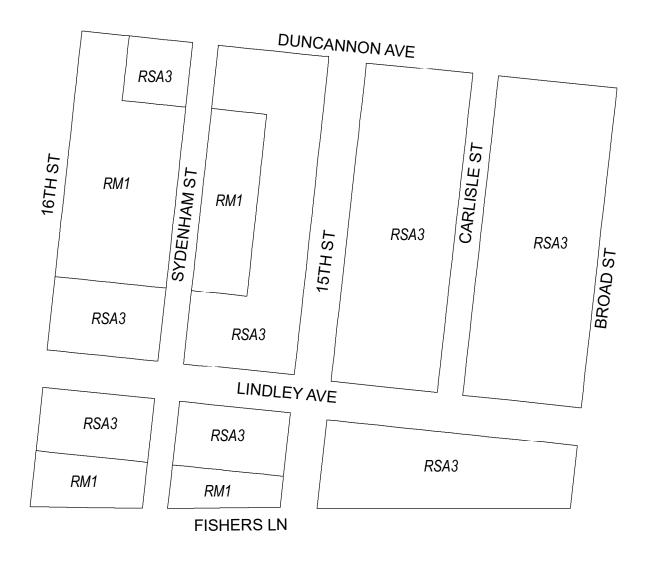
Map A22 Existing Zoning







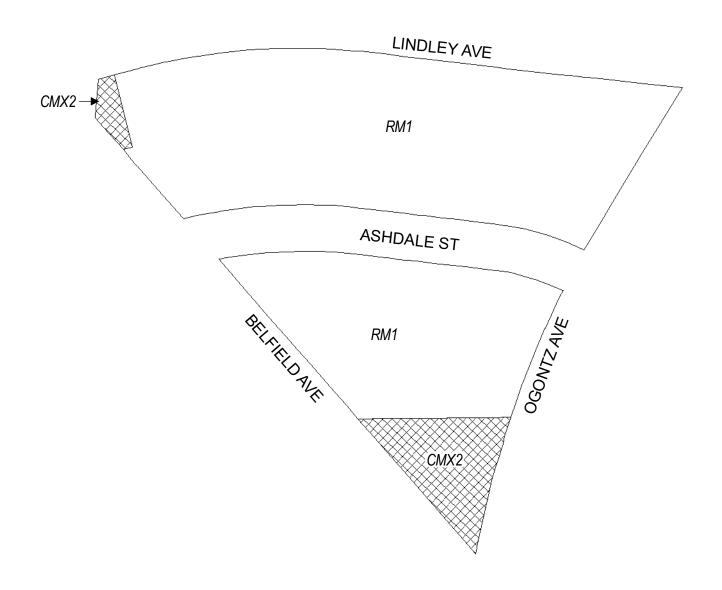
Map A23 Existing Zoning



Zoning Districts



Map A24 Existing Zoning

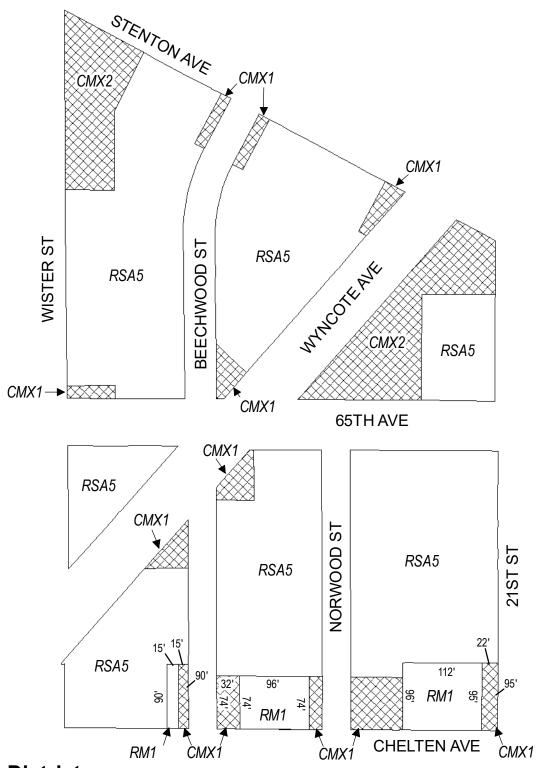


Zoning Districts

CMX-2, Commercial Mixed-Use



Map B1 Proposed Zoning

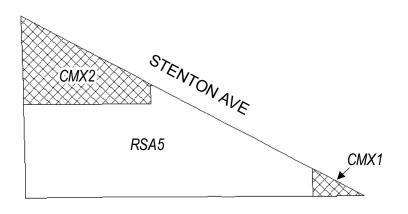




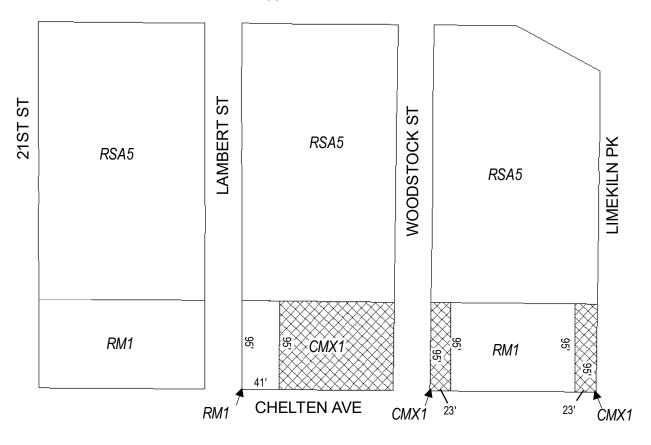
CMX-1/CMX-2, Commercial Mixed-Use



Map B2 Proposed Zoning



65TH AVE

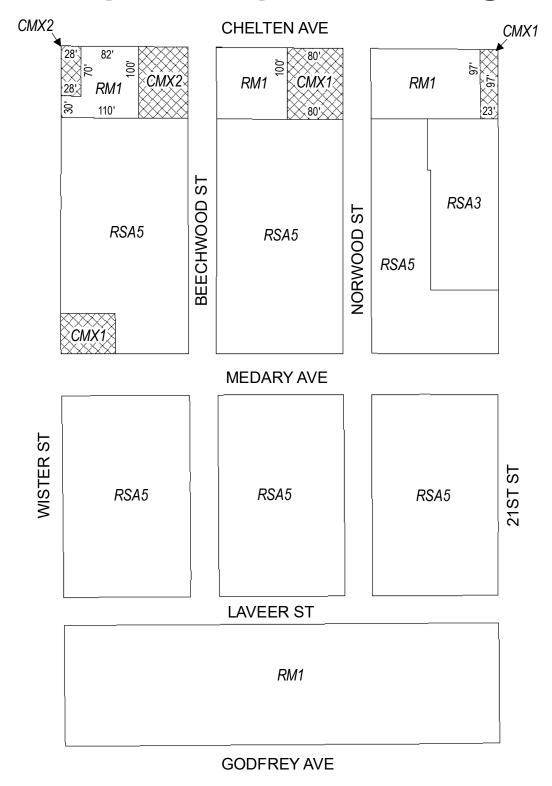


Zoning Districts

CMX-1/CMX-2, Commercial Mixed-Use



Map B3 Proposed Zoning



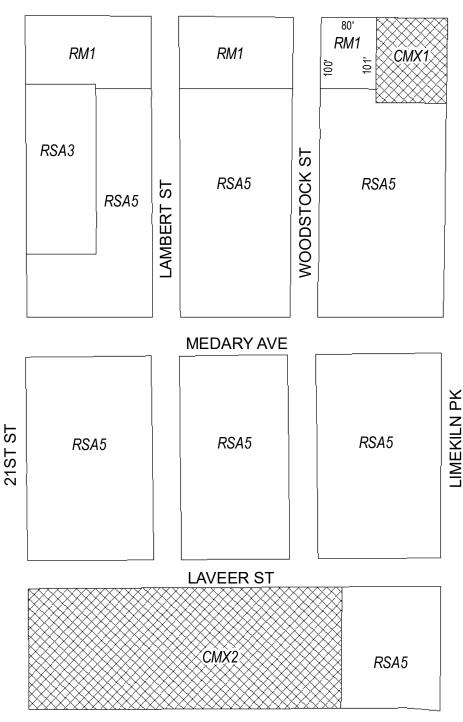
Zoning Districts

CMX-1/CMX-2, Commercial Mixed-Use



Map B4 Proposed Zoning

CHELTEN AVE



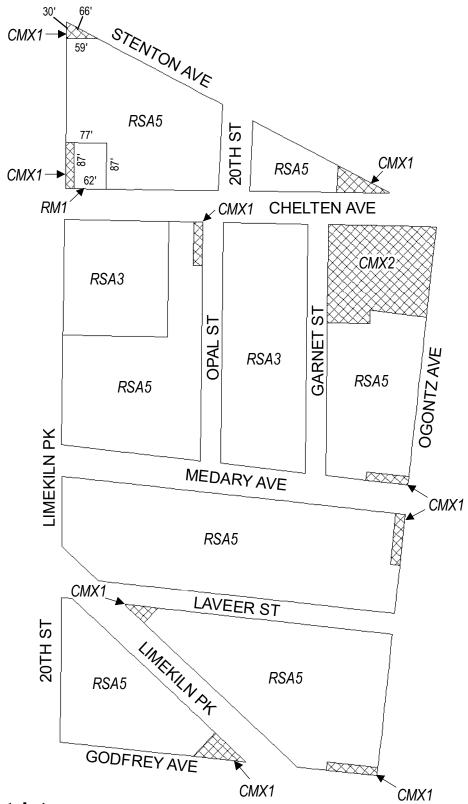
GODFREY AVE

Zoning Districts

CMX-1/CMX-2, Commercial Mixed-Use



Map B5 Proposed Zoning

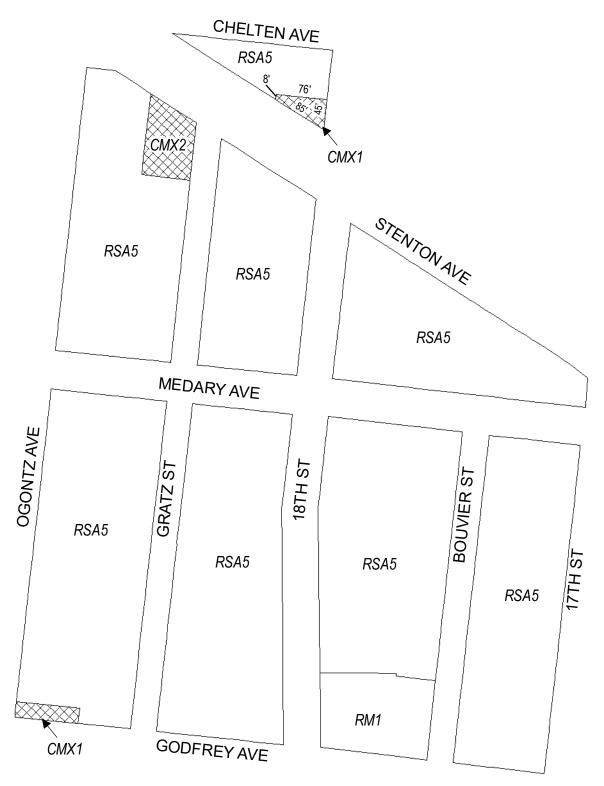


Zoning Districts

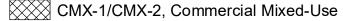
CMX-1/CMX-2, Commercial Mixed-Use



Map B6 Proposed Zoning

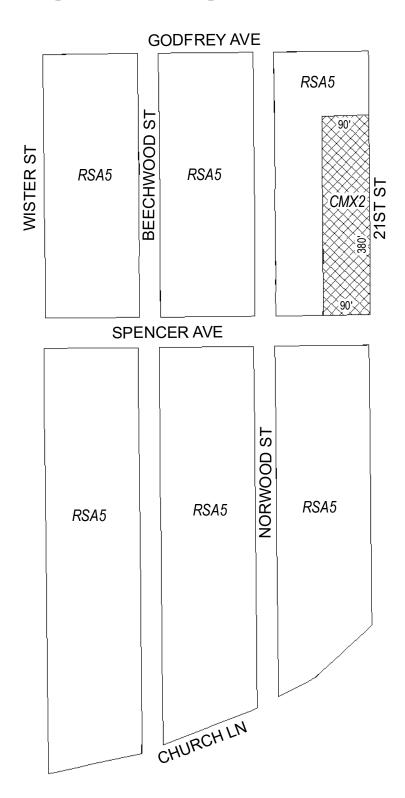


Zoning Districts





Map B7 Proposed Zoning



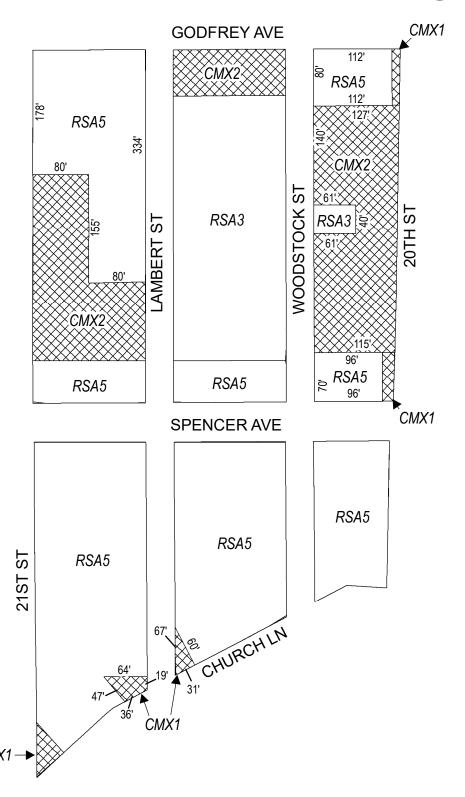
Zoning Districts



RSA-5, Residential Single-Family Attached



Map B8 Proposed Zoning



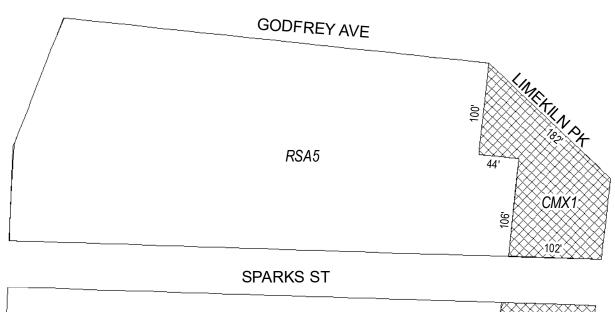
Zoning Districts

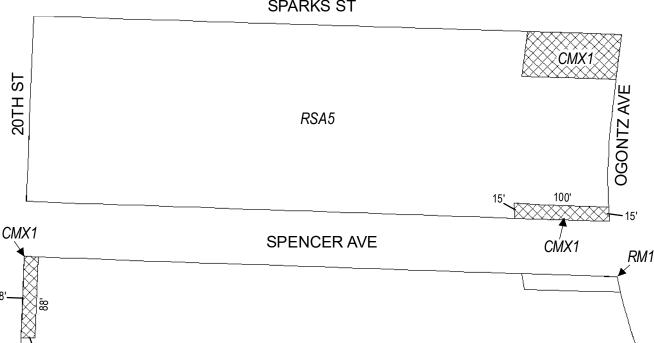
CMX-1/CMX-2, Commercial Mixed-Use

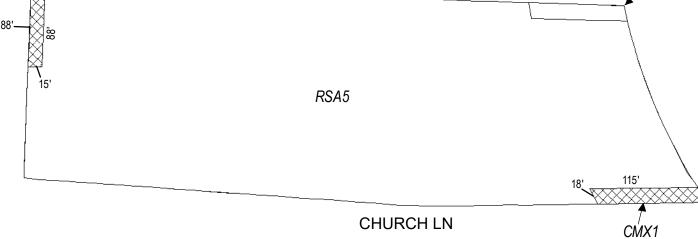
RSA-3/RSA-5, Residential Single-Family Attached



Map B9 Proposed Zoning



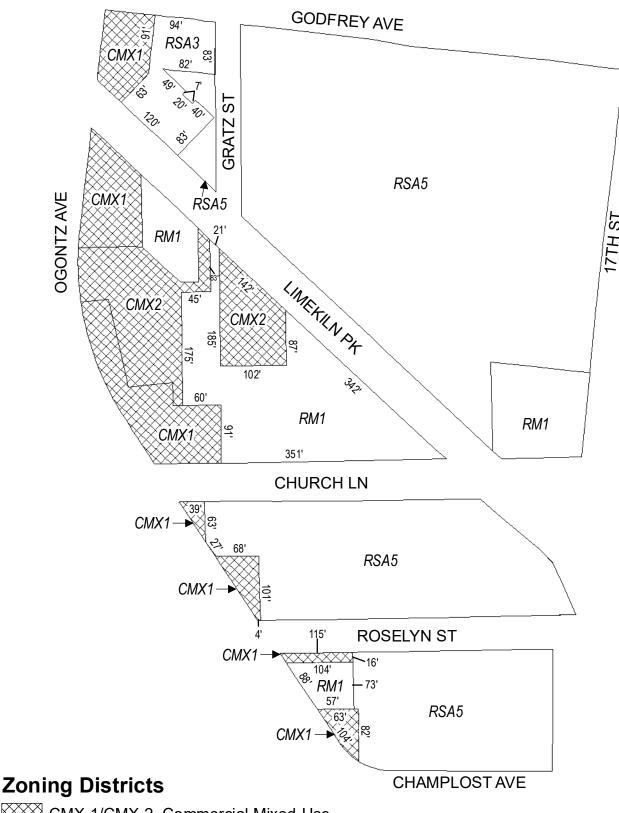


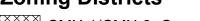


Zoning Districts

CMX-1, Commercial Mixed-Use

Map B10 Proposed Zoning

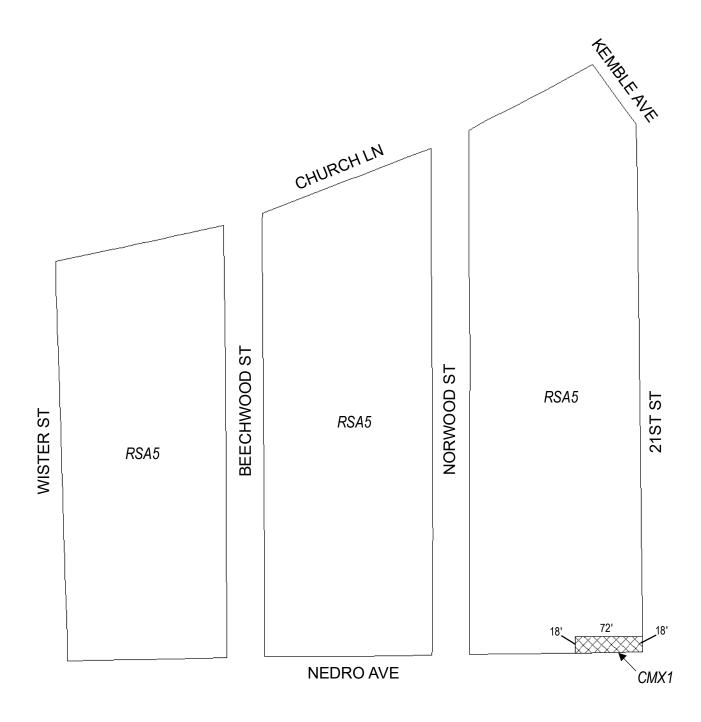




CMX-1/CMX-2, Commercial Mixed-Use



Map B11 Proposed Zoning



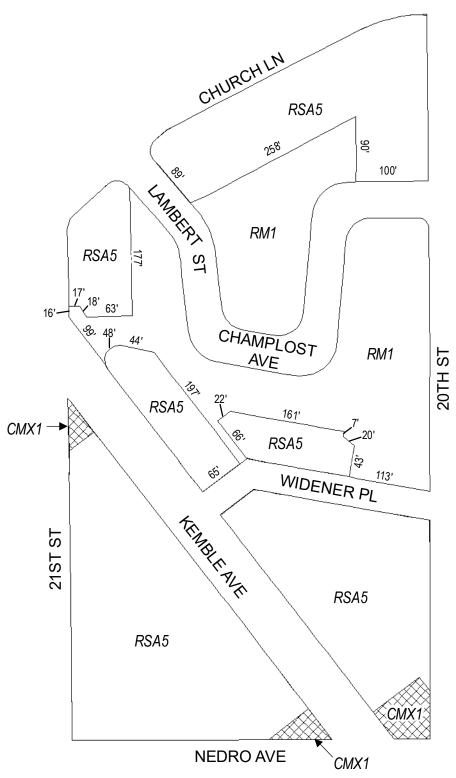
Zoning Districts

CMX-1, Commercial Mixed-Use

RSA-5, Residential Single-Family Attached



Map B12 Proposed Zoning



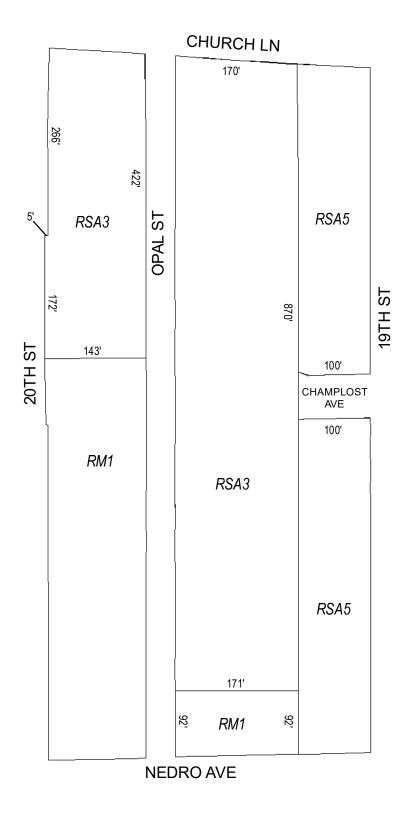
Zoning Districts

CMX-1, Commercial Mixed-Use

RM-1, Residential Multi-Family; RSA-5, Single-Family Attached



Map B13 Proposed Zoning

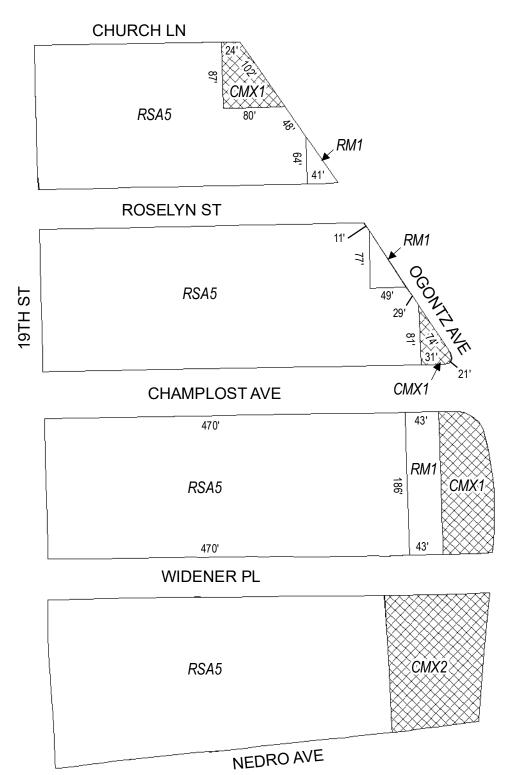


Zoning Districts

RM-1, Residential Multi-Family; RSA-3/RSA-5 Single-Family Attached



Map B14 Proposed Zoning



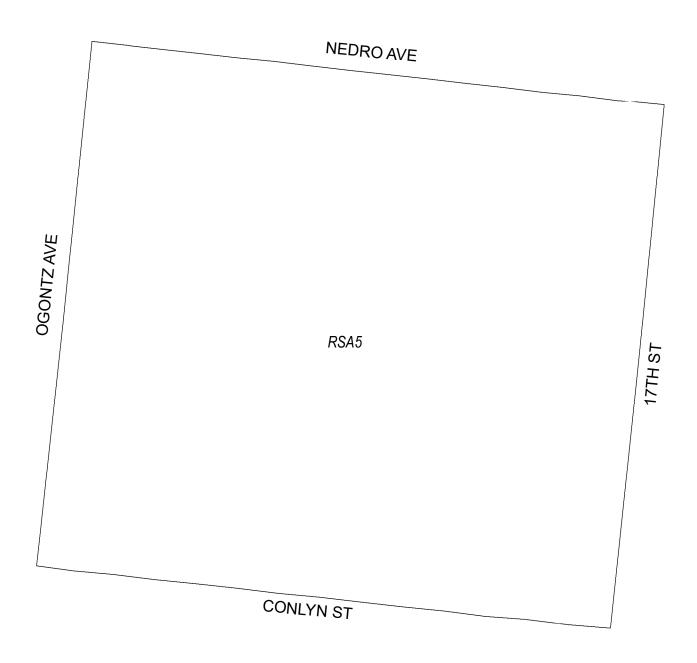
Zoning Districts

CMX-1/CMX-2, Commercial Mixed-Use

RM-1, Residential Multi-Family; RSA-5, Residential Single-Family Attached



Map B15 Proposed Zoning

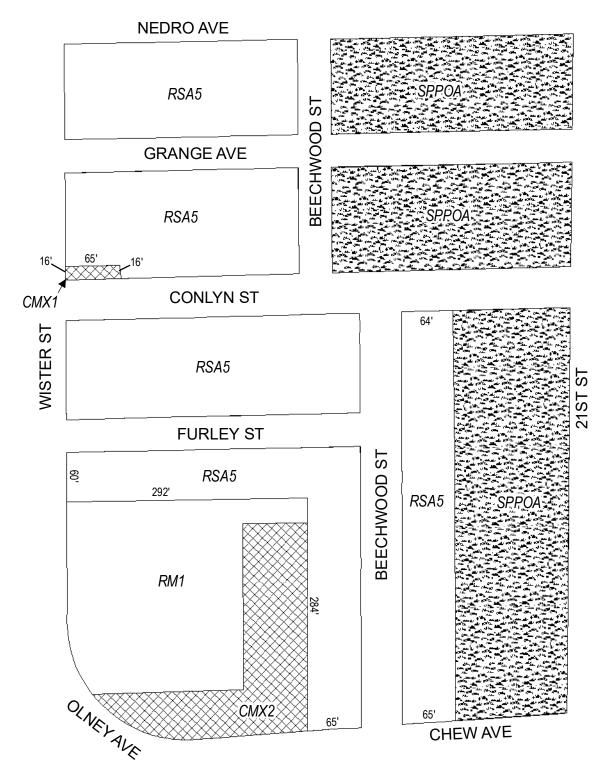


Zoning Districts

RSA-5, Residential Single-Family Attached



Map B16 Proposed Zoning

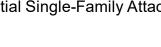


Zoning Districts

CMX-1/CMX-2, Commercial Mixed-Use

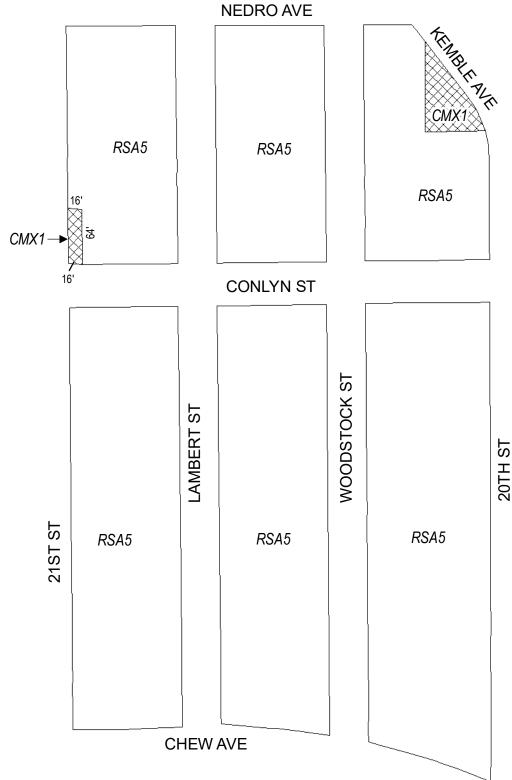
RM-1, Residential Multi-Family; RSA-5, Residential Single-Family Attached

SP-PO-A, Parks & Open Space





Map B17 Proposed Zoning



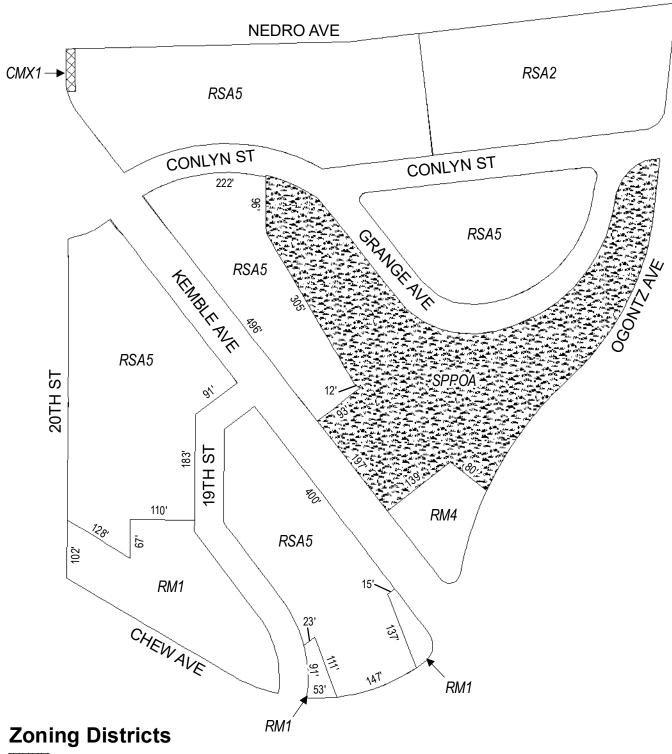


CMX-1, Commercial Mixed-Use

RSA-5, Residential Single-Family Attached



Map B18 Proposed Zoning



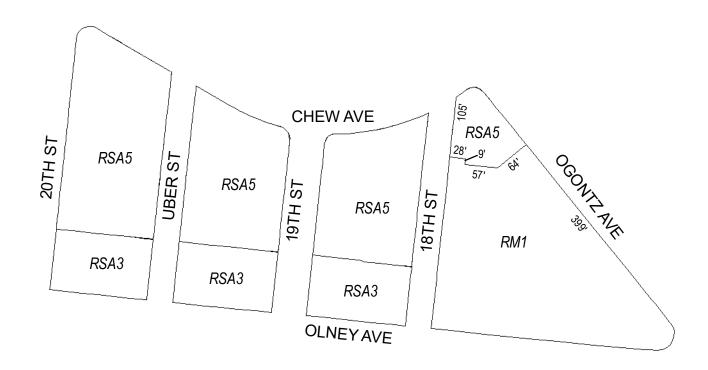
CMX-1, Commercial Mixed-Use

RM-1/RM-4, Residential Multi-Family; RSA-2/RSA-5, Residential Single-Family Attached

SP-PO-A, Parks and Open Space

City of Philadelphia

Map B19 Proposed Zoning

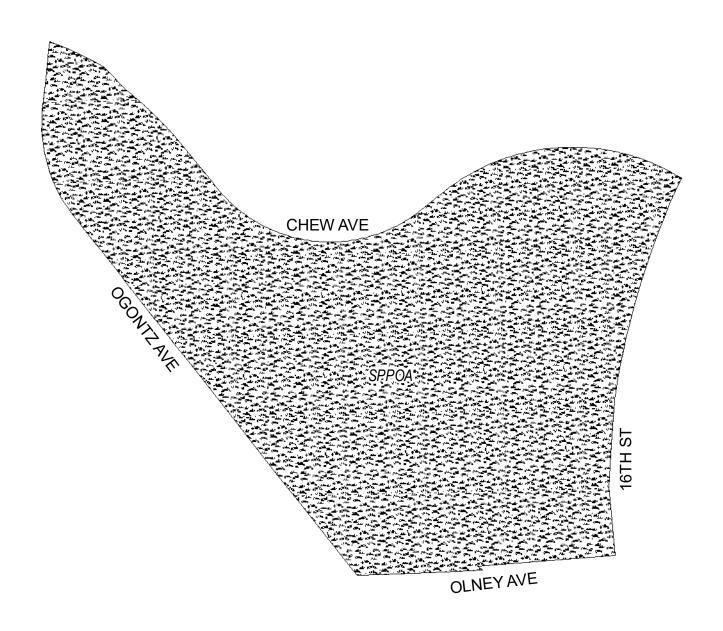


Zoning Districts

RM-1, Residential Multi-Family; RSA-3/RSA-5, Residential Single-Family Attached



Map B20 Proposed Zoning



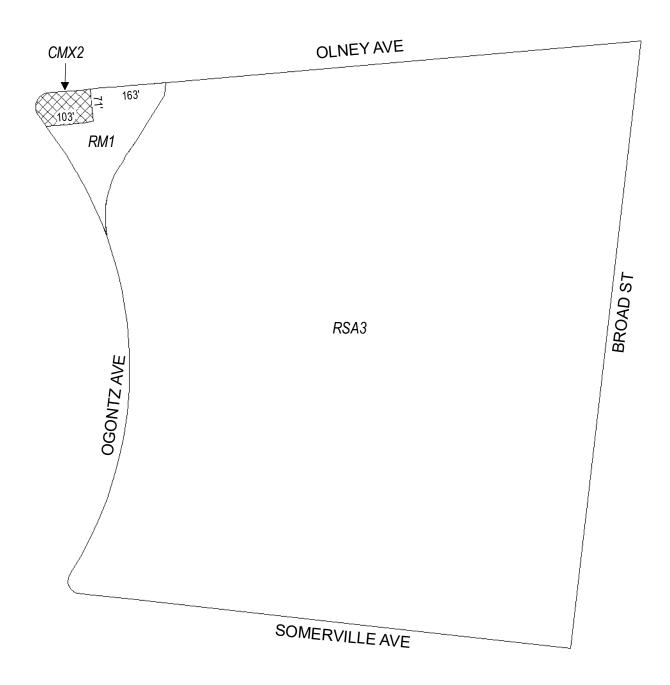
Zoning Districts



SP-PO-A, Parks and Open Space



Map B21 Proposed Zoning



Zoning Districts



RM-1, Residential Multi-Family; RSA-3, Residential Single-Family Attached



Map B22 Proposed Zoning



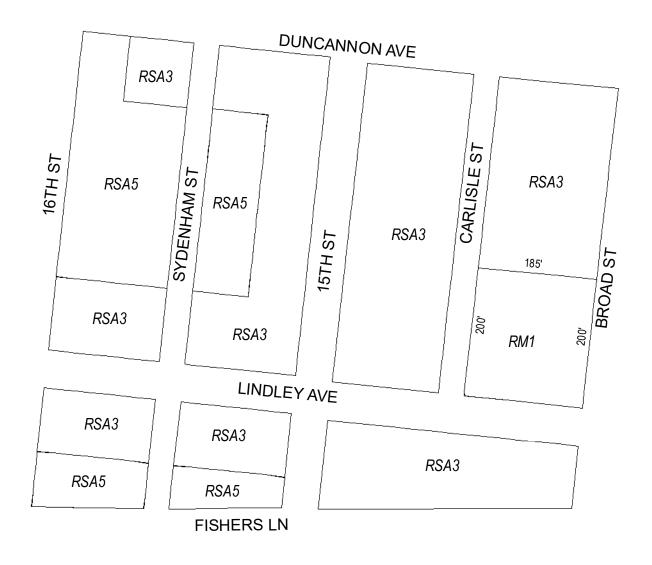
Zoning Districts

CMX-1, Commercial Mixed-Use

RSA-3/RSA-5, Residential Single-Family Attached



Map B23 Proposed Zoning

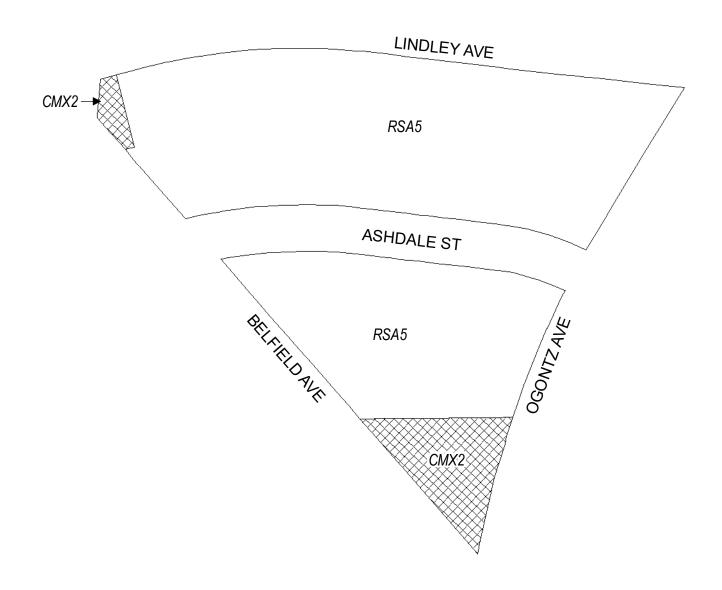


Zoning Districts

RM-1, Residential Multi-Family; RSA-3/RSA-5, Residential Single-Family Attached



Map B24 Proposed Zoning



Zoning Districts

CMX-2, Commercial Mixed-Use

RSA-5, Residential Single-Family Attached



City of Philadelphia

BILL NO. 190016 continued

Certified Copy

CERTIFICATION: This is a true and correct copy of the original Bill, Passed by the City Council on March 7, 2019. The Bill was Signed by the Mayor on March 19, 2019.

Michael A. Decker

Michael A. Decker

Chief Clerk of the City Council