

City Council Chief Clerk's Office 402 City Hall Philadelphia, PA 19107

Introduced September 19, 2019

Councilmember Bass

Referred to the Committee on Rules

AN ORDINANCE

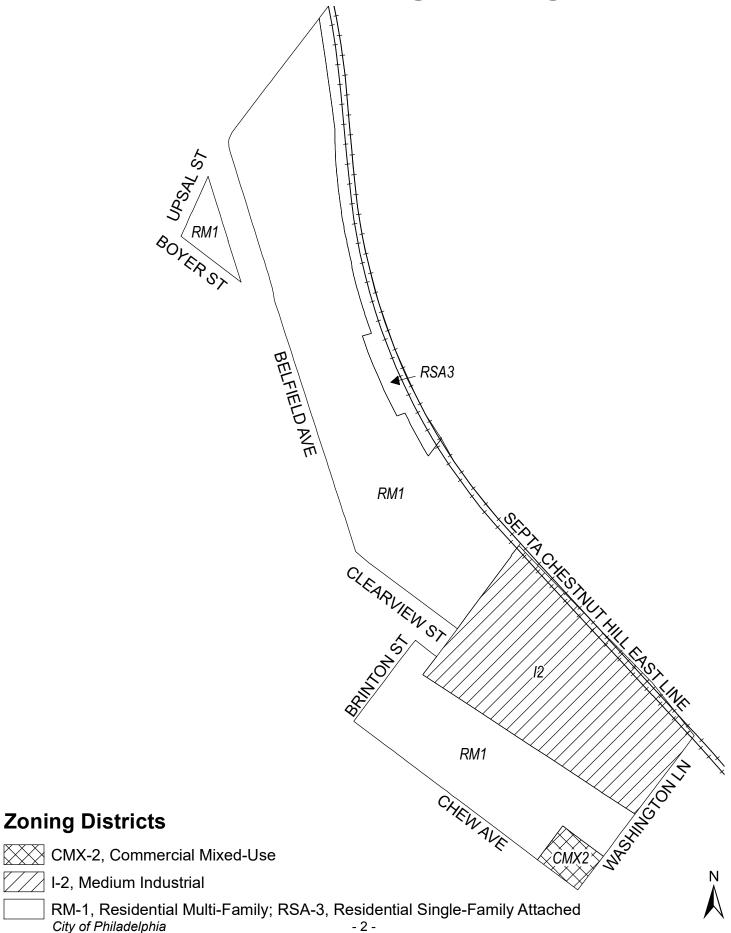
To amend the Philadelphia Zoning Maps by changing the zoning designations of certain areas of land located within an area bounded by Upsal Street, Ardleigh Street, Washington Lane, the SEPTA Chestnut Hill East Railroad Right-of-Way, Chew Avenue, Washington Lane, and Morton Street.

THE COUNCIL OF THE CITY OF PHILADELPHIA HEREBY ORDAINS:

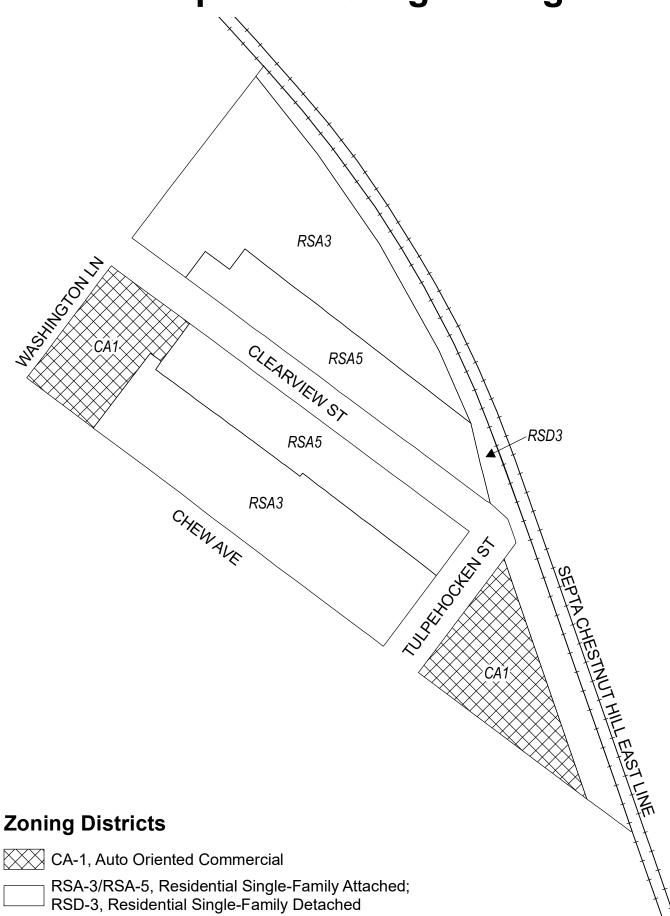
SECTION 1. Pursuant to Section 14-106 of The Philadelphia Code, the Philadelphia Zoning Maps are hereby amended by changing the zoning designations of certain areas of land within an area bounded by Upsal Street, Ardleigh Street, Washington Lane, the SEPTA Chestnut Hill East Railroad Right-of-Way, Chew Avenue, Washington Lane, and Morton Street from the existing zoning designations indicated on Maps "A1," "A2," "A3," "A4," "A5," "A6," "A7," and "A8," set forth below to the zoning designations indicated on Maps "B1," "B2," "B3," "B4," "B5," "B6," "B7," and "B8," set forth below.

SECTION 2. This Ordinance shall become effective immediately.

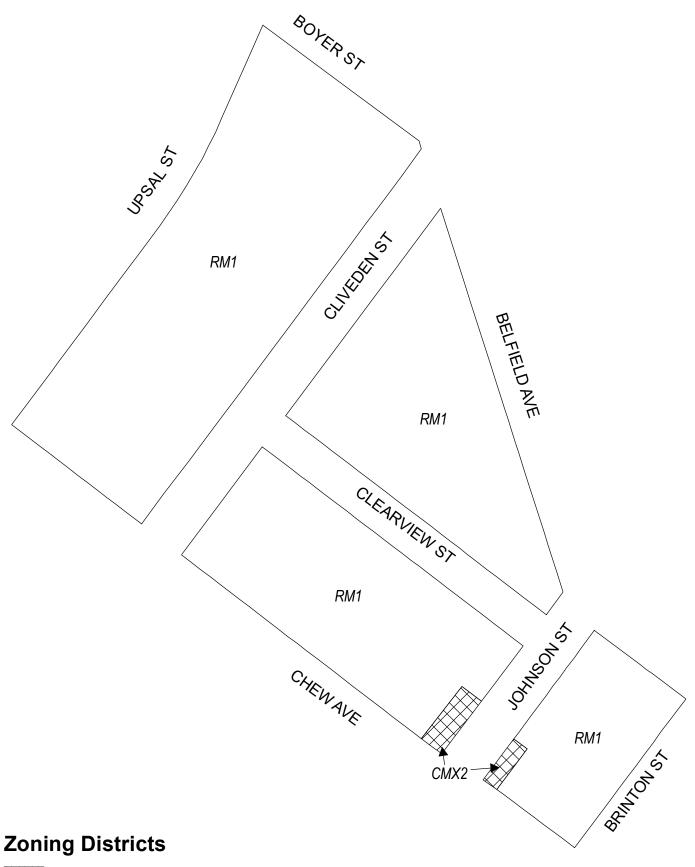
Map A1 Existing Zoning



Map A2 Existing Zoning

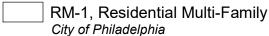


Map A3 Existing Zoning



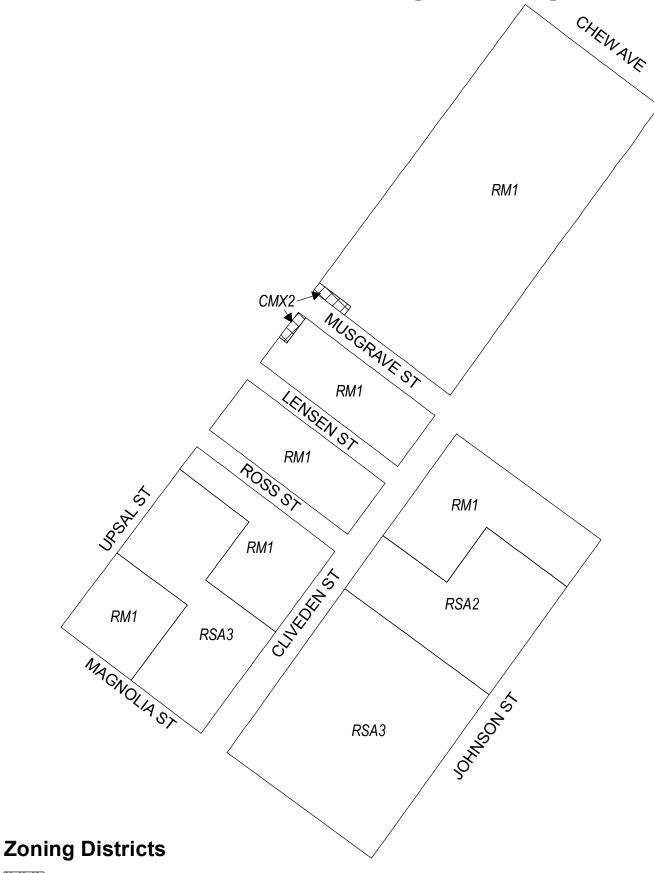


CMX-2, Commercial Mixed-Use



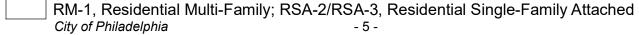


Map A4 Existing Zoning



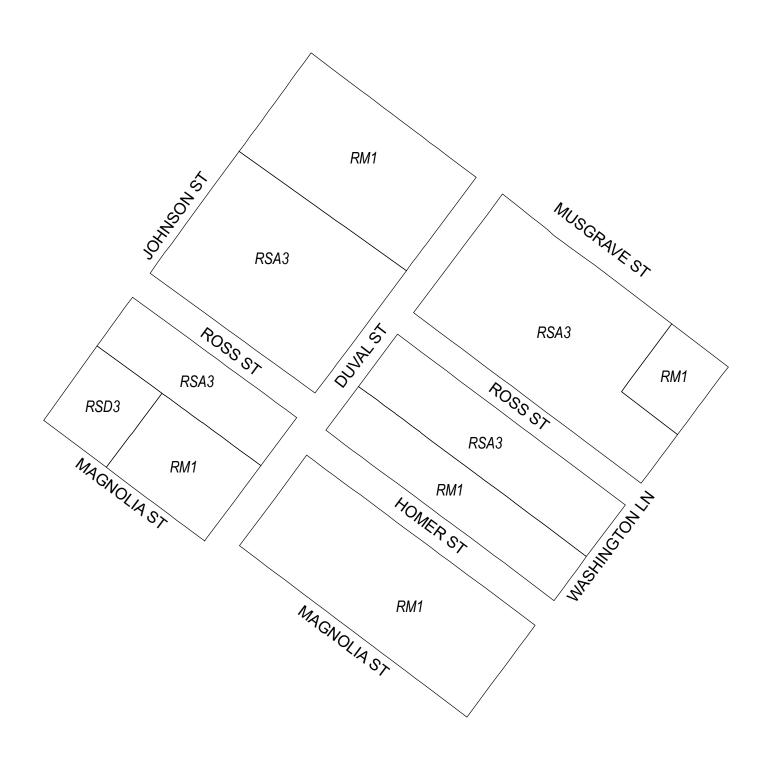


CMX-2, Commercial Mixed-Use





Map A5 Existing Zoning



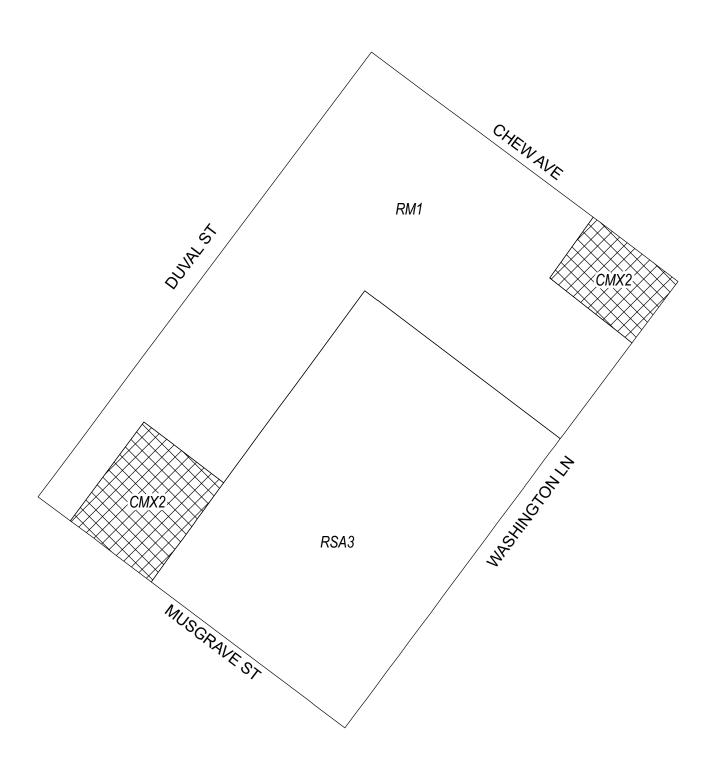
Zoning Districts

RM-1, Residential Multi-Family; RSA-3, Residential Single-Family Attached; RSD-3, Residential Single-Family Detached

City of Philadelphia - 6 -

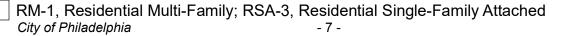


Map A6 Existing Zoning



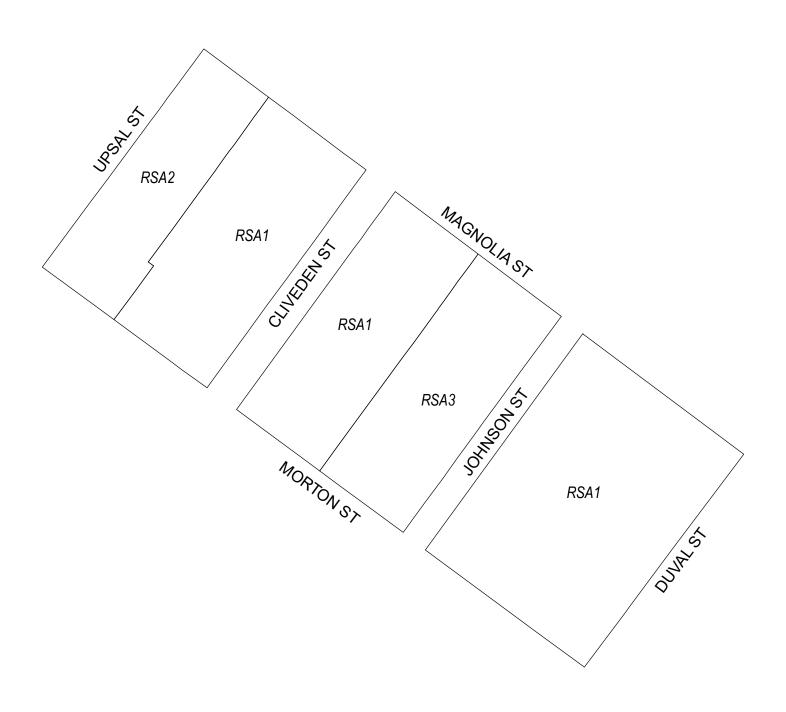
Zoning Districts







Map A7 Existing Zoning

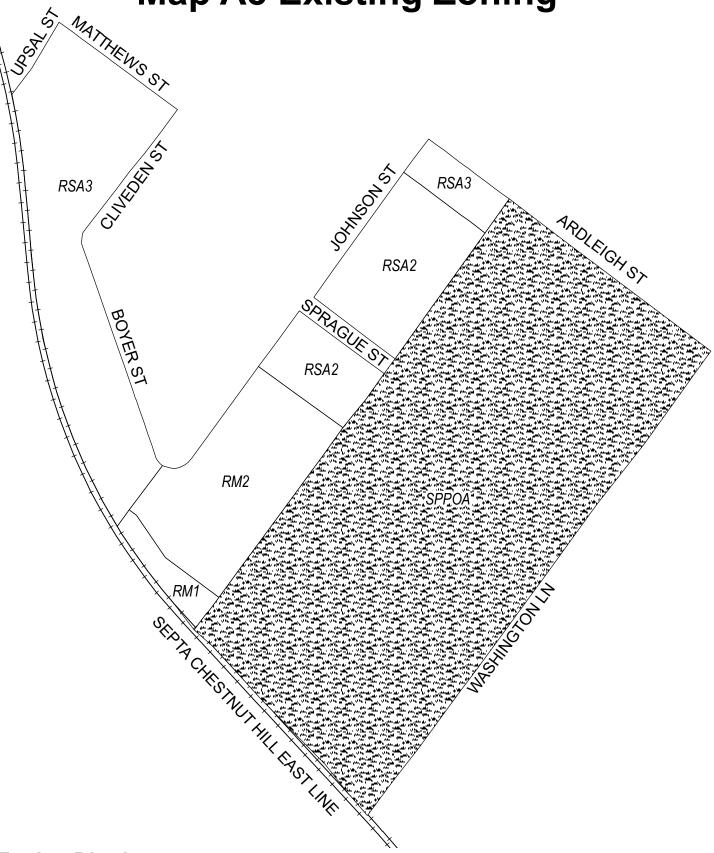


Zoning Districts





Map A8 Existing Zoning



Zoning Districts

RM-1/RM-2, Residential Multi-Family; RSA-2/RSA-3, Residential Single-Family Attached

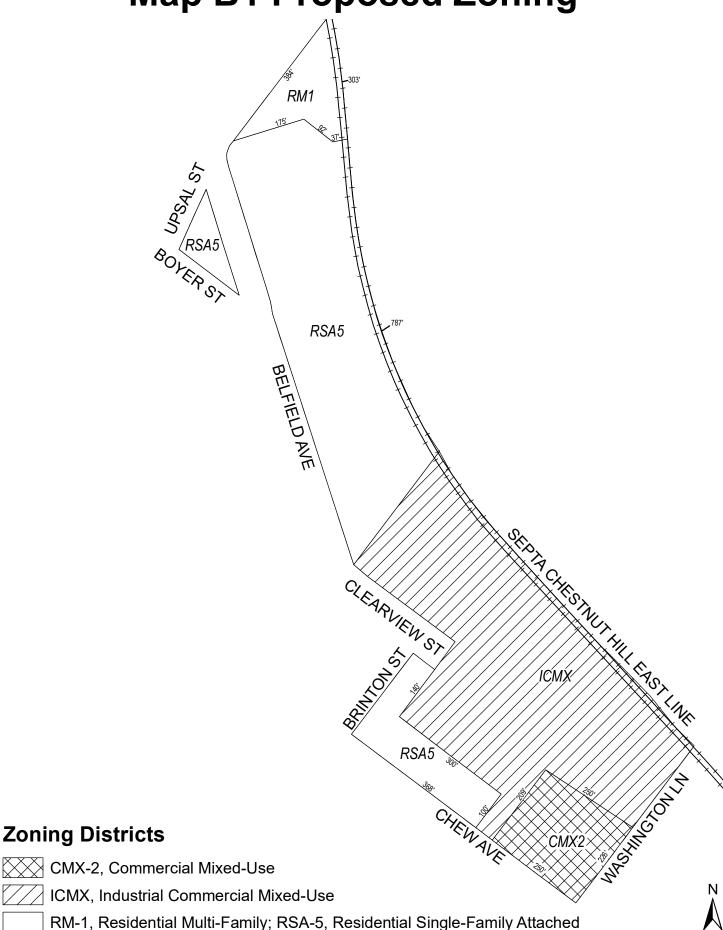


SP-PO-A, Parks and Open Space City of Philadelphia



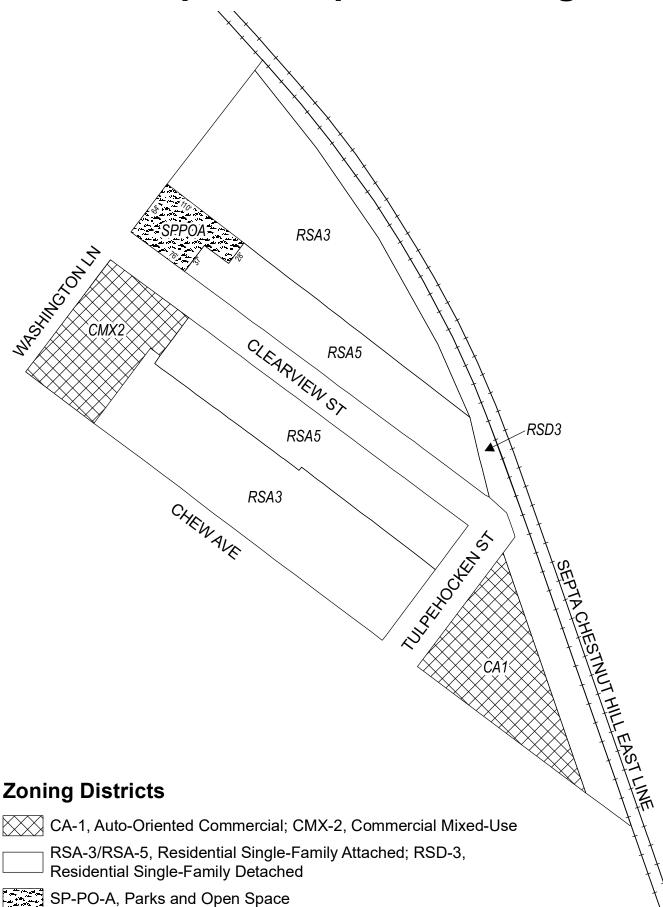
City of Philadelphia

Map B1 Proposed Zoning

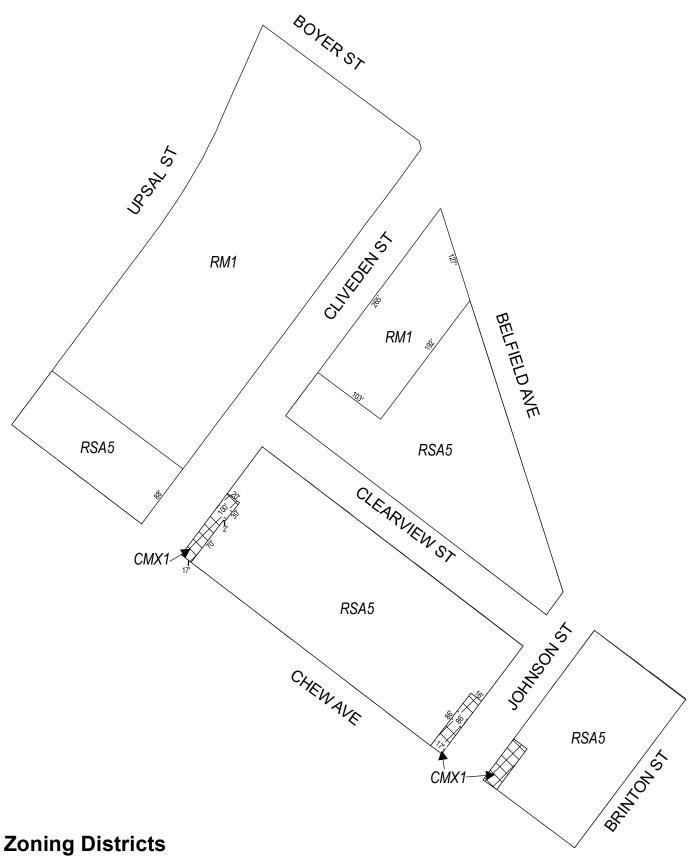


- 10 -

Map B2 Proposed Zoning



Map B3 Proposed Zoning



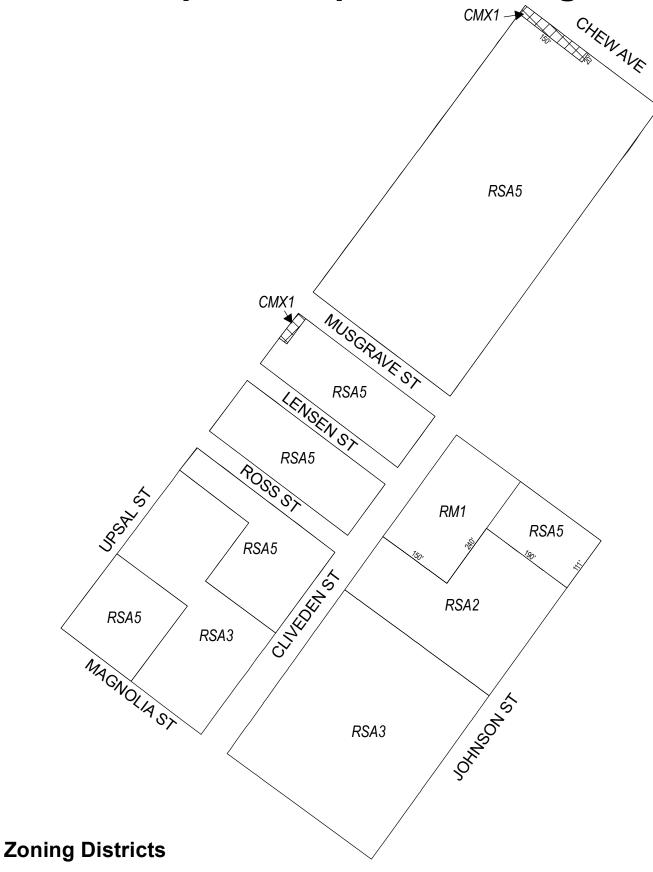


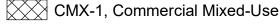
CMX-1, Commercial Mixed-Use





Map B4 Proposed Zoning

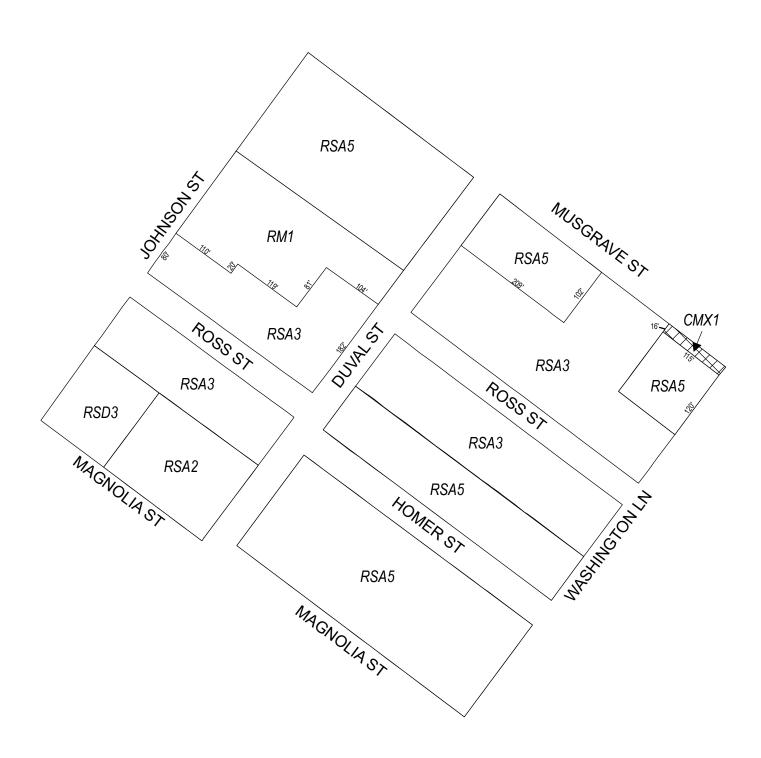




RM-1, Residential Multi-Family; RSA-2/RSA-3/RSA-5, Residential Single-Family Attached *city of Philadelphia* - 13 -



Map B5 Proposed Zoning



Zoning Districts

CMX-1, Commercial Mixed-Use

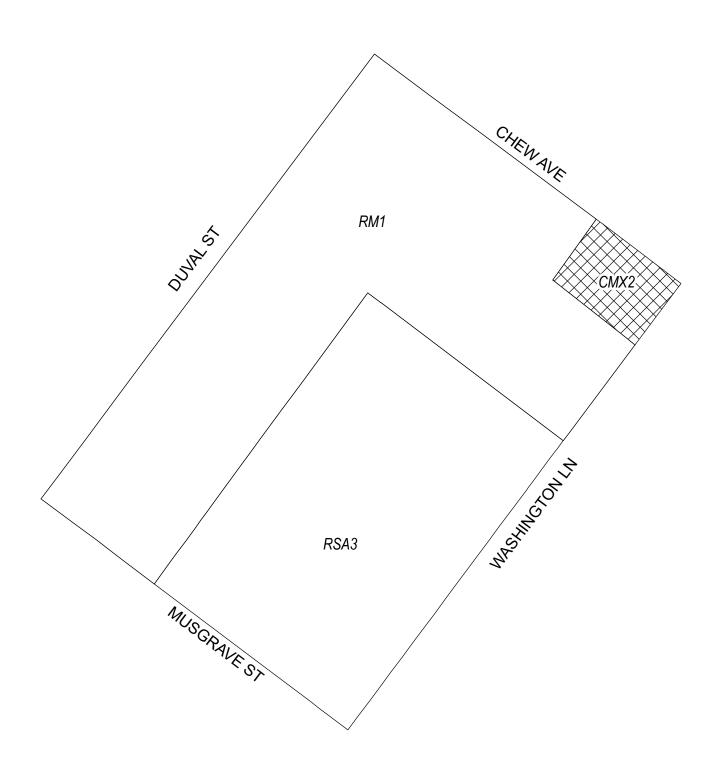
RM-1, Residential Multi-Family; RSA-2/RSA-3/RSA-5, Residential Single-Family Attached; RSD-3, Residential Single-Family Detached

City of Philadelphia

- 14 -



Map B6 Proposed Zoning



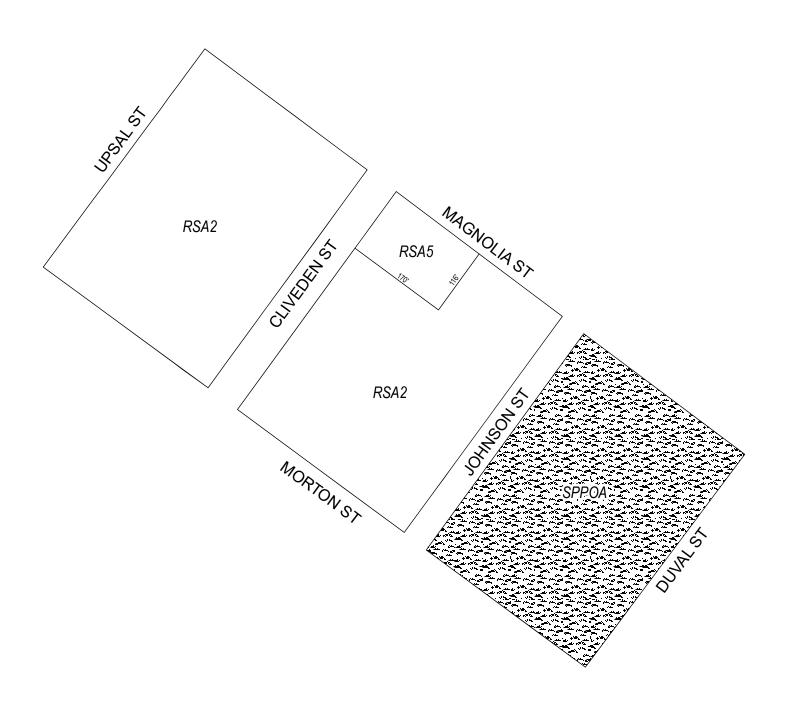
Zoning Districts

CMX-2, Commercial Mixed-Use

RM-1, Residential Multi-Family; RSA-3, Residential Single-Family Attached
City of Philadelphia - 15 -



Map B7 Proposed Zoning



Zoning Districts

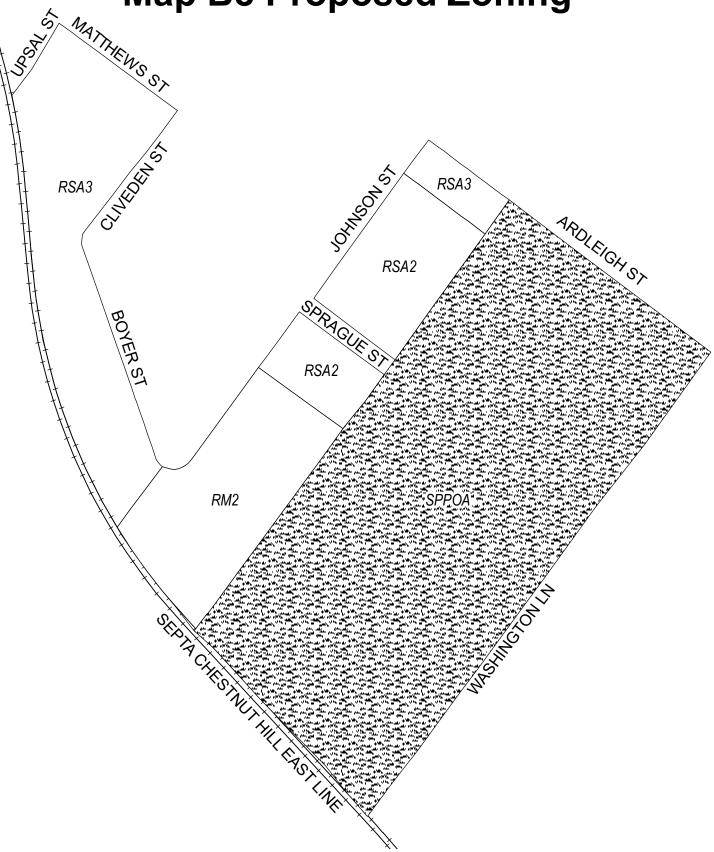
RSA-2/RSA-5, Residential Single-Family Attached



SP-PO-A, Parks and Open Space City of Philadelphia



Map B8 Proposed Zoning



Zoning Districts

RM-2, Residential Multi-Family; RSA-2/RSA-3, Residential Single-Family Attached



SP-PO-A, Parks and Open Space City of Philadelphia



BILL NO. 190718 continued	