

City of Philadelphia

City Council Chief Clerk's Office 402 City Hall Philadelphia, PA 19107

BILL NO. 190889

Introduced November 14, 2019

Councilmember Blackwell

Referred to the Committee on Rules

AN ORDINANCE

To amend the Philadelphia Zoning Maps by changing the zoning designations of certain areas of land located within an area bounded by Spring Garden Street, Lancaster Avenue, 38th Street, Hamilton Street, and 31st Street.

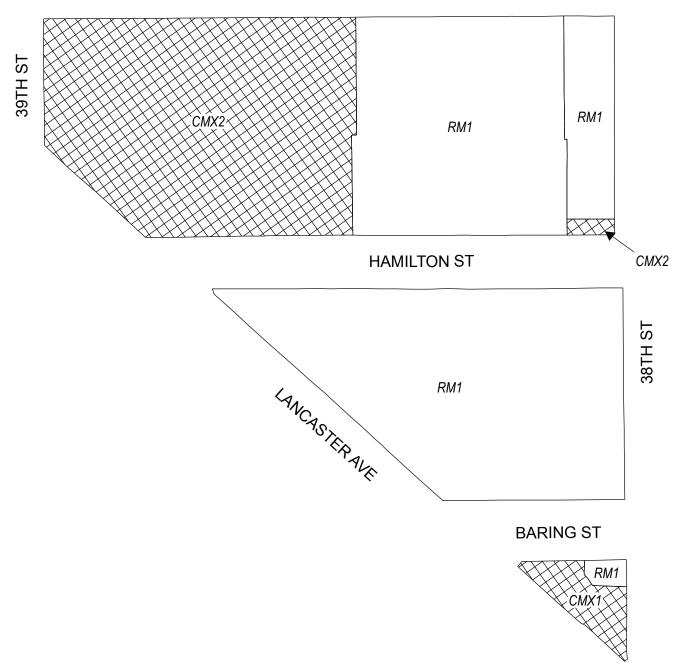
THE COUNCIL OF THE CITY OF PHILADELPHIA HEREBY ORDAINS:

SECTION 1. Pursuant to Section 14-106 of The Philadelphia Code, the Philadelphia Zoning Maps are hereby amended by changing the zoning designations of certain areas of land within an area bounded by Spring Garden Street, Lancaster Avenue, 38th Street, Hamilton Street, and 31st Street from the existing zoning designations indicated on Maps "A1," "A2," and "A3," set forth below, to the zoning designations indicated on Maps "B1," "B2," and "B3," set forth below.

SECTION 2. This Ordinance shall become effective immediately.

BILL NO. 190889 continued City of Philadelphia Map A1 Existing Zoning

SPRING GARDEN ST



Zoning Districts

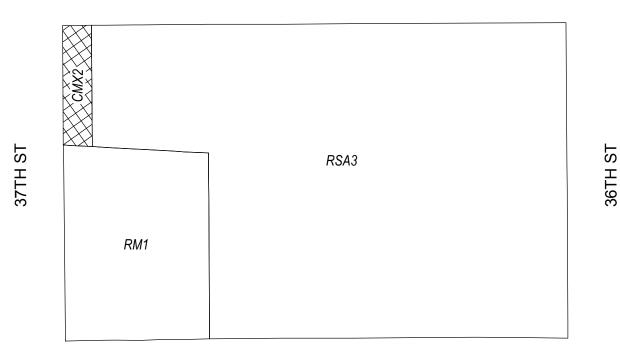
CMX-1/CMX-2, Commercial Mixed-Use

RM-1, Residential Multi-Family *City of Philadelphia*



BILL NO. 190889 continued City of Philadelphia Map A2 Existing Zoning

SPRING GARDEN ST



HAMILTON ST

Zoning Districts

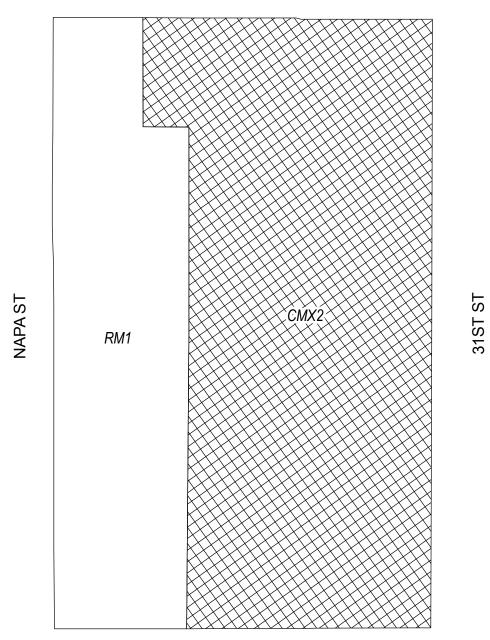
CMX-2, Commercial Mixed-Use

RM-1, Residential Multi-Family; RSA-3, Residential Single-Family *City of Philadelphia* - 3 -

N

BILL NO. 190889 continued City of Philadelphia Map A3 Existing Zoning

SPRING GARDEN ST



HAMILTON ST

Zoning Districts

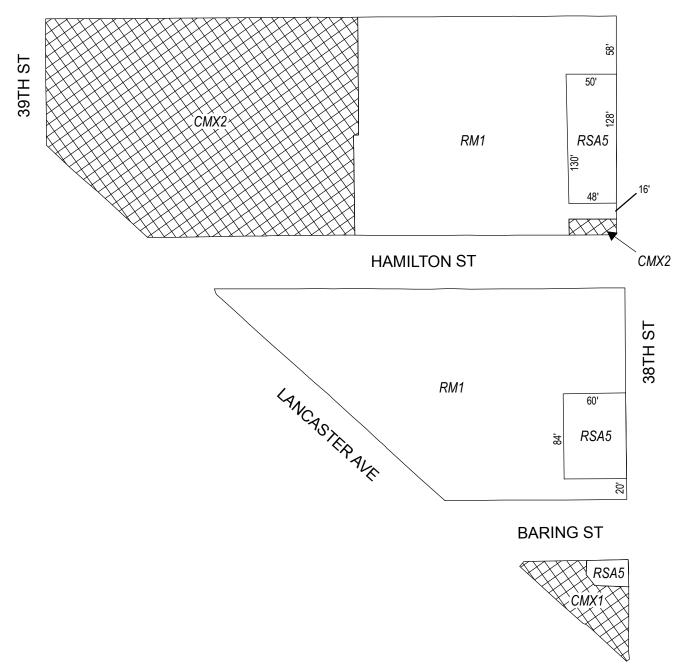
CMX-2, Commercial Mixed-Use

RM-1, Residential Multi-Family *City of Philadelphia*



BILL NO. 190889 continued City of Philadelphia Map B1 Proposed Zoning

SPRING GARDEN ST



Zoning Districts

CMX-1/CMX-2, Commercial Mixed-Use RM-1, Residential Multi-Family; RSA-5, Residential Single-Family *City of Philadelphia* - 5 -

BILL NO. 190889 continued City of Philadelphia Map B2 Proposed Zoning

SPRING GARDEN ST



HAMILTON ST

Zoning Districts

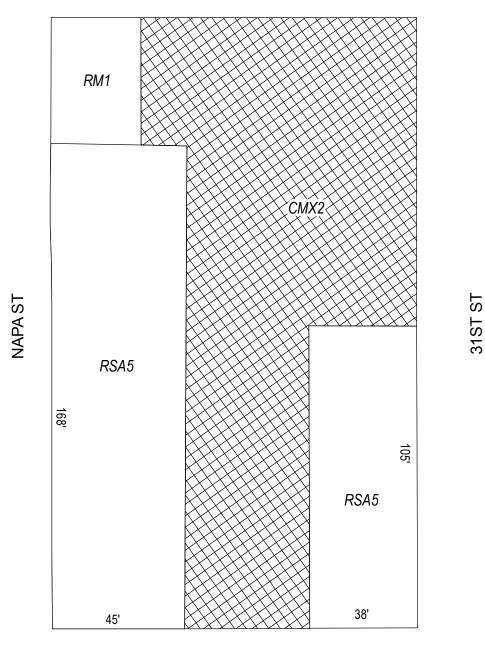
CMX-2, Commercial Mixed-Use

RSA-3/RSA-5, Residential Single-Family *City of Philadelphia* - 6 -



BILL NO. 190889 continued City of Philadelphia Map B3 Proposed Zoning

SPRING GARDEN ST



HAMILTON ST

Zoning Districts

CMX-2, Commercial Mixed-Use

RM-1, Residential Multi-Family; RSA-5, Residential Single-Family *City of Philadelphia* - 7 -

N

City of Philadelphia

BILL NO. 190889 continued