

City of Philadelphia

City Council Chief Clerk's Office 402 City Hall Philadelphia, PA 19107

Introduced November 14, 2019

Councilmember Blackwell

Referred to the
Committee on Rules

AN ORDINANCE

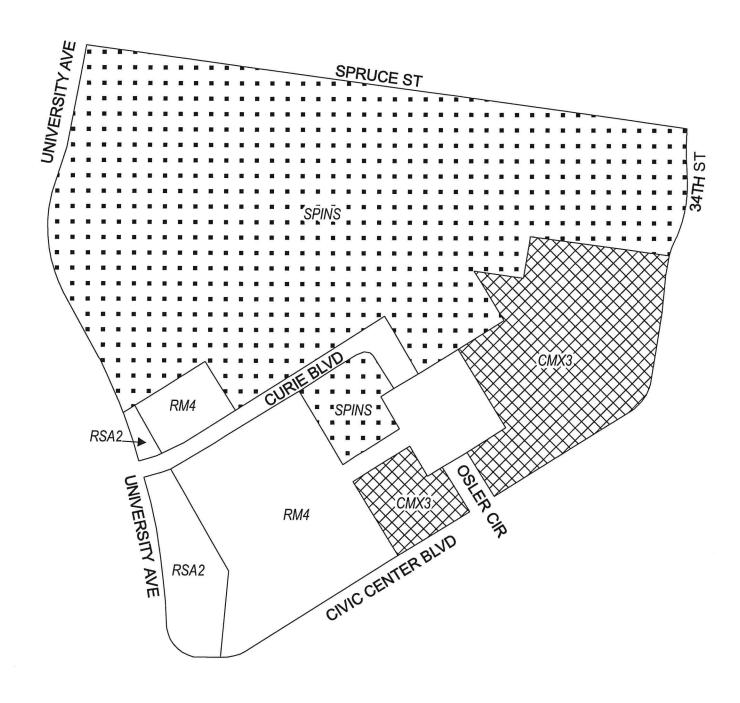
To amend the Philadelphia Zoning Maps by changing the zoning designations of certain areas of land located within an area bounded by Spruce Street, 34th Street, Civic Center Boulevard, and University Avenue.

THE COUNCIL OF THE CITY OF PHILADELPHIA HEREBY ORDAINS:

SECTION 1. Pursuant to Section 14-106 of The Philadelphia Code, the Philadelphia Zoning Maps are hereby amended by changing the zoning designations of certain areas of land within an area bounded by Spruce Street, 34th Street, Civic Center Boulevard, and University Avenue from the existing zoning designations indicated on Map "A," set forth below, to the zoning designations indicated on Map "B," set forth below.

SECTION 2. This Ordinance shall become effective immediately.

Map A Existing Zoning



Zoning Districts

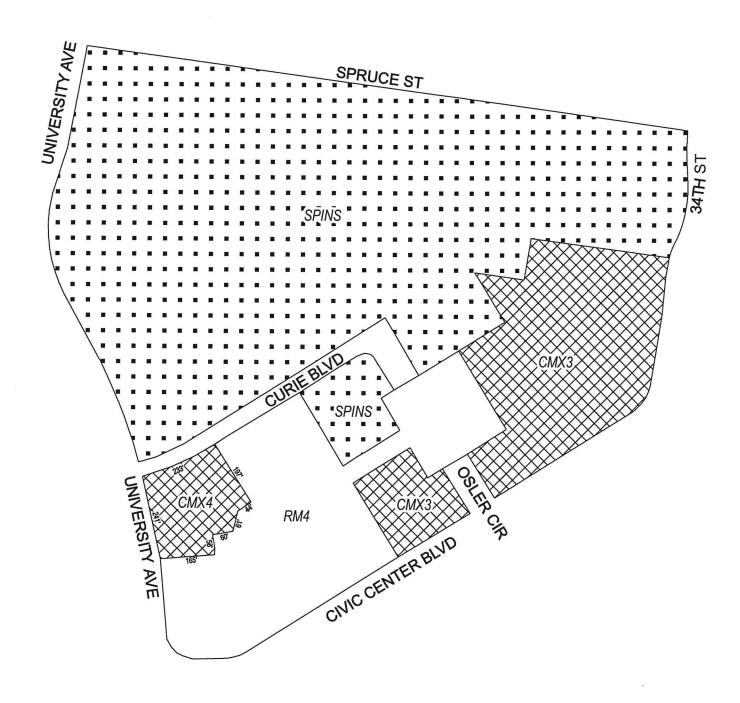
CMX-3, Commercial Mixed-Use

RM-4, Residential Multi-Family; RSA-2, Residential Single-Family Attached

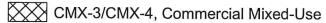
■ ■ SP-INS, Institutional



Map B Proposed Zoning



Zoning Districts



RM-4, Residential Multi-Family

SP-INS, Institutional



City of Philadelphia

| BILL NO. | 190891 continued | |
|----------|------------------|--|
| | | |
| | | |
| | | |
| | | |
| | | |
| | | |
| | | |
| | | |
| | | |
| | | |
| | | |
| | | |
| | | |
| | | |
| | | |
| | | |