

City Council Chief Clerk's Office 402 City Hall Philadelphia, PA 19107

Introduced November 14, 2019

Councilmember Blackwell

Referred to the
Committee on Rules

AN ORDINANCE

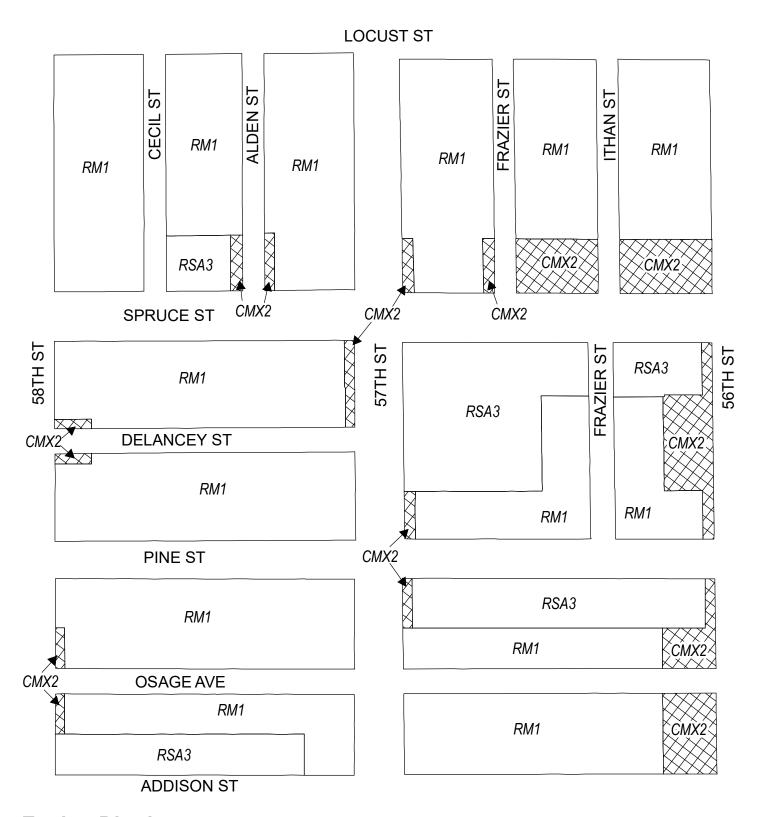
To amend the Philadelphia Zoning Maps by changing the zoning designations of certain areas of land located within an area bounded by Locust Street, 49th Street, Baltimore Avenue, and 58th Street.

THE COUNCIL OF THE CITY OF PHILADELPHIA HEREBY ORDAINS:

SECTION 1. Pursuant to Section 14-106 of The Philadelphia Code, the Philadelphia Zoning Maps are hereby amended by changing the zoning designations of certain areas of land within an area bounded by Locust Street, 49th Street, Baltimore Avenue, and 58th Street, from the existing zoning designations indicated on Maps "A1," "A2," "A3," "A4," "A5," "A6," "A7," "A8," and "A9," set forth below, to the zoning designations indicated on Maps "B1," "B2," "B3," "B4," "B5," "B6," "B7," "B8," and "B9," set forth below.

SECTION 2. This Ordinance shall become effective immediately.

Map A1 Existing Zoning



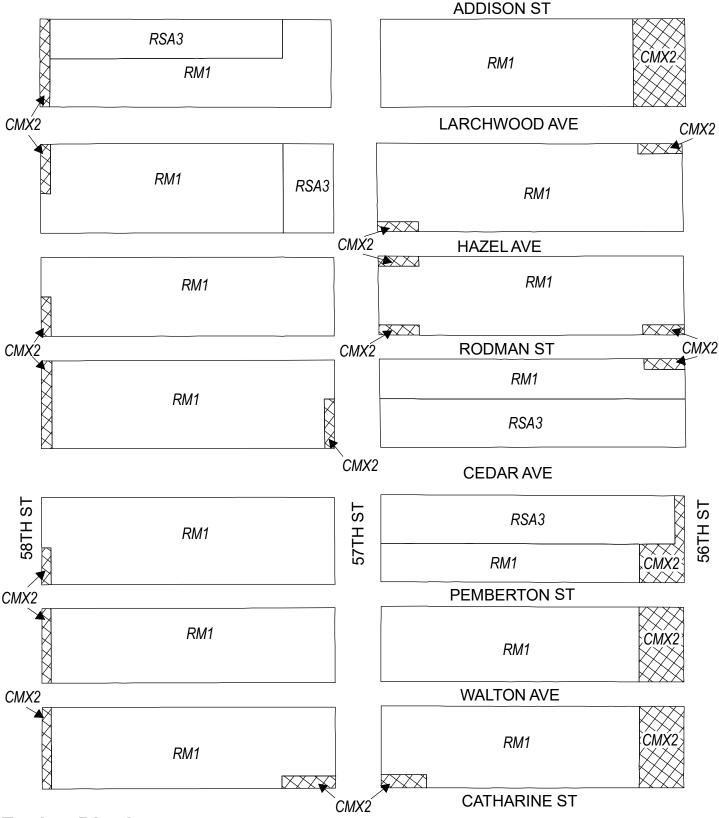
Zoning Districts

CMX-2, Commercial Mixed-Use

RM-1, Residential Multi-Family; RSA-3, Residential Single-Family Attached *City of Philadelphia* - 2 -



Map A2 Existing Zoning



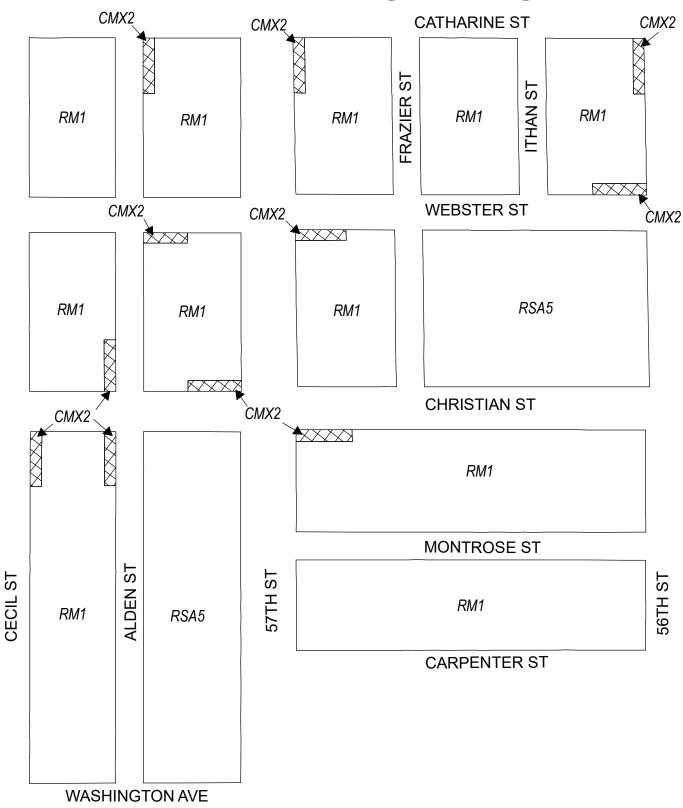
Zoning Districts

CMX-2, Commercial Mixed-Use

RM-1, Residential Multi-Family; RSA-3, Residential Single-Family Attached *City of Philadelphia* - 3 -



Map A3 Existing Zoning



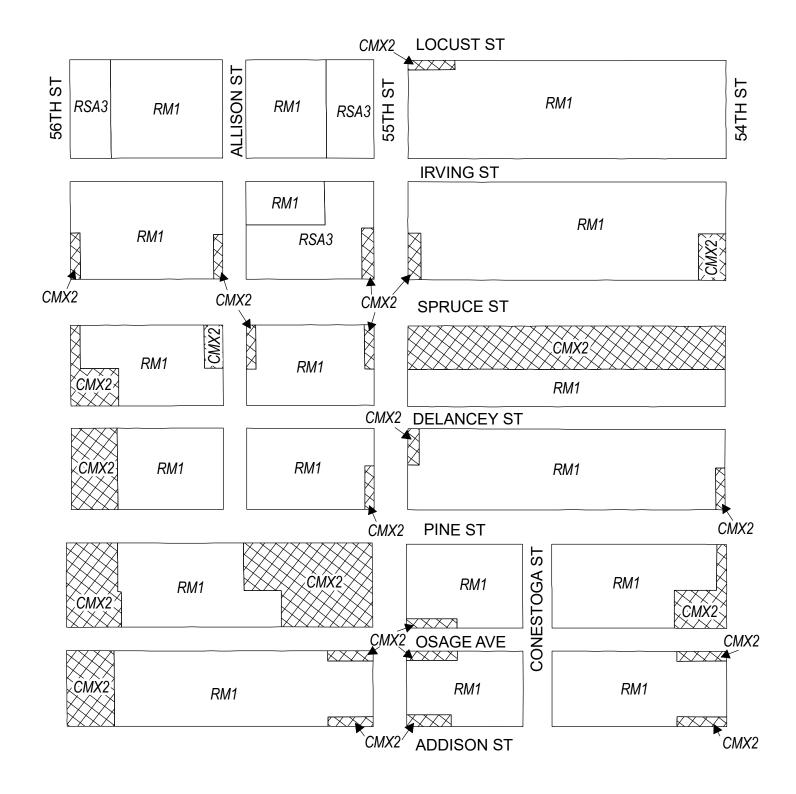
Zoning Districts

CMX-2, Commercial Mixed-Use

RM-1, Residential Multi-Family; RSA-5, Residential Single-Family Attached City of Philadelphia - 4 -



Map A4 Existing Zoning



Zoning Districts

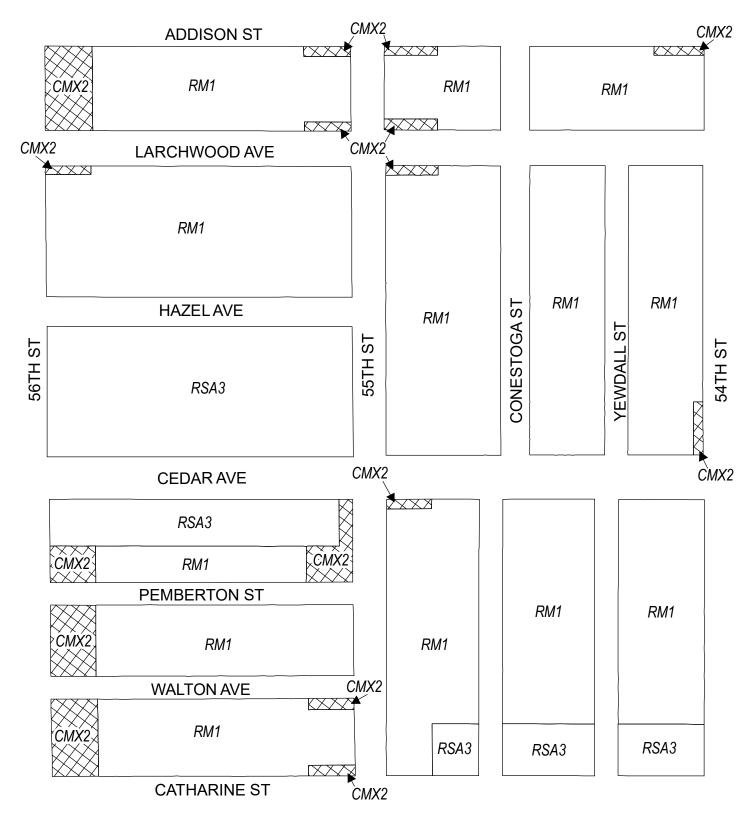
CMX-2, Commercial Mixed-Use

RM-1, Residential Multi-Family; RSA-3, Residential Single-Family Attached

City of Philadelphia - 5 -



Map A5 Existing Zoning



Zoning Districts

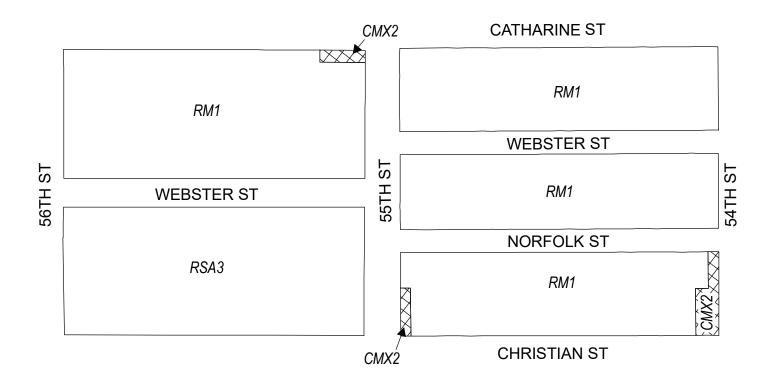
CMX-2, Commercial Mixed-Use

RM-1, Residential Multi-Family; RSA-3, Residential Single-Family Attached

City of Philadelphia - 6 -



Map A6 Existing Zoning



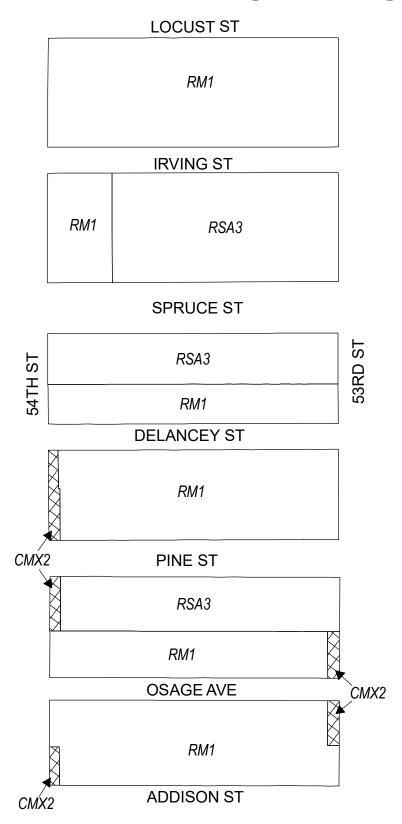
Zoning Districts

CMX-2, Commercial Mixed-Use



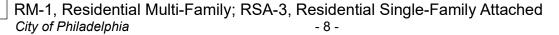


Map A7 Existing Zoning



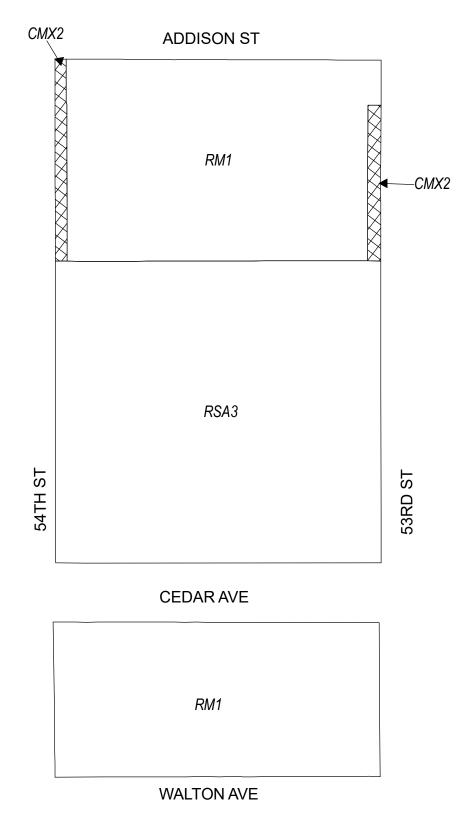
Zoning Districts







Map A8 Existing Zoning



Zoning Districts

CMX-2, Commercial Mixed-Use

RM-1, Residential Multi-Family; RSA-3, Residential Single-Family Attached *city of Philadelphia*

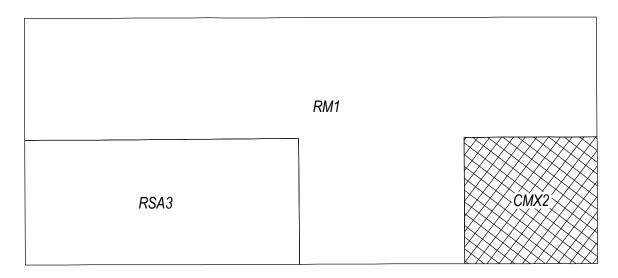


Map A9 Existing Zoning

CEDAR AVE

RSA3
RM1

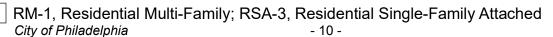
WALTON AVE



CATHARINE ST

Zoning Districts

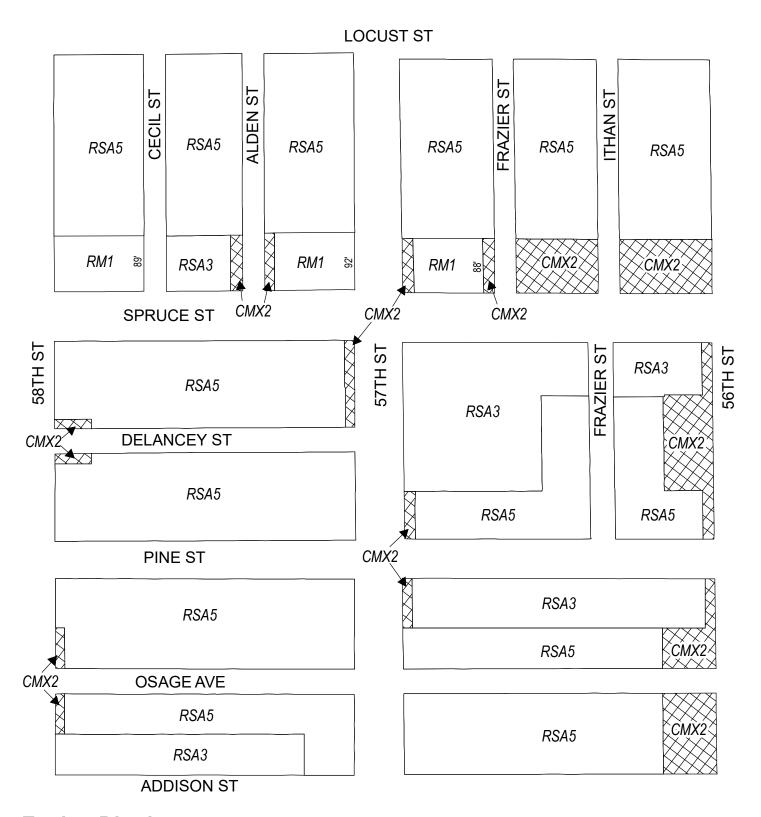
CMX-2, Commercial Mixed-Use





49TH ST

Map B1 Proposed Zoning



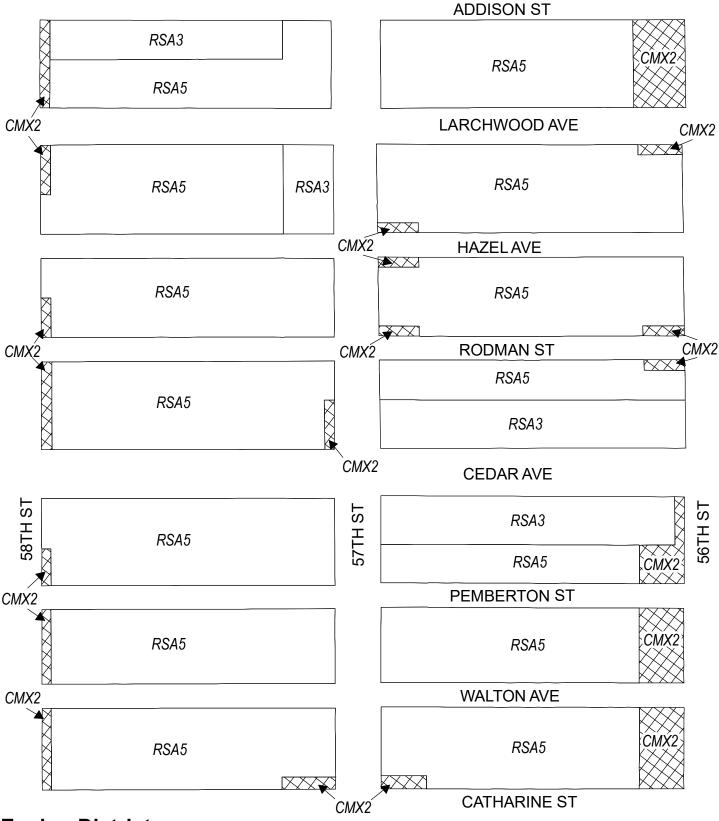
Zoning Districts

CMX-2, Commercial Mixed-Use

RM-1, Residential Multi-Family; RSA-3/RSA-5, Residential Single-Family Attached City of Philadelphia - 11 -



Map B2 Proposed Zoning



Zoning Districts

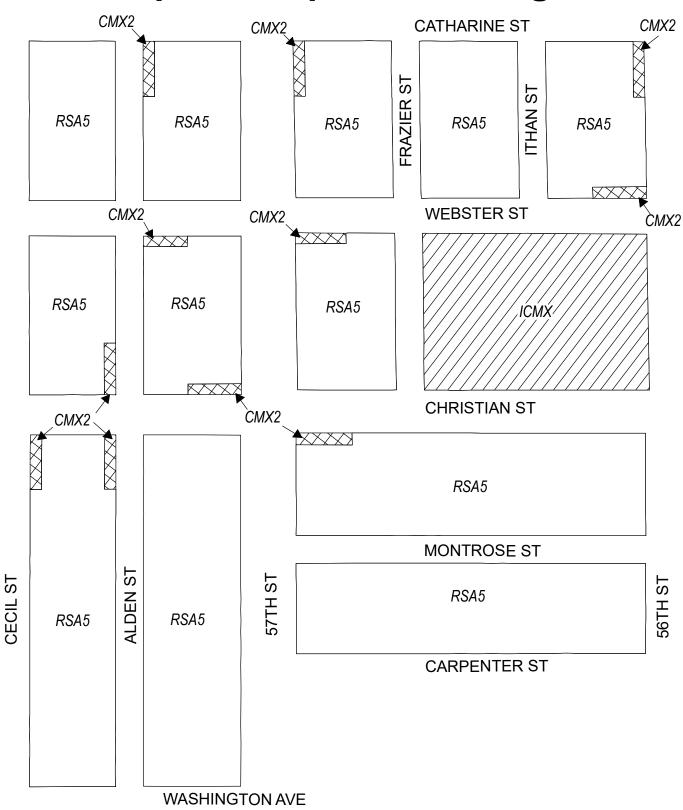
CMX-2, Commercial Mixed-Use

RSA-3/RSA-5, Residential Single-Family Attached

City of Philadelphia - 12 -



Map B3 Proposed Zoning



Zoning Districts

CMX-2, Commercial Mixed-Use

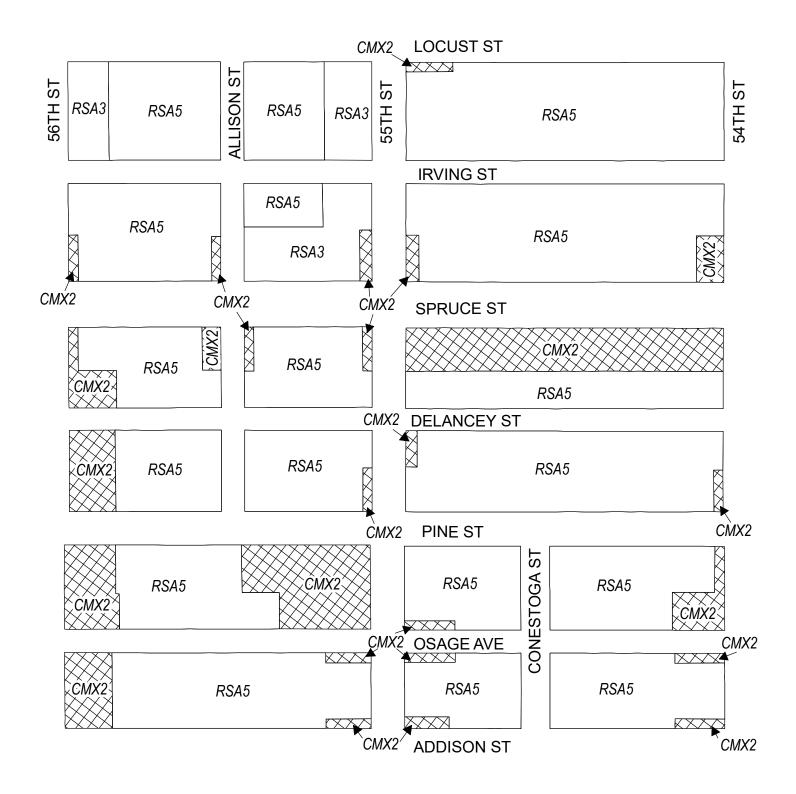
ICMX, Industrial Commercial Mixed-Use

RSA-5, Residential Single-Family Attached

City of Philadelphia - 13 -



Map B4 Proposed Zoning



Zoning Districts

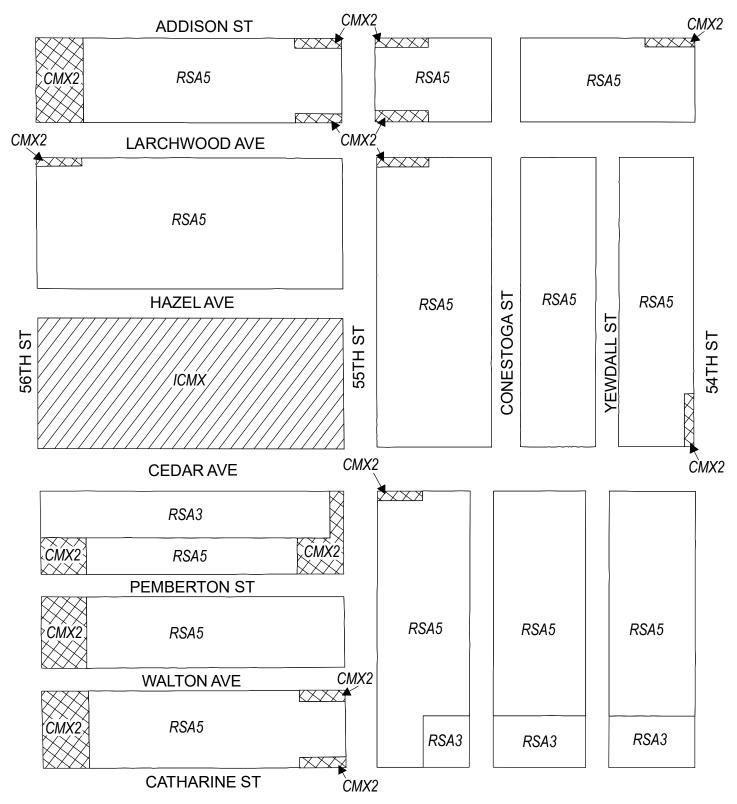
CMX-2, Commercial Mixed-Use

RSA-3/RSA-5, Residential Single-Family Attached

City of Philadelphia - 14 -



Map B5 Proposed Zoning



Zoning Districts

CMX-2, Commercial Mixed-Use

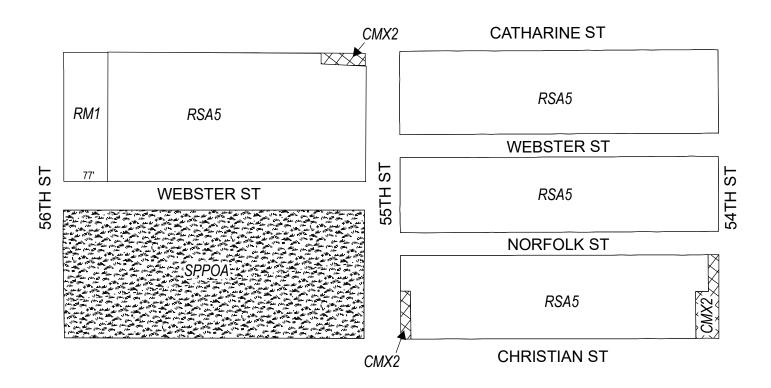
✓ ICMX, Industrial Commercial Mixed-Use

RSA-3/RSA-5, Residential Single-Family Attached

City of Philadelphia - 15 -



Map B6 Proposed Zoning



Zoning Districts

CMX-2, Commercial Mixed-Use

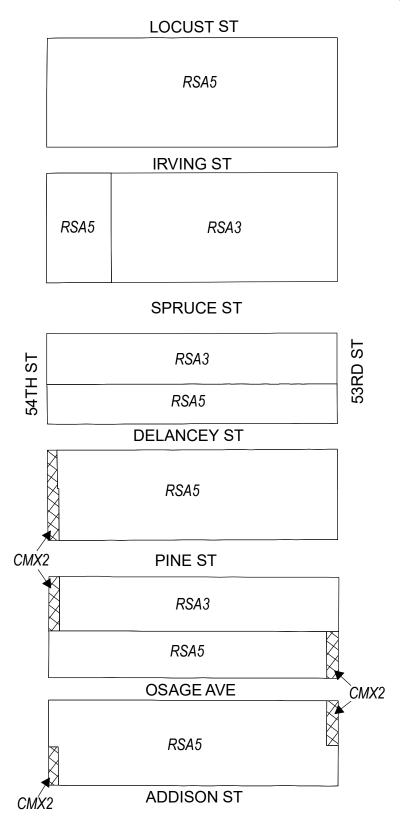
RM-1, Residential Multi-Family-1; RSA-5, Residential Single-Family Attached



SP-PO-A, Parks and Open Space City of Philadelphia

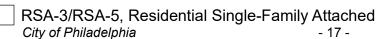


Map B7 Proposed Zoning



Zoning Districts

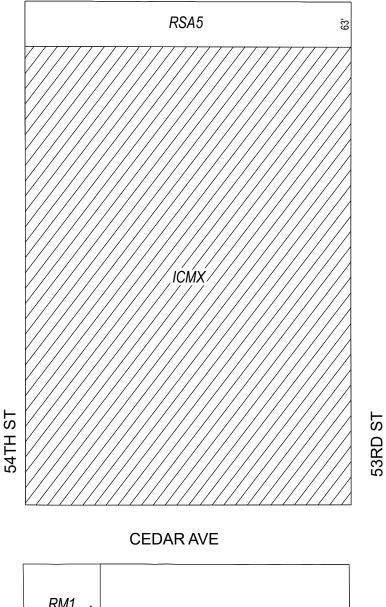






Map B8 Proposed Zoning

ADDISON ST

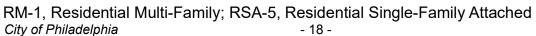




WALTON AVE

Zoning Districts







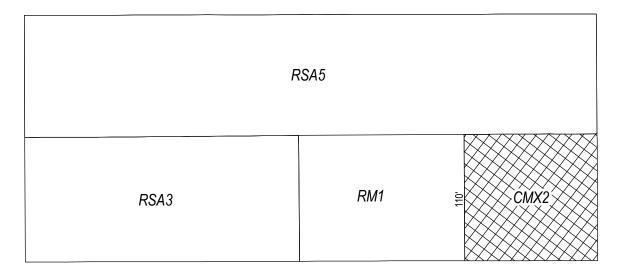
Map B9 Proposed Zoning

CEDAR AVE

RSA3
RSA5

49TH ST

WALTON AVE



CATHARINE ST

Zoning Districts

CMX-2, Commercial Mixed-Use





BILL NO. 190894 continued					