

City Council Chief Clerk's Office 402 City Hall Philadelphia, PA 19107

Introduced November 14, 2019

Councilmember Squilla

Referred to the
Committee on Rules

#### AN ORDINANCE

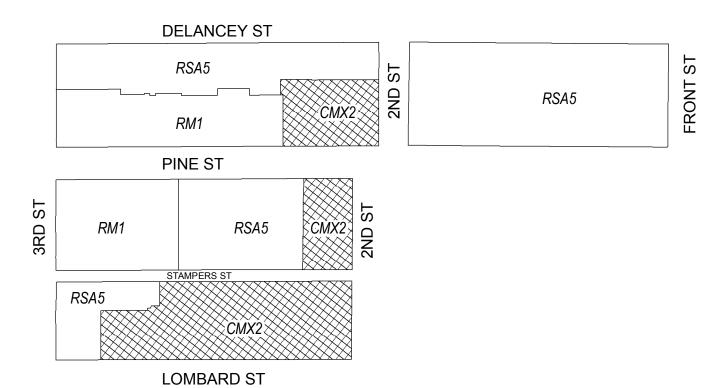
To amend the Philadelphia Zoning Maps by changing the zoning designations of certain areas of land located within an area bounded by Walnut Street, Front Street, South Street, and 8th Street, all under certain terms and conditions.

#### THE COUNCIL OF THE CITY OF PHILADELPHIA HEREBY ORDAINS:

SECTION 1. Pursuant to Section 14-106 of The Philadelphia Code, the Philadelphia Zoning Maps are hereby amended by changing the zoning designations of certain areas of land within an area bounded by Walnut Street, Front Street, South Street, and 8th Street, from the existing zoning designations indicated on Maps "A1", "A2", "A3", "A4", "A5", "A6", "A7," and "A8," set forth below to the zoning designations indicated on Maps "B1", "B2", "B3", "B4", "B5", "B6", "B7" and "B8" set forth below.

SECTION 2. This Ordinance shall become effective immediately.

## **Map A1 - Existing Zoning**

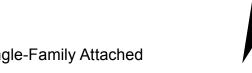


#### **Zoning Districts**

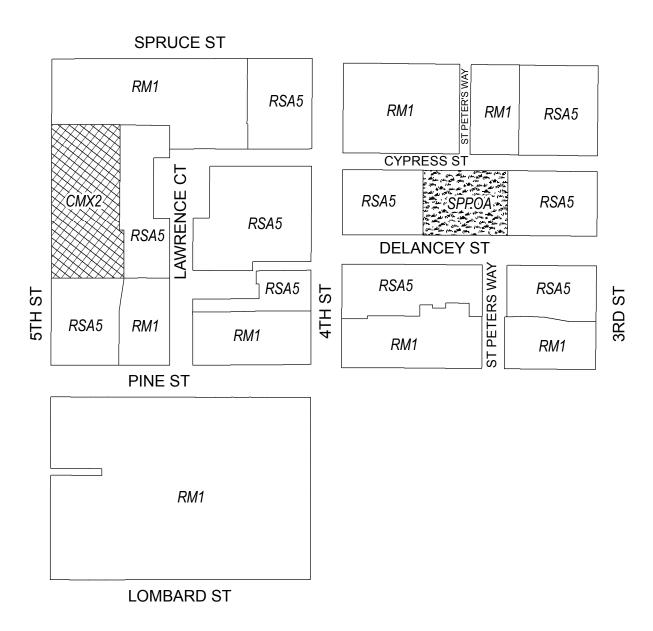
CMX-2, Commercial Mixed-Use

RM-1, Residential Multi-Family; RSA-5, Residential Single-Family Attached

- 2 -



## **Map A2 - Existing Zoning**



### **Zoning Districts**



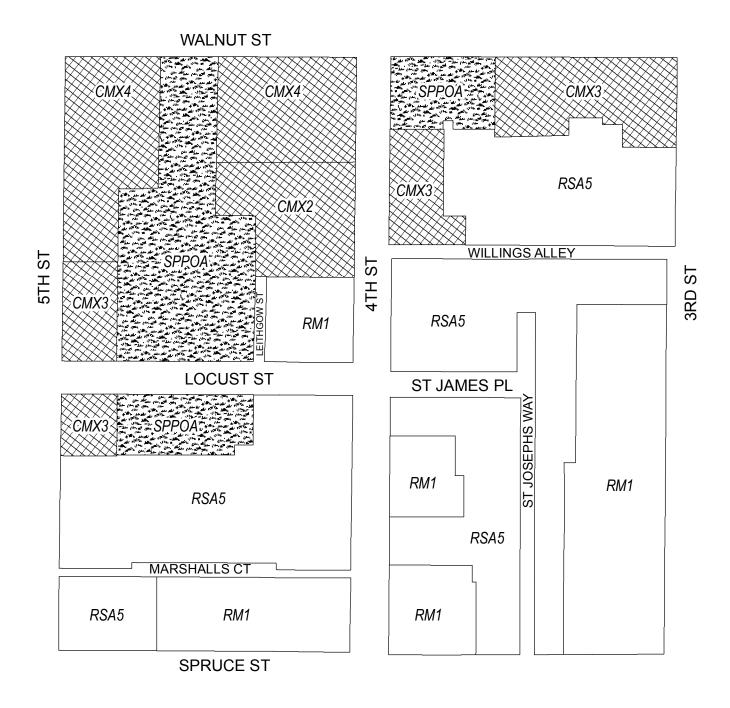








# **Map A3 - Existing Zoning**



### **Zoning Districts**

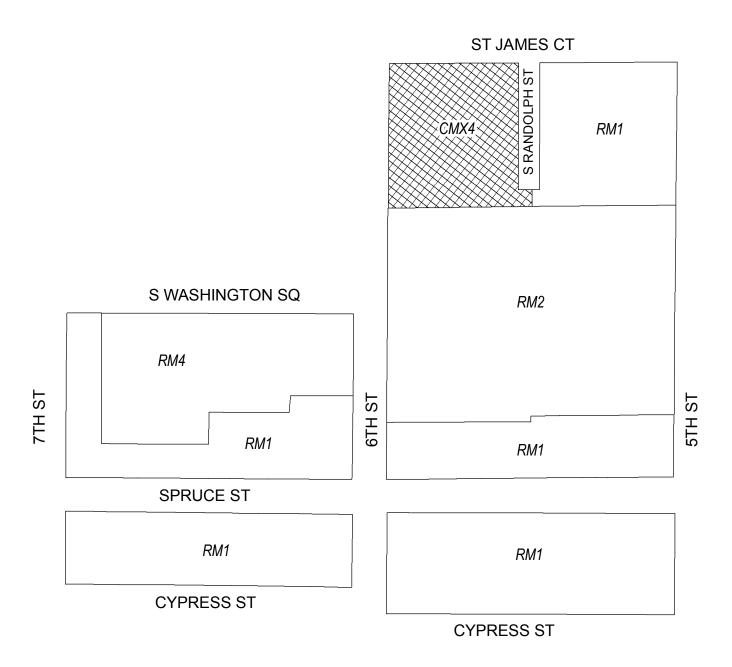
CMX-2/CMX-3/CMX-4, Commercial Mixed-Use

RM-1, Residential Multi-Family; RSA-5, Residential Single-Family Attached

SP-PO-A, Parks and Open Space



# **Map A4 - Existing Zoning**



### **Zoning Districts**

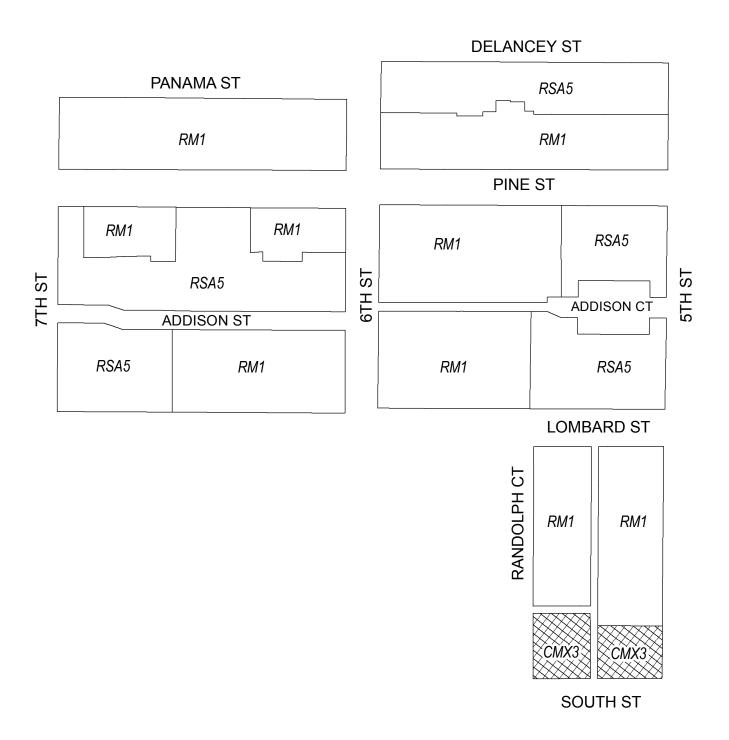
CMX-4, Commercial Mixed-Use

RM-1/RM-2/RM-4, Residential Multi-Family

City of Philadelphia



# **Map A5 - Existing Zoning**

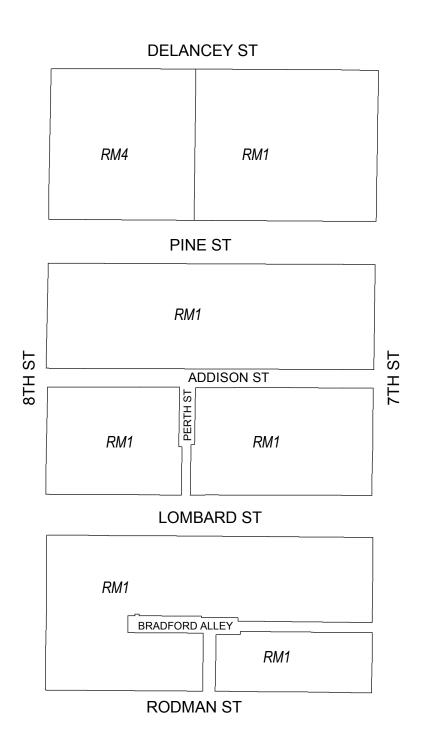


#### **Zoning Districts**

CMX-3, Commercial Mixed-Use

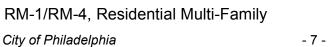


# **Map A6 - Existing Zoning**



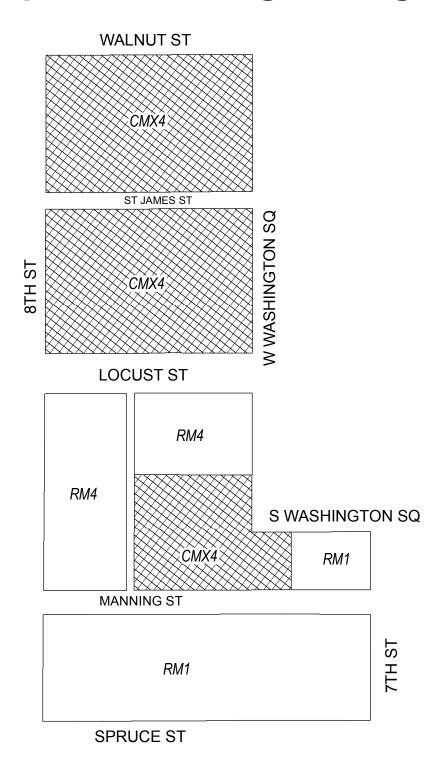
#### **Zoning Districts**

RM-1/RM-4, Residential Multi-Family





### **Map A7 - Existing Zoning**



#### **Zoning Districts**

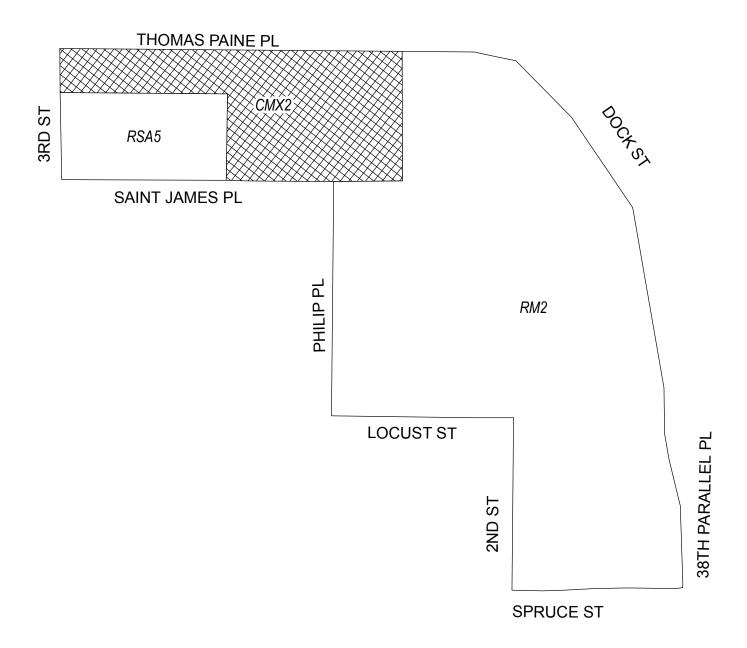
CMX-4, Commercial Mixed-Use

RM-1/RM-4, Residential Multi-Family





# **Map A8 - Existing Zoning**



#### **Zoning Districts**

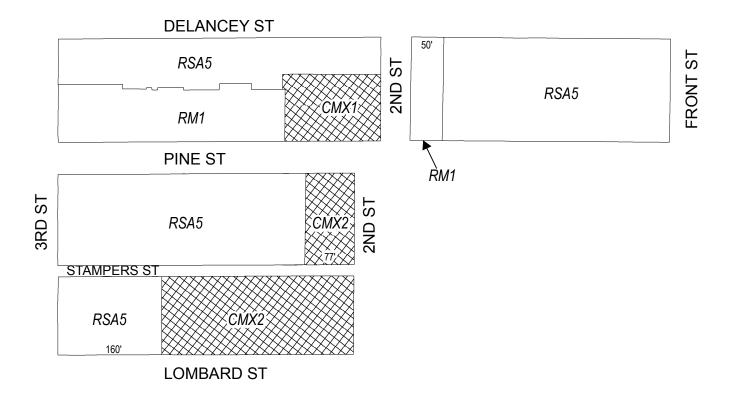
CMX-2, Commercial Mixed-Use

RM-2, Residential Multi-Family; RSA-5, Residential Single-Family Attached

City of Philadelphia - 9 -

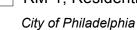


## Map B1 - Proposed Zoning



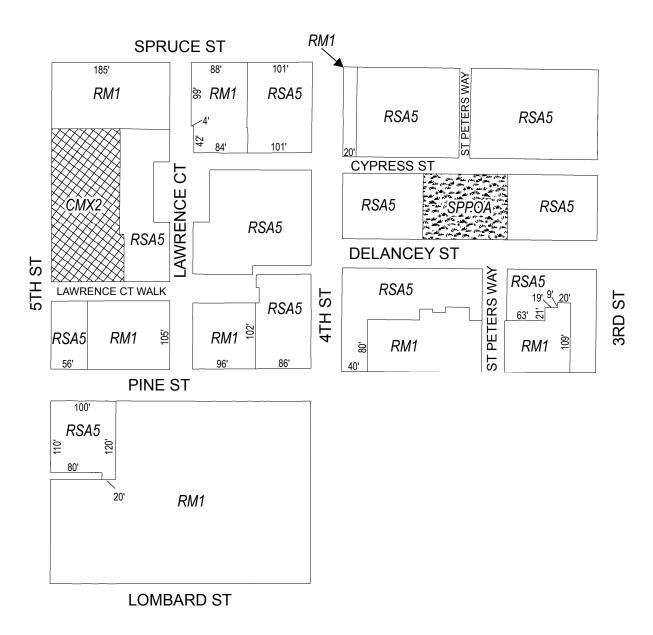
#### **Zoning Districts**

CMX-1/CMX-2, Commercial Mixed-Use

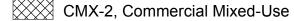




## Map B2 - Proposed Zoning



### **Zoning Districts**

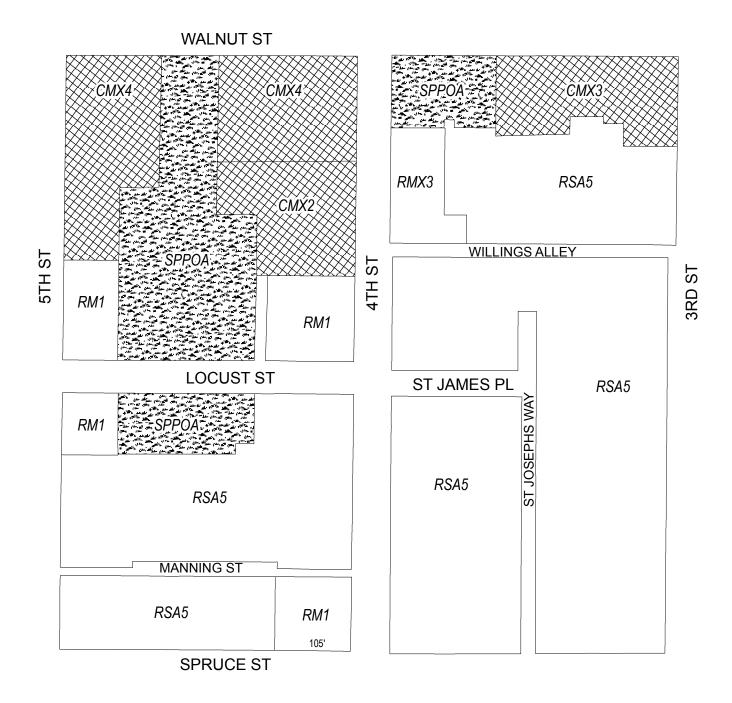




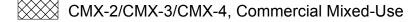




### Map B3 - Proposed Zoning



#### **Zoning Districts**



RM-1, Residential Multi-Family; RMX-3, Residential Mixed-Use; RSA-5, Residential Single-Family Attached

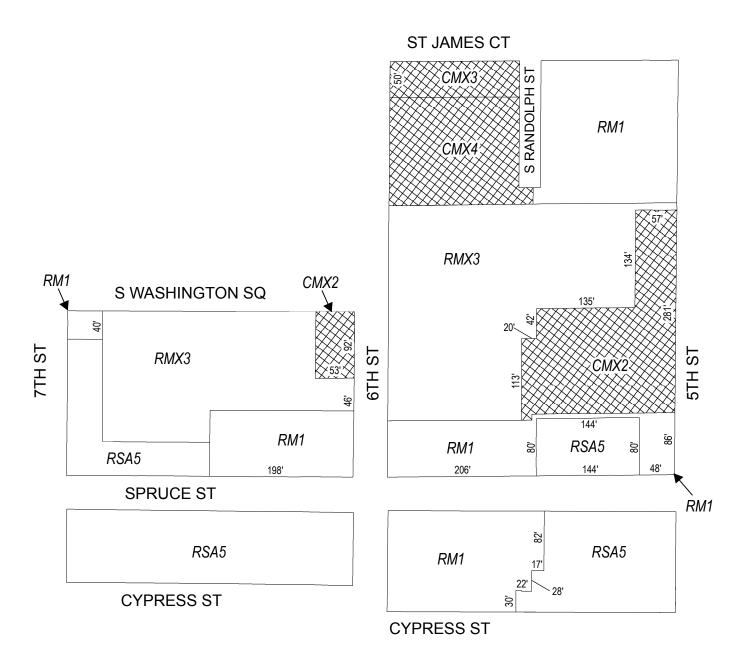








## Map B4 - Proposed Zoning



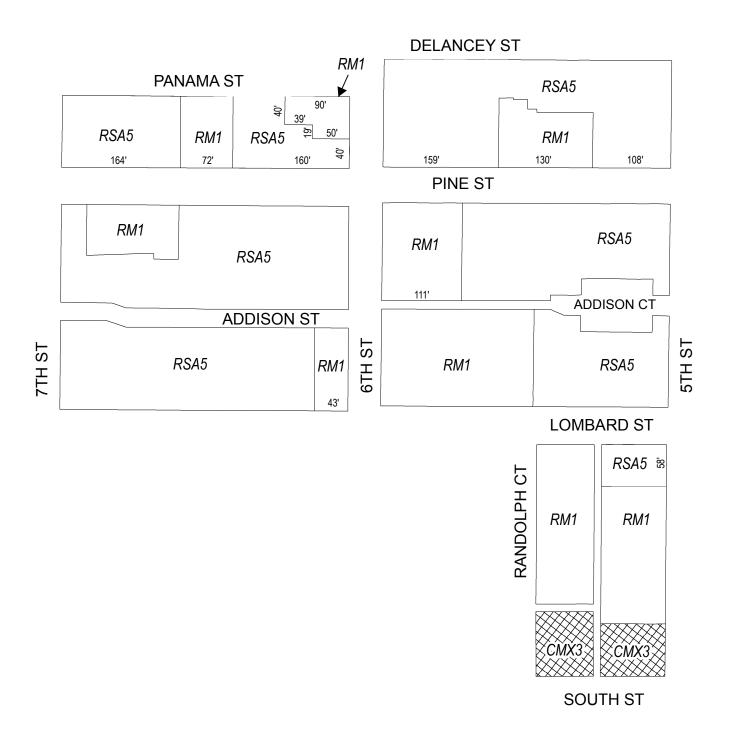
#### **Zoning Districts**

CMX-2/CMX-3/CMX-4, Commercial Mixed-Use

RM-1/RM-4, Residential Multi-Family; RMX-3, Residential Mixed-Use; RSA-5, Residential Single-Family Attached



### **Map B5 - Proposed Zoning**



### **Zoning Districts**

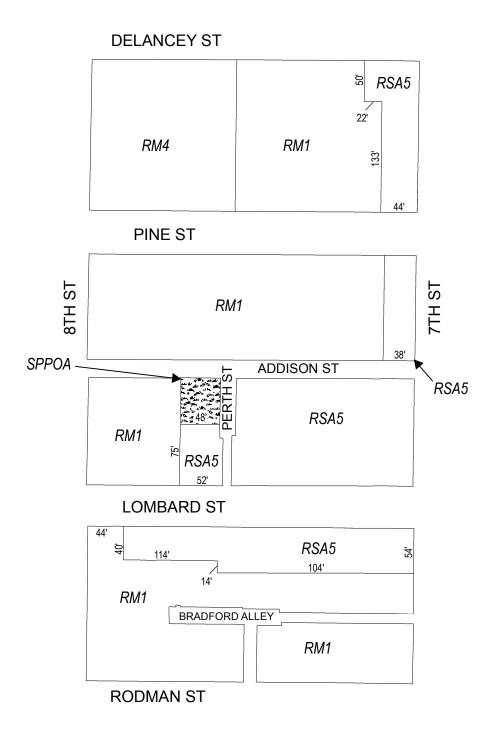
CMX-3, Commercial Mixed-Use

RM-1, Residential Multi-Family; RSA-5, Residential Single-Family Attached



City of Philadelphia

### Map B6 - Proposed Zoning

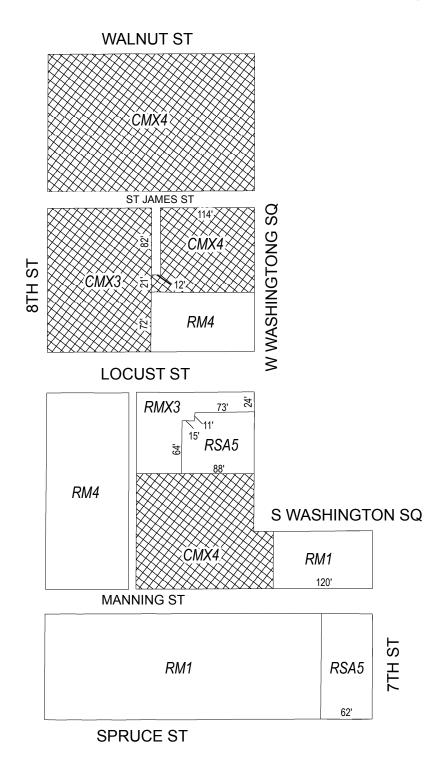


#### **Zoning Districts**

RM-1/RM-4, Residential Multi-Family; RSA-5, Residential Single-Family Attached SP-PO-A, Parks and Open Space



### **Map B7 - Proposed Zoning**



#### **Zoning Districts**

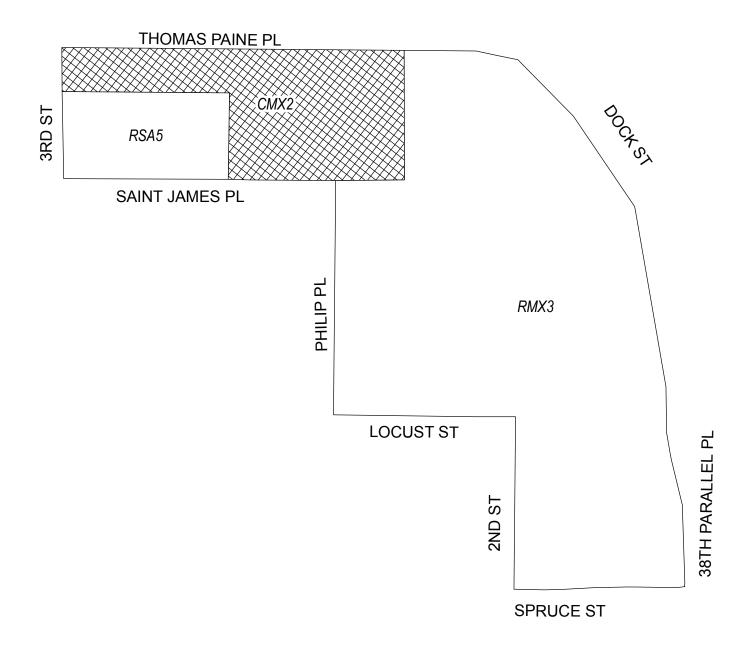
CMX-3/CMX-4, Commercial Mixed-Use

RM-1/RM-4, Residential Multi-Family;

RMX-3, Residential Mixed-Use; RSA-5, Residential Single-Family Attached *City of Philadelphia* 



## Map B8 - Proposed Zoning



#### **Zoning Districts**

CMX-2, Commercial Mixed-Use

RMX-3, Residential Mixed-Use; RSA-5, Residential Single-Family Attached

City of Philadelphia - 17 -



BILL NO. 190916 continued	