

City Council Chief Clerk's Office 402 City Hall Philadelphia, PA 19107

BILL NO. 190890
(As Amended, 12/4/19)

Introduced November 14, 2019

Councilmember Blackwell

Referred to the
Committee on Rules

AN ORDINANCE

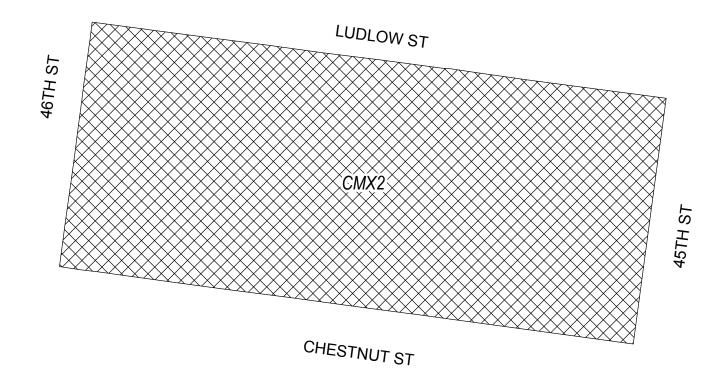
To amend the Philadelphia Zoning Maps by changing the zoning designations of certain areas of land located within an area bounded by Chestnut Street, 45th Street, Ludlow Street, and 46th Street.

THE COUNCIL OF THE CITY OF PHILADELPHIA HEREBY ORDAINS:

SECTION 1. Pursuant to Section 14-106 of The Philadelphia Code, the Philadelphia Zoning Maps are hereby amended by changing the zoning designations of certain areas of land within an area bounded by Chestnut Street, 45th Street, Ludlow Street, and 46th Street, from the existing zoning designations indicated on Map A set forth below to the zoning designations indicated on Map B set forth below.

SECTION 2. This Ordinance shall become effective immediately.

Map A Existing Zoning

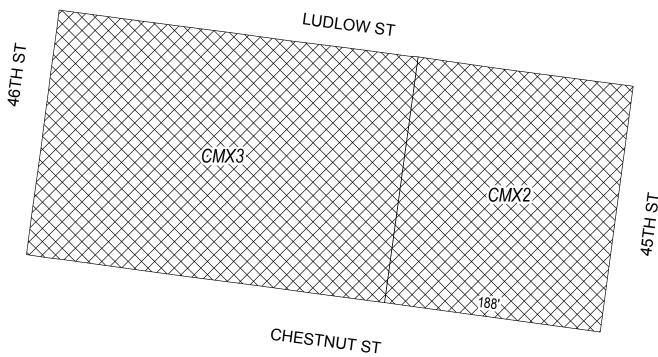


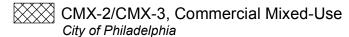
Zoning Districts





Map B Proposed Zoning







BILL NO. 190890, as amended continued	