

City Council Chief Clerk's Office 402 City Hall Philadelphia, PA 19107

BILL NO. 190898
(As Amended, 12/4/19)

Introduced November 14, 2019

Councilmember Blackwell

Referred to the
Committee on Rules

AN ORDINANCE

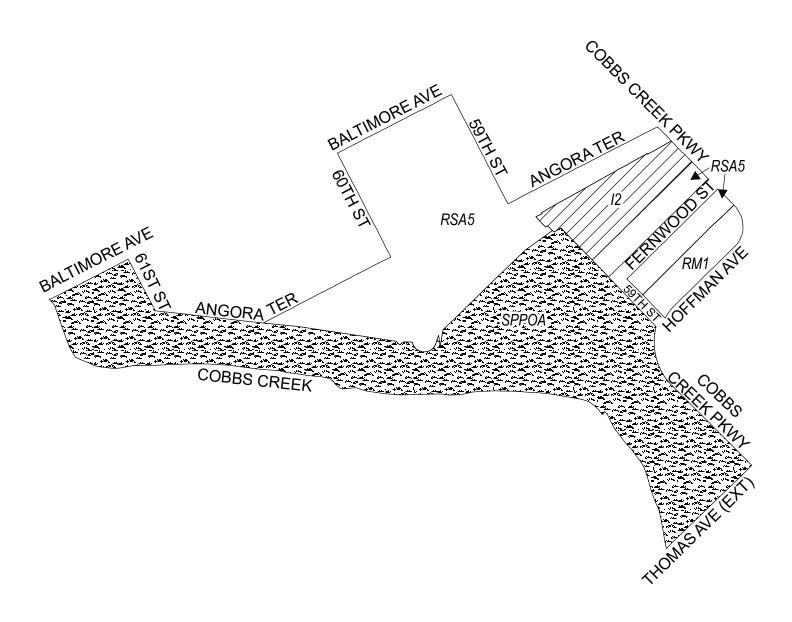
To amend the Philadelphia Zoning Maps by changing the zoning designations of certain areas of land located within an area bounded by Cobbs Creek, Baltimore Avenue, 49th Street, Grays Avenue, 58th Street, Springfield Avenue, and Cobbs Creek Parkway.

THE COUNCIL OF THE CITY OF PHILADELPHIA HEREBY ORDAINS:

SECTION 1. Pursuant to Section 14-106 of The Philadelphia Code, the Philadelphia Zoning Maps are hereby amended by changing the zoning designations of certain areas of land within an area bounded by Cobbs Creek, Baltimore Avenue, 49th Street, Grays Avenue, 58th Street, Springfield Avenue, and Cobbs Creek Parkway, from the existing zoning designations indicated on Maps "A1" through "A27," set forth below, to the zoning designations indicated on Maps "B1" through "B27," set forth below.

SECTION 2. This Ordinance shall become effective immediately.

Map A1 Existing Zoning



Zoning Districts

I-2, Medium Industrial

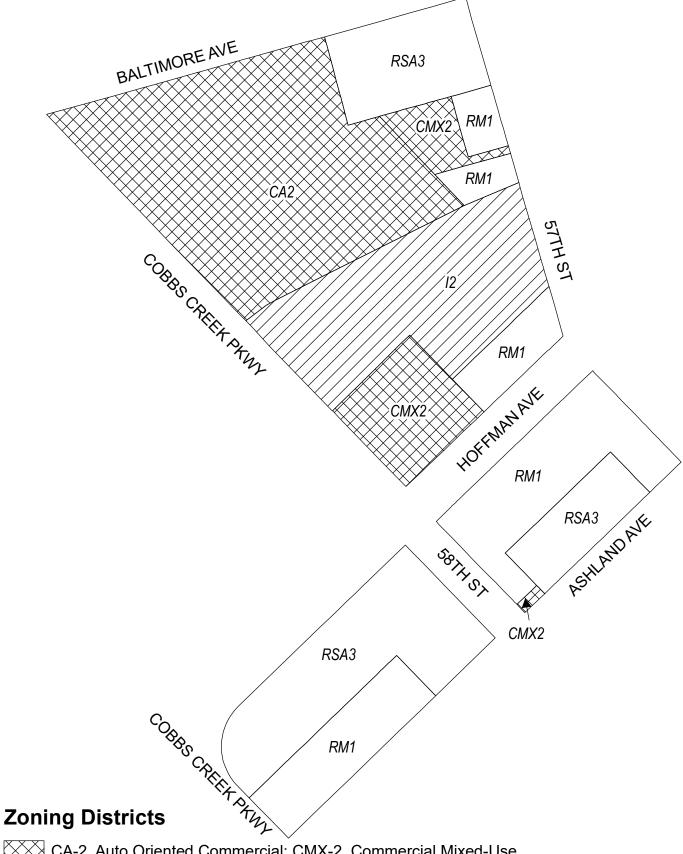
RM-1, Residential Multi-Family; RSA-5, Residential Single-Family Attached

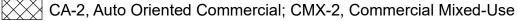






Map A2 Existing Zoning

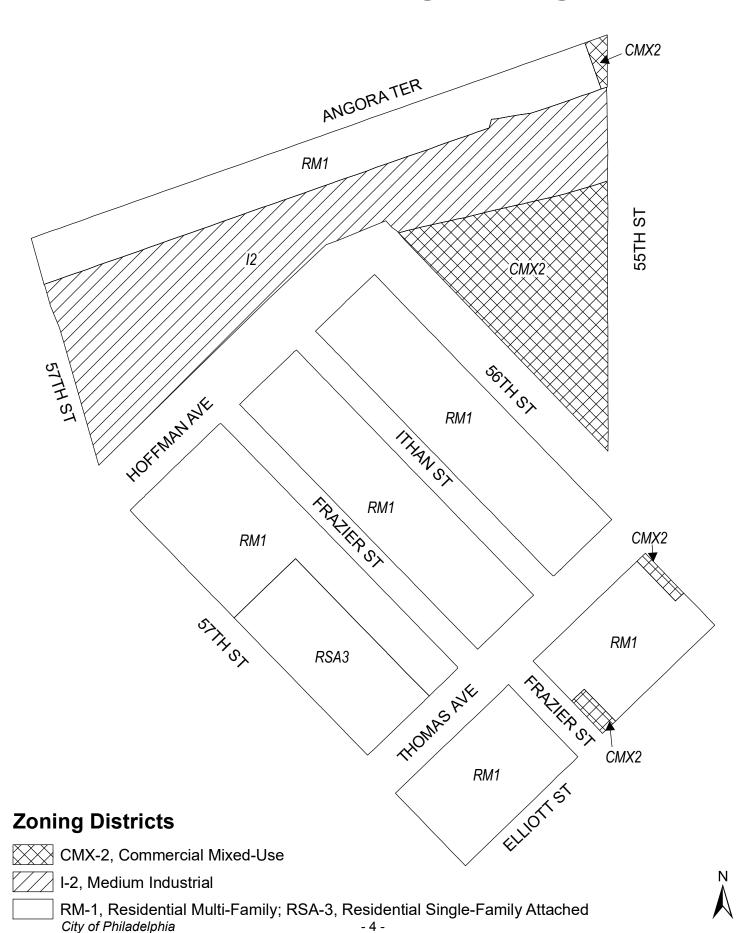


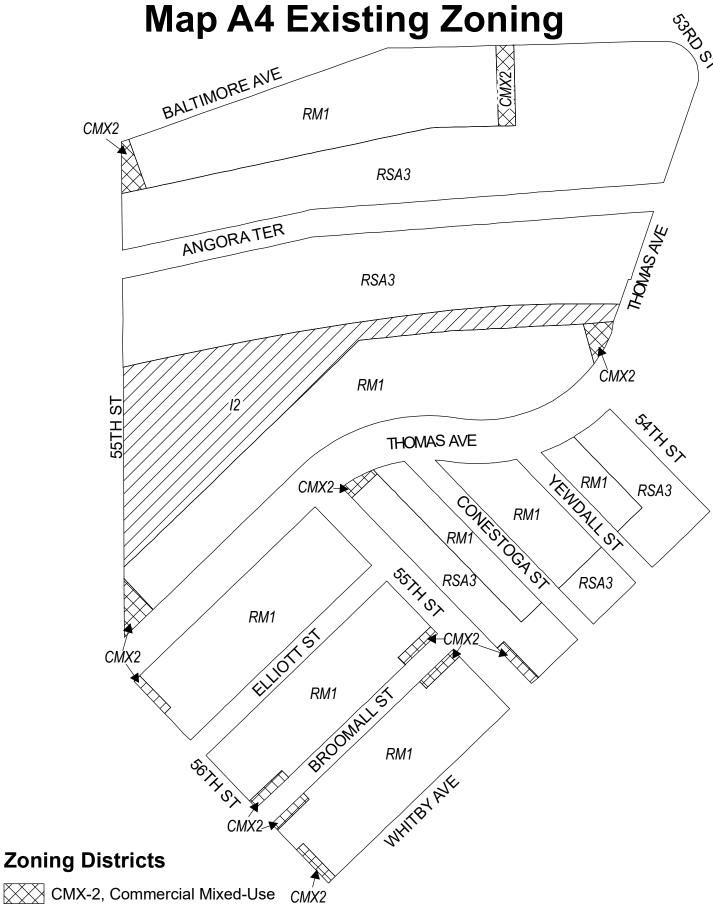


RM-1, Residential Multi-Family; RSA-3, Residential Single-Family Attached City of Philadelphia - 3 -



Map A3 Existing Zoning





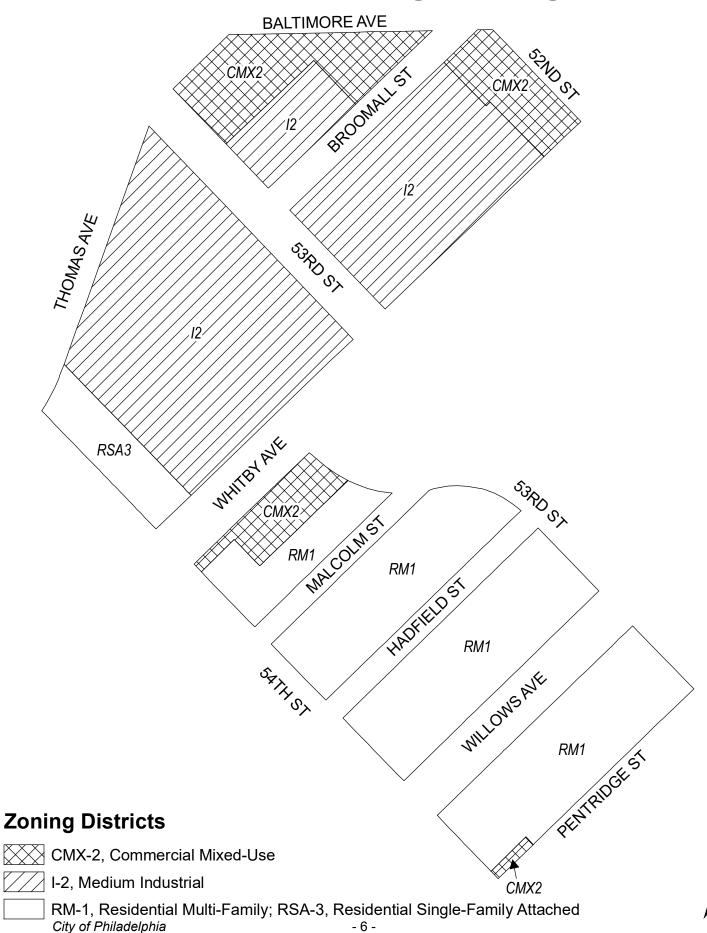


I-2, Medium Industrial

RM-1, Residential Multi-Family; RSA-3, Residential Single-Family Attached City of Philadelphia - 5 -



Map A5 Existing Zoning

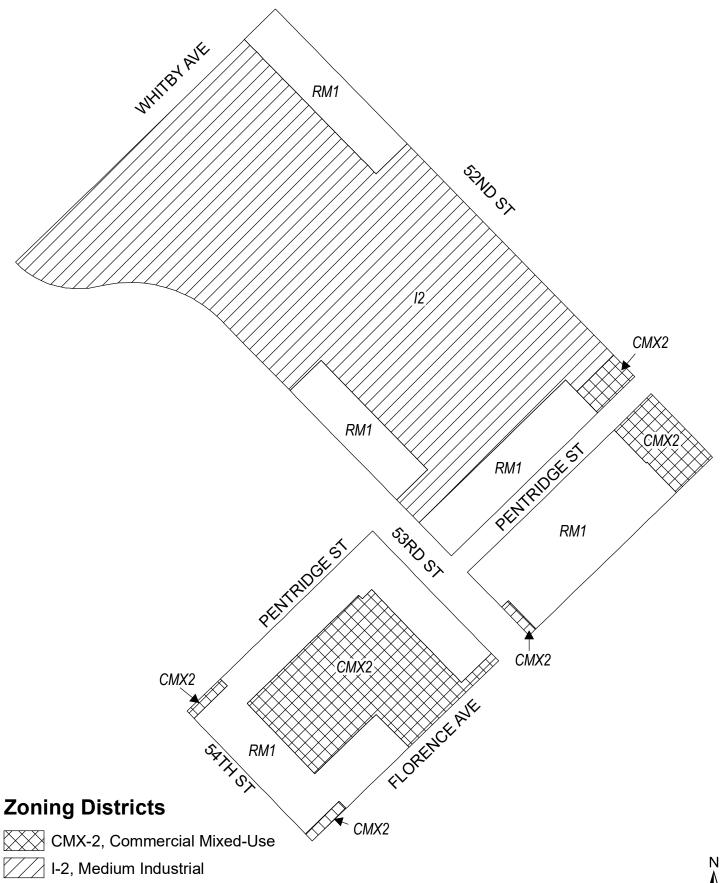


RM-1, Residential Multi-Family

City of Philadelphia

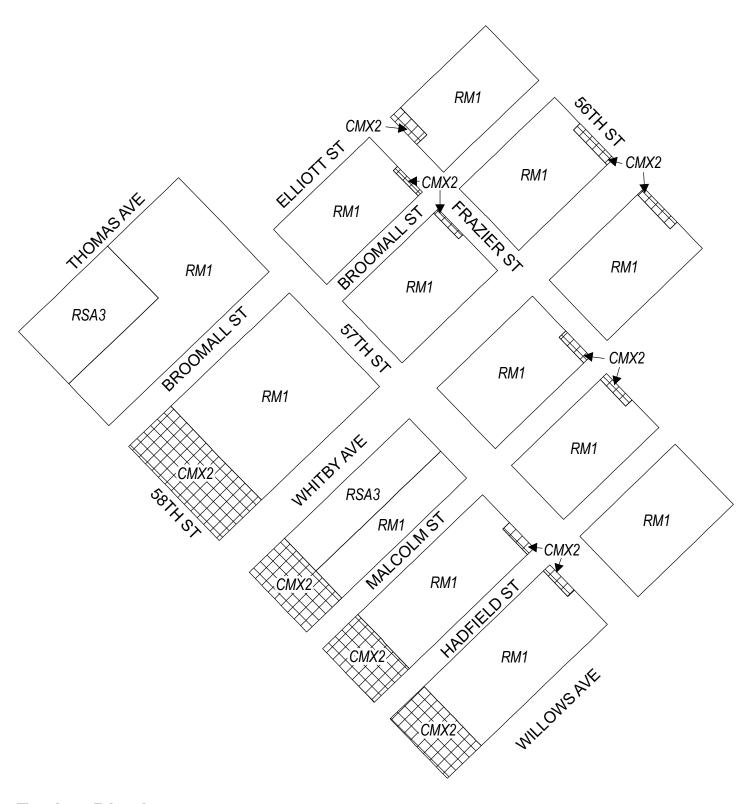
City of Philadelphia

Map A6 Existing Zoning



- 7 -

Map A7 Existing Zoning



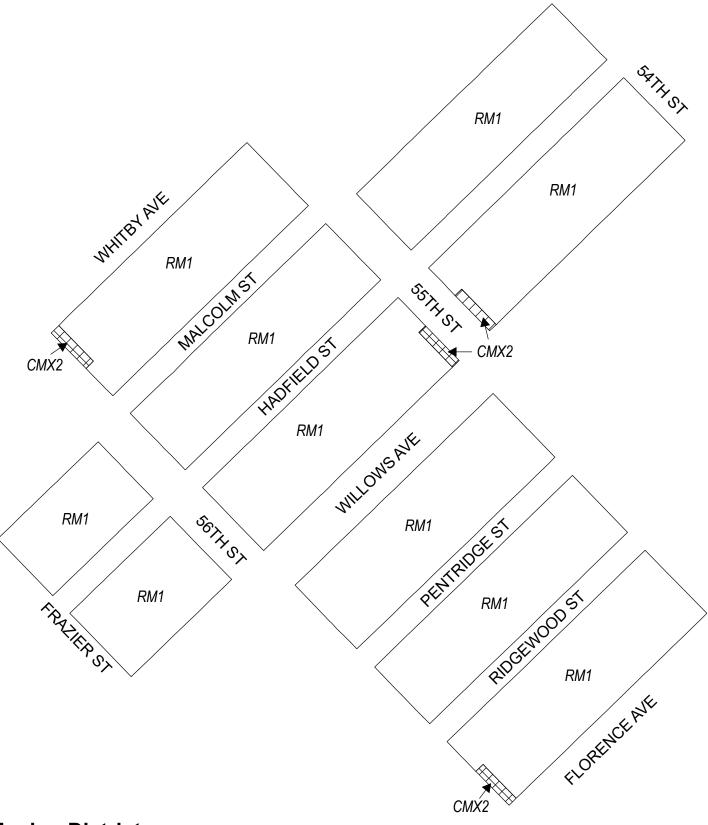
Zoning Districts



RM-1, Residential Multi-Family; RSA-3, Residential Single-Family Attached *City of Philadelphia* - 8 -



Map A8 Existing Zoning

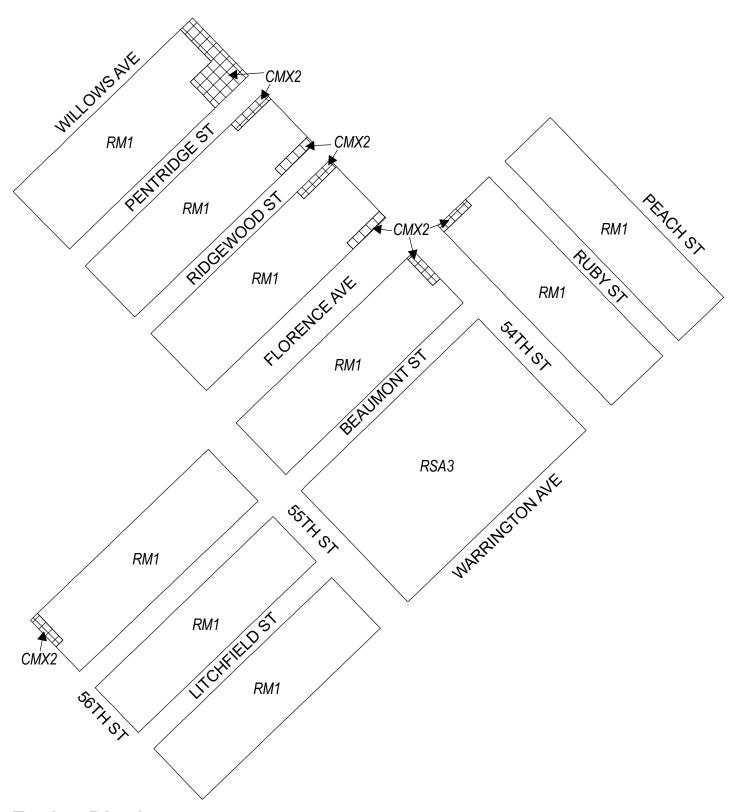


Zoning Districts

CMX-2, Commercial Mixed-Use



Map A9 Existing Zoning



Zoning Districts

CMX-2, Commercial Mixed-Use

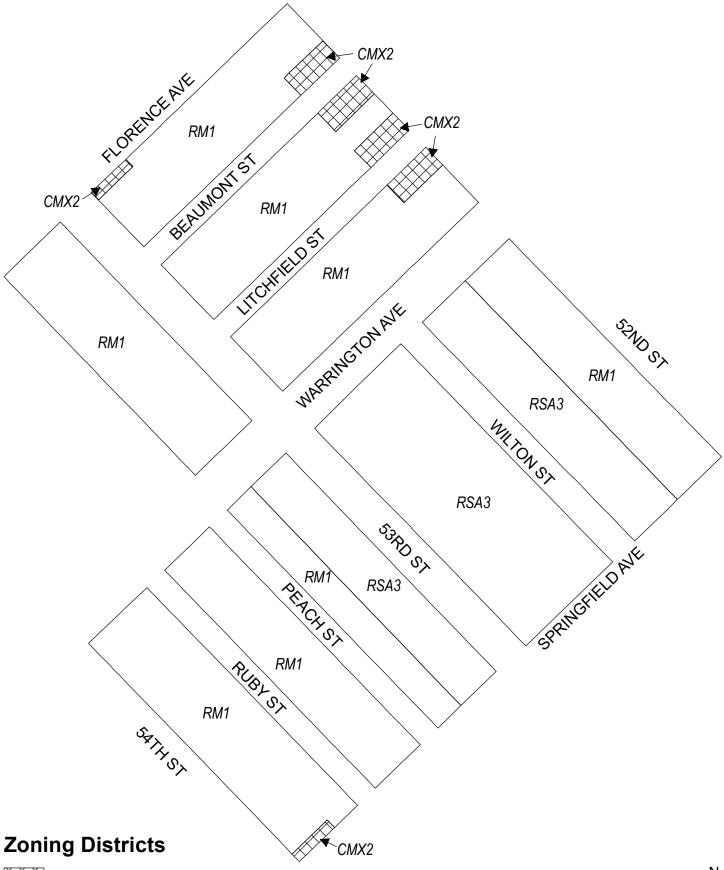
RM-1, Residential Multi-Family; RSA-3, Residential Single-Family Attached *City of Philadelphia* - 10 -



BILL NO. 190898, as amended continued

City of Philadelphia

Map A10 Existing Zoning

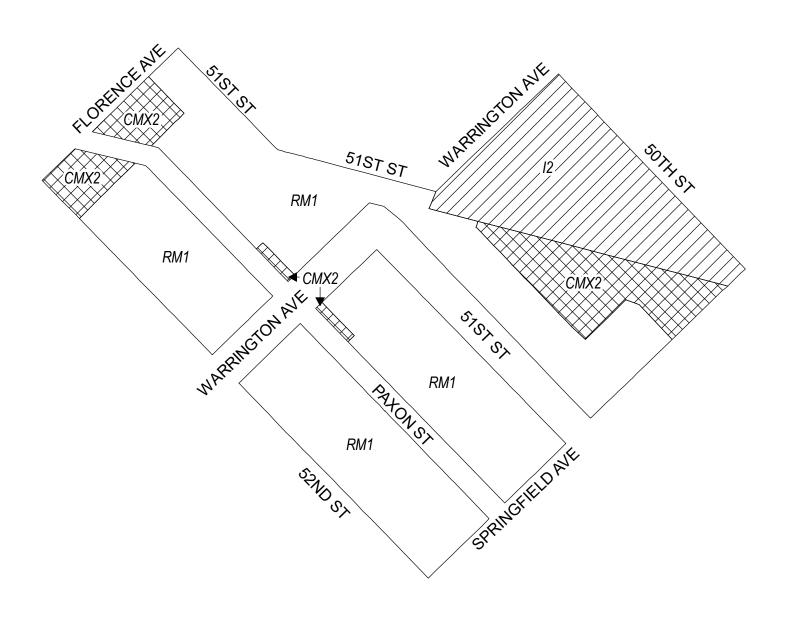




RM-1, Residential Multi-Family; RSA-3, Residential Single-Family Attached *City of Philadelphia* - 11 -



Map A11 Existing Zoning



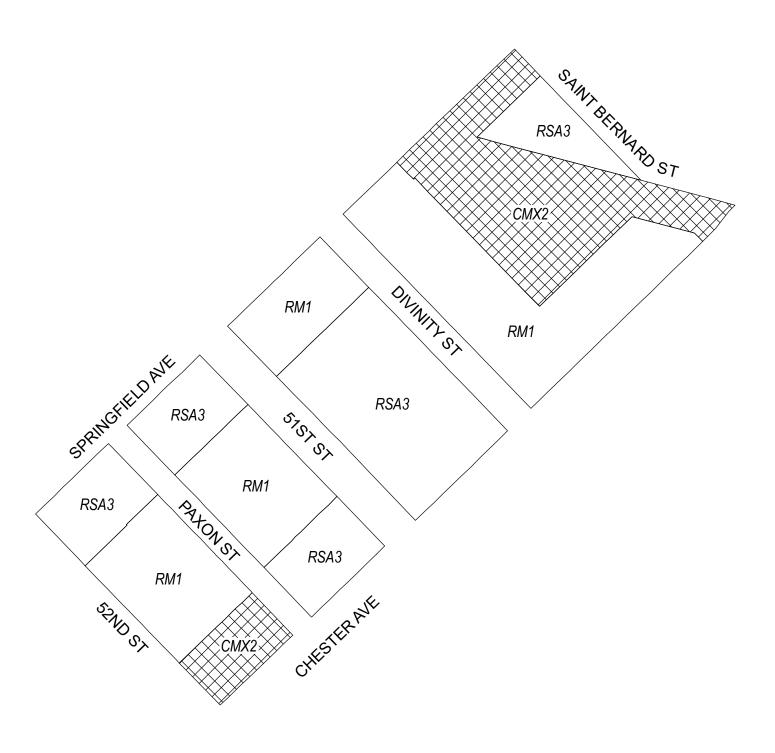
Zoning Districts

CMX-2, Commercial Mixed-Use

// I-2, Medium Industrial



Map A12 Existing Zoning



Zoning Districts

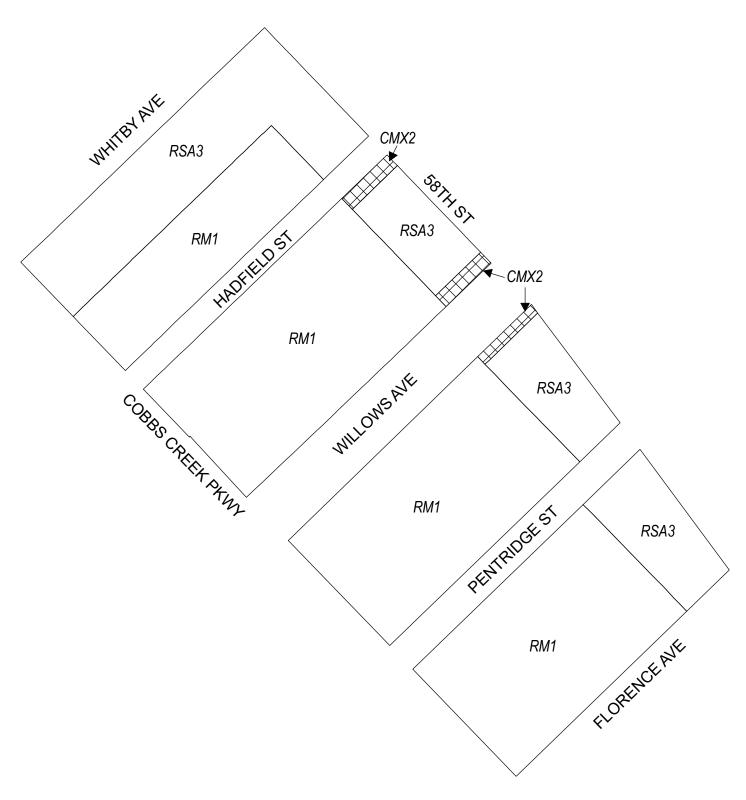
CMX-2, Commercial Mixed-Use

RM-1, Residential Multi-Family; RSA-3, Residential Single-Family Attached

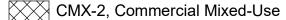
City of Philadelphia - 13 -



Map A13 Existing Zoning



Zoning Districts

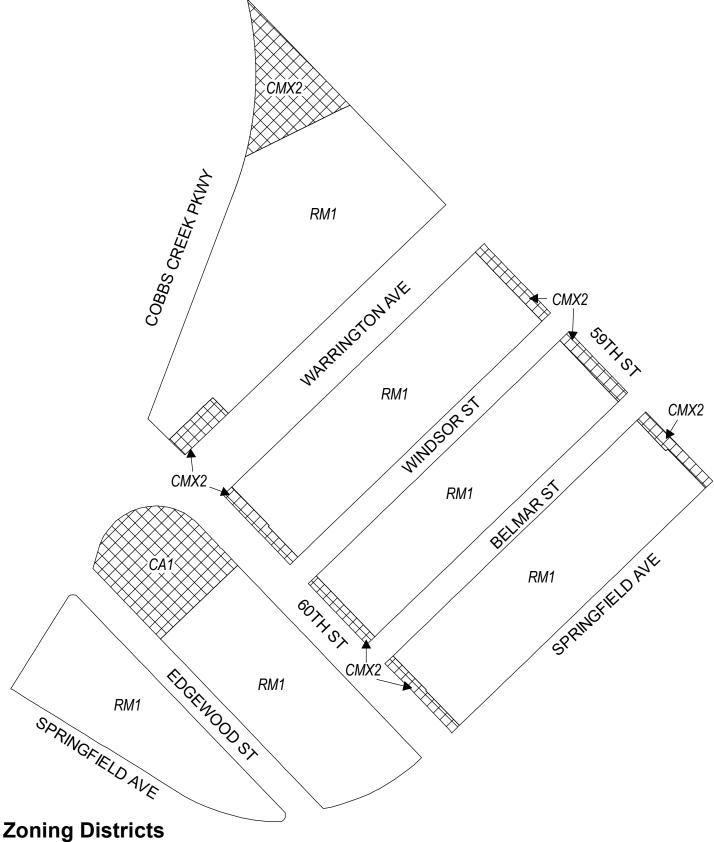


RM-1, Residential Multi-Family; RSA-3, Residential Single-Family Attached

- 14 -



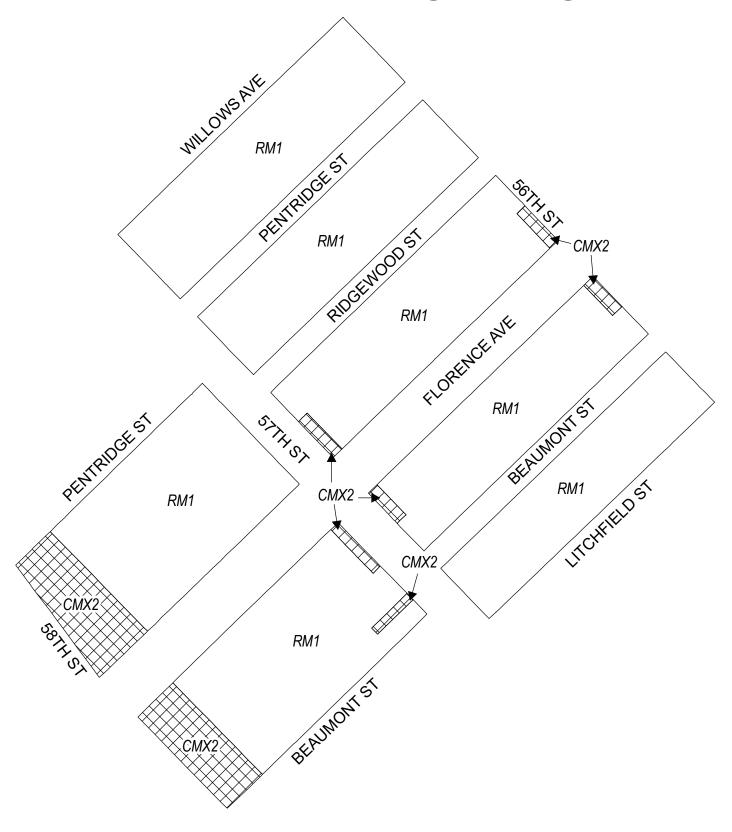
Map A14 Existing Zoning



CA-1, Auto Oriented Commercial; CMX-2, Commercial Mixed-Use



Map A15 Existing Zoning

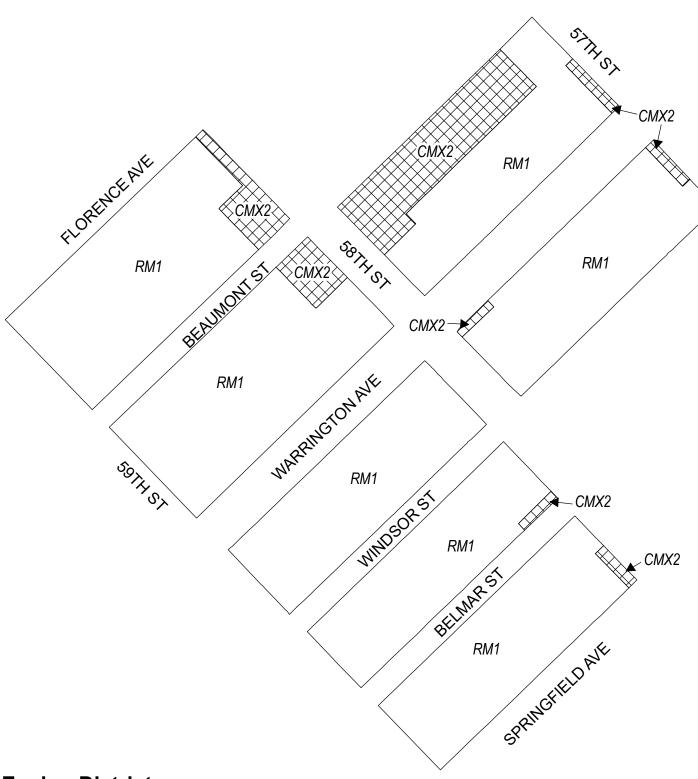


Zoning Districts

CMX-2, Commercial Mixed-Use



Map A16 Existing Zoning

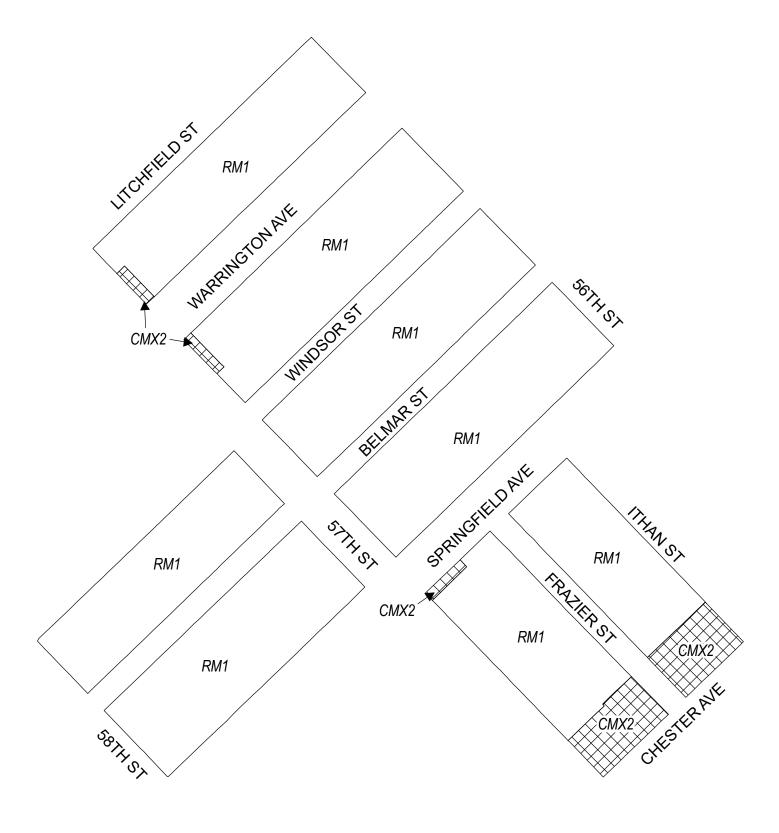


Zoning Districts

CMX-2, Commercial Mixed-Use



Map A17 Existing Zoning

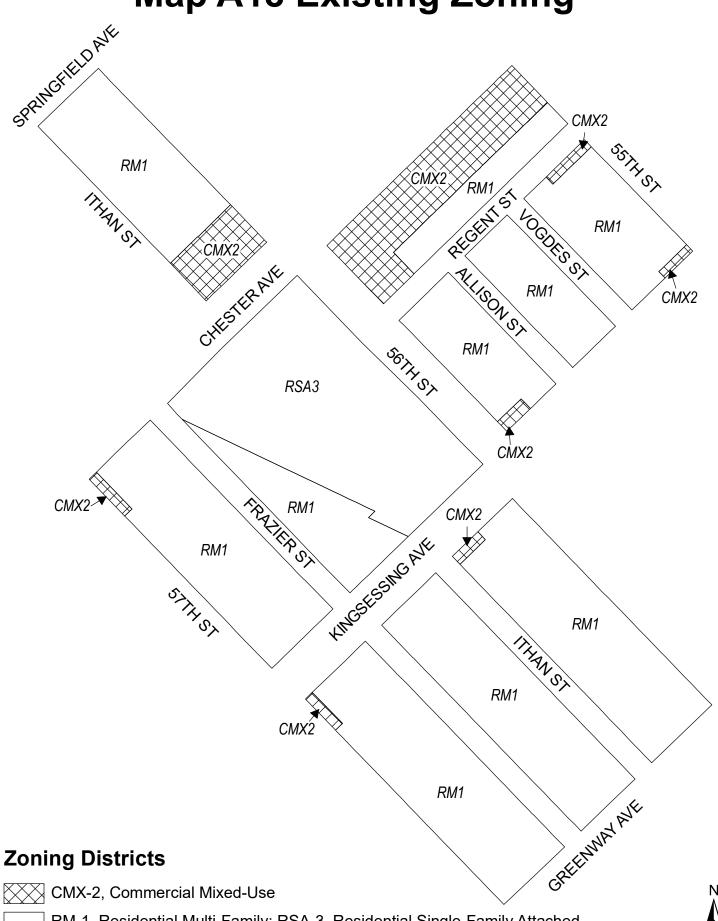


Zoning Districts

CMX-2, Commercial Mixed-Use



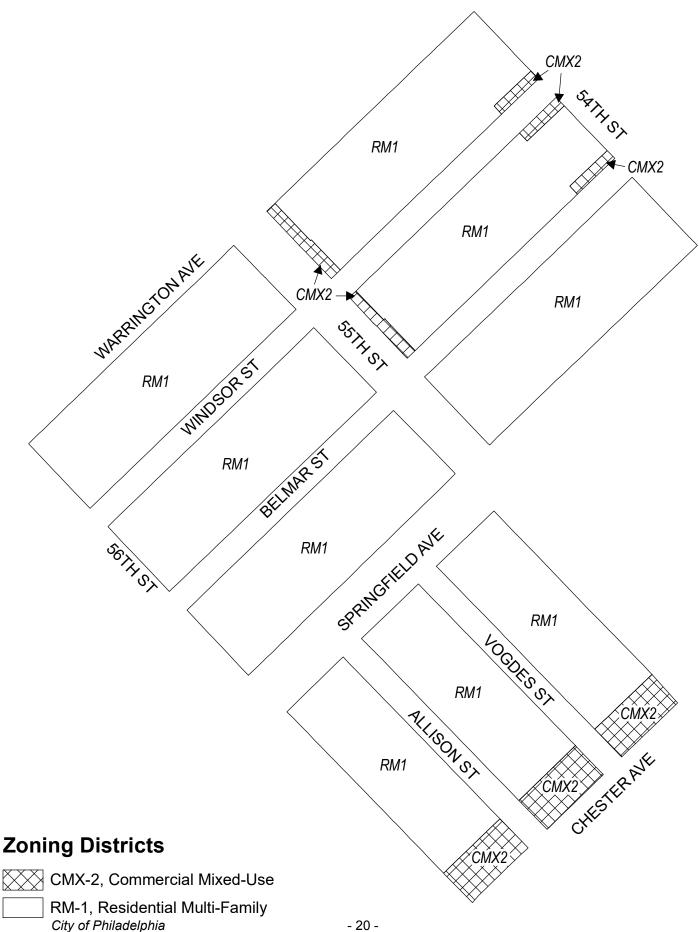
Map A18 Existing Zoning



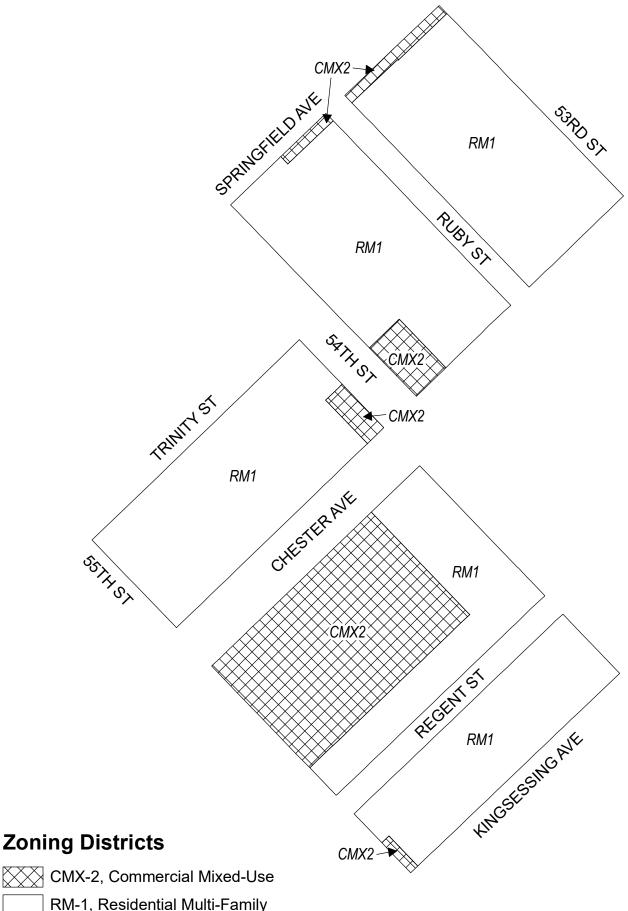
RM-1, Residential Multi-Family; RSA-3, Residential Single-Family Attached

City of Philadelphia - 19 -

Map A19 Existing Zoning

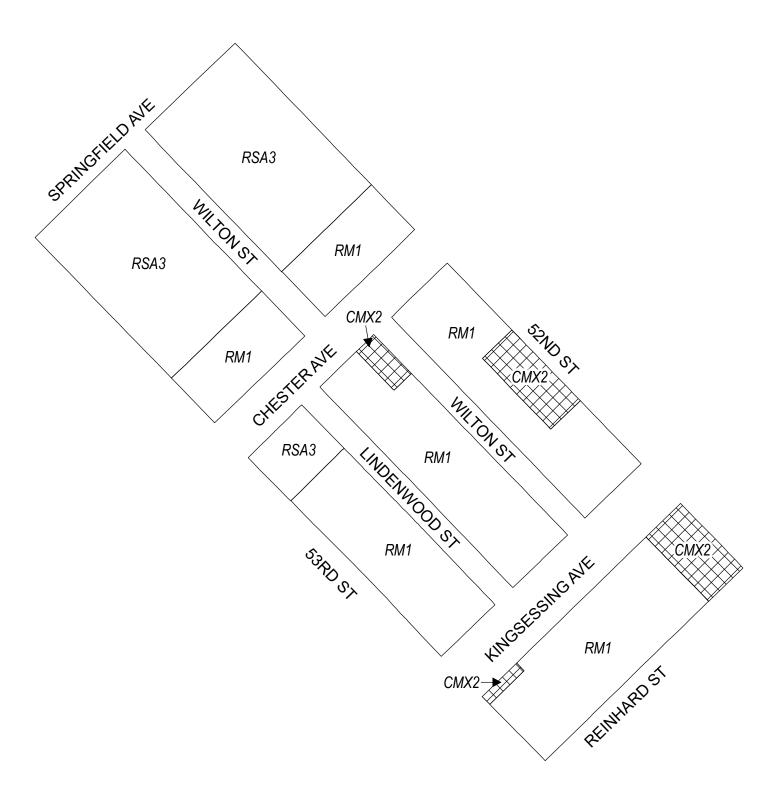


Map A20 Existing Zoning

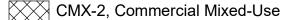




Map A21 Existing Zoning



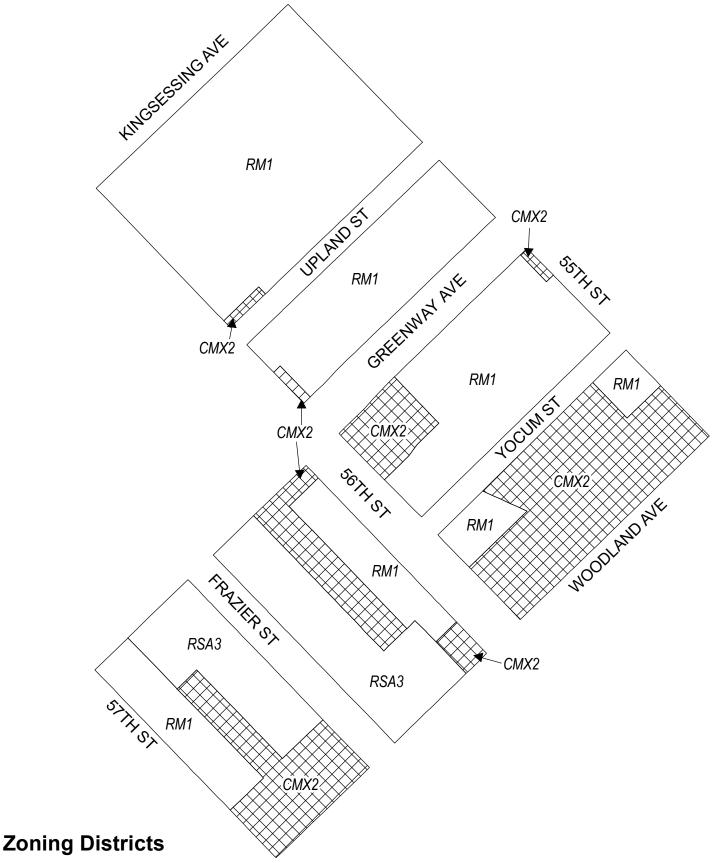
Zoning Districts



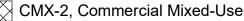
RM-1, Residential Multi-Family; RSA-3, Residential Single-Family Attached *City of Philadelphia* - 22 -



Map A22 Existing Zoning



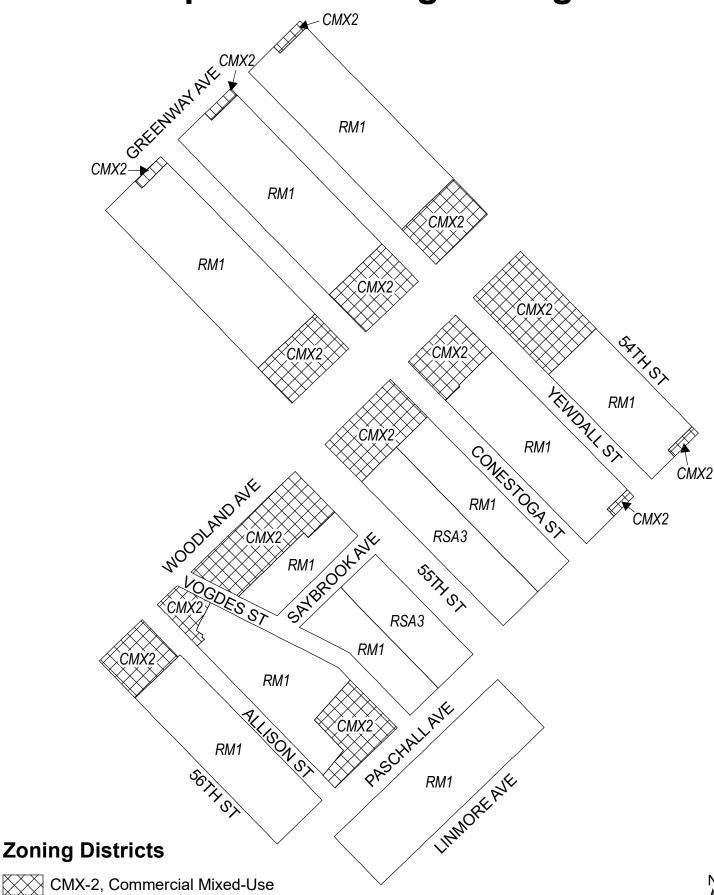




RM-1, Residential Multi-Family; RSA-3, Residential Single-Family Attached City of Philadelphia - 23 -

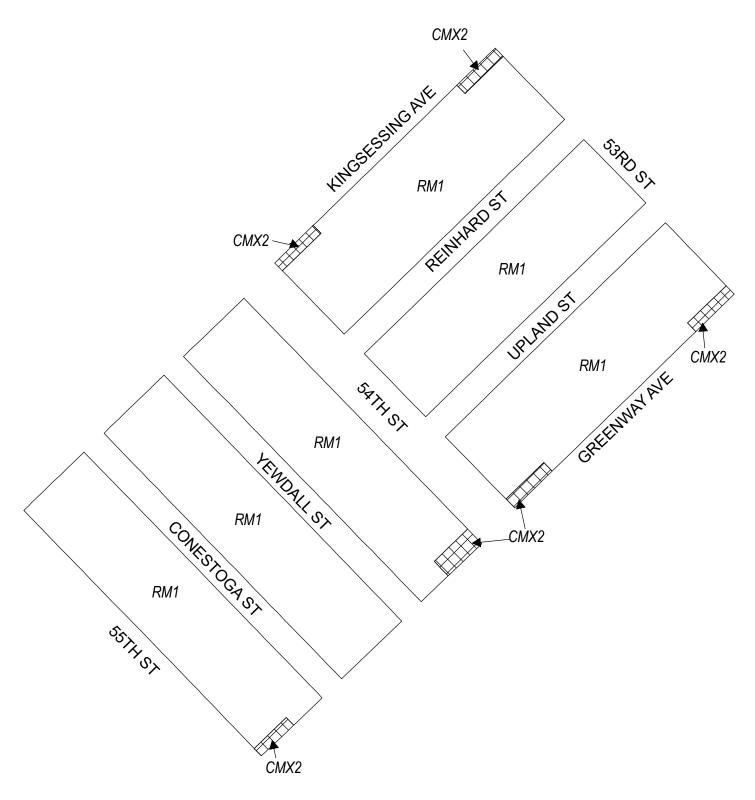


Map A23 Existing Zoning



RM-1, Residential Multi-Family; RSA-3, Residential Single-Family Attached City of Philadelphia - 24 -

Map A24 Existing Zoning

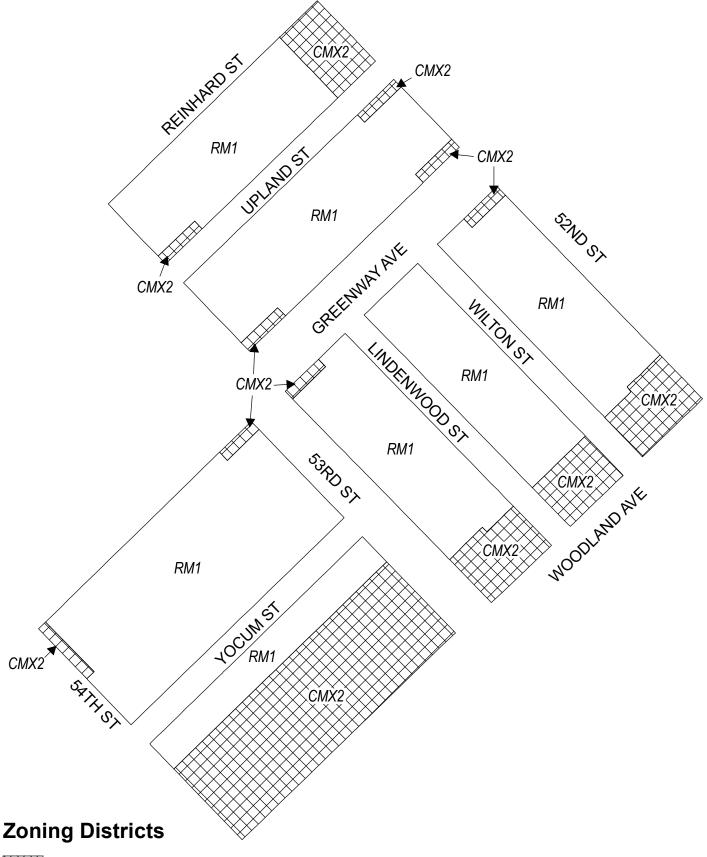


Zoning Districts

CMX-2, Commercial Mixed-Use



Map A25 Existing Zoning



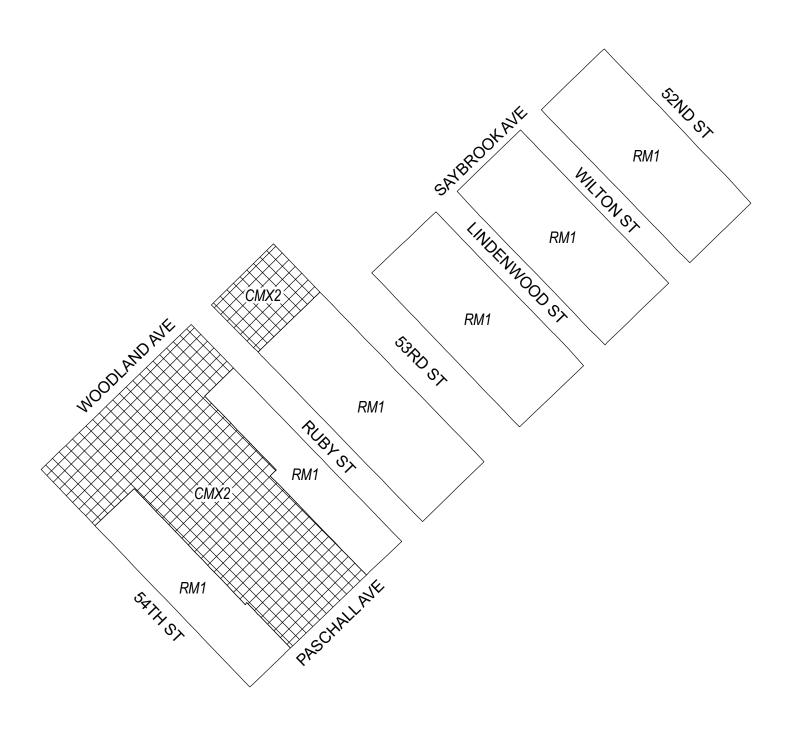


CMX-2, Commercial Mixed-Use





Map A26 Existing Zoning

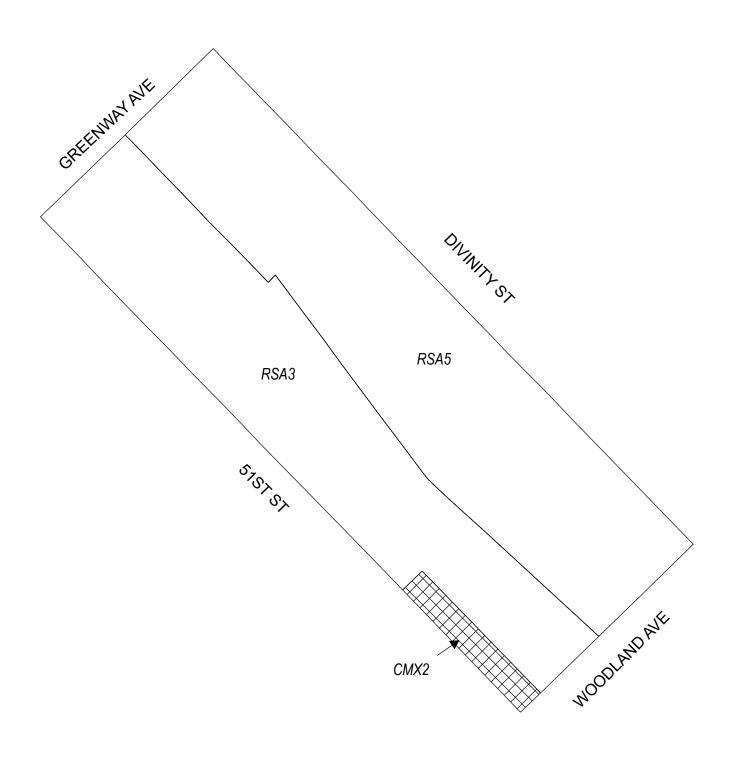


Zoning Districts

CMX-2, Commercial Mixed-Use



Map A27 Existing Zoning



Zoning Districts

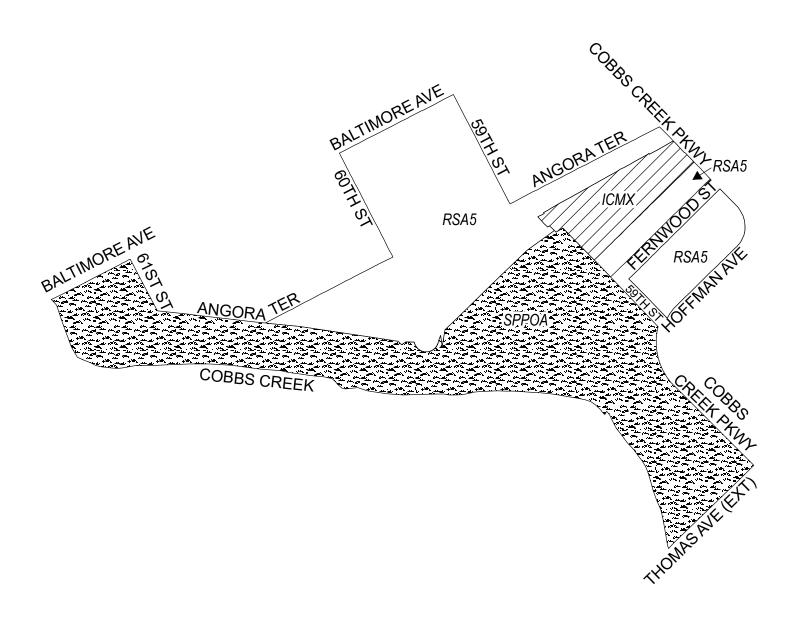
CMX-2, Commercial Mixed-Use

RSA-3/RSA-5, Residential Single-Family Attached

City of Philadelphia - 28 -



Map B1 Proposed Zoning



Zoning Districts

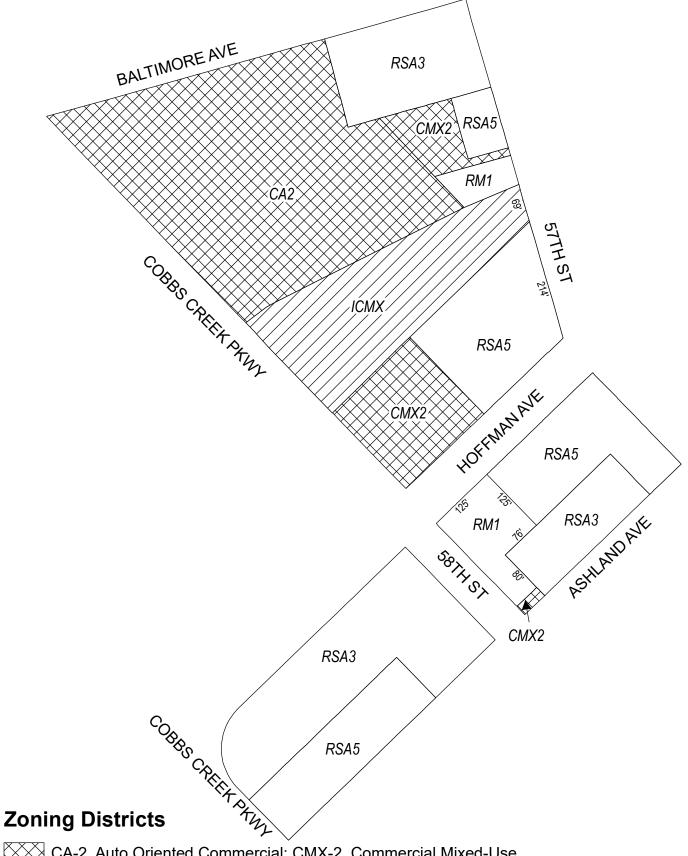
ICMX, Industrial Commercial Mixed-Use;

RSA-5, Residential Single-Family Attached

SP-PO-A, Parks and Open Space City of Philadelphia



Map B2 Proposed Zoning



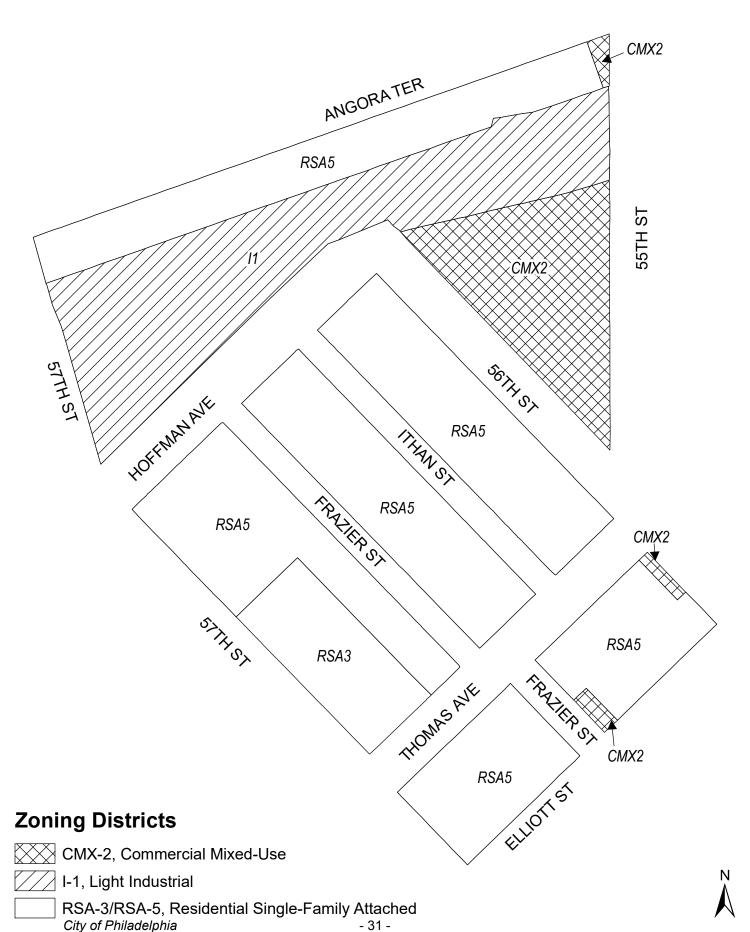


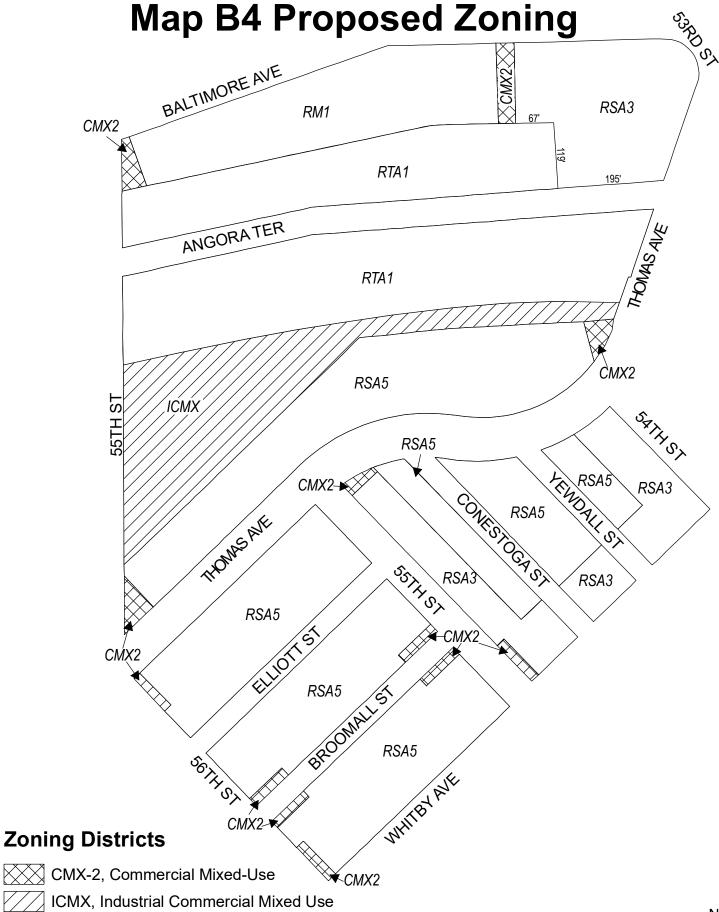
│ ICMX, Industrial Commercial Mixed-Use

RM-1, Residential Multi-Family; RSA-3/RSA-5, Residential Single-Family Attached City of Philadelphia - 30 -



Map B3 Proposed Zoning





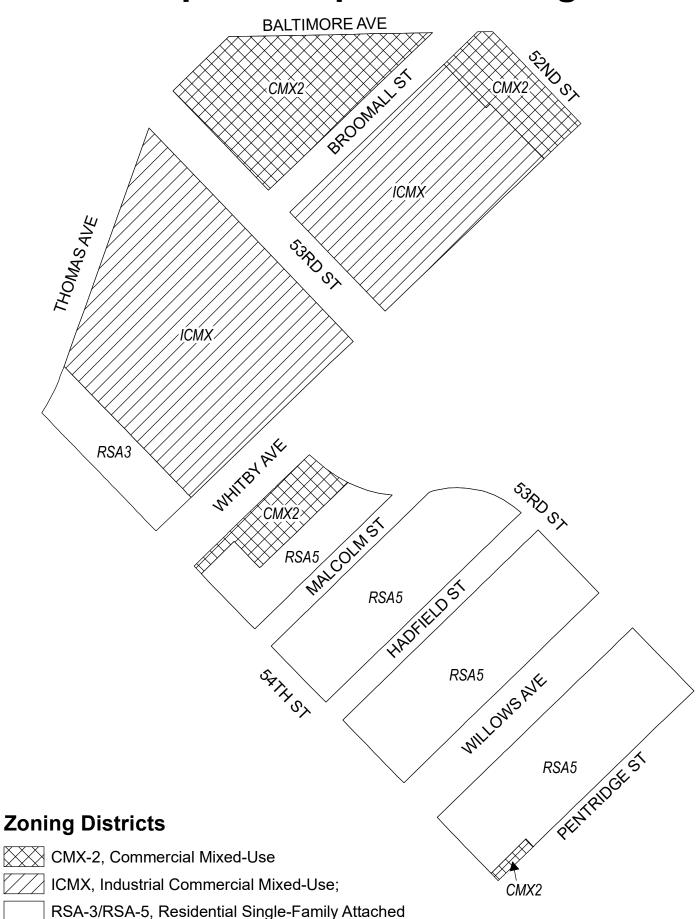
RM-1, Residential Multi-Family; RSA-3/RSA-5, Residential Single-Family Attached; RTA-1, Residential Two-Family Attached

City of Philadelphia - 32 -



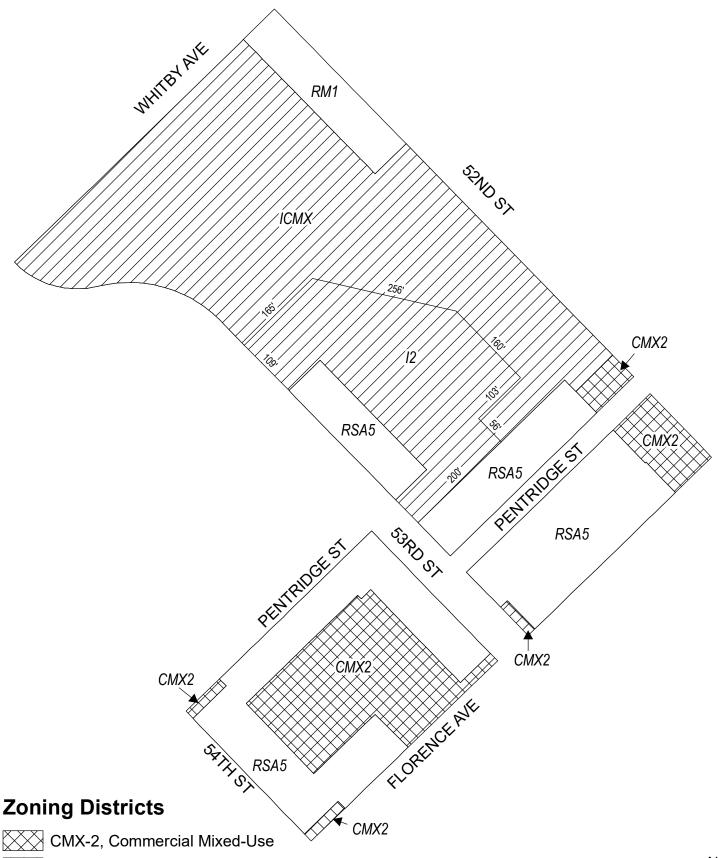
City of Philadelphia

Map B5 Proposed Zoning



- 33 -

Map B6 Proposed Zoning

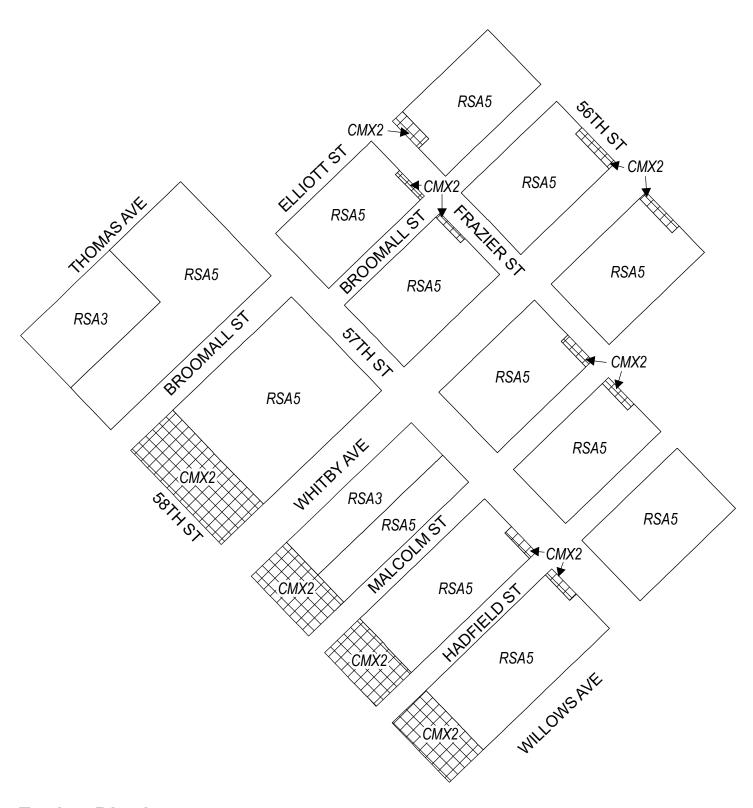


│ I-2, Medium Industrial; ICMX, Industrial Commercial Mixed-Use

RM-1, Residential Multi-Family; RSA-5, Residential Single-Family Attached City of Philadelphia - 34 -

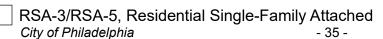


Map B7 Proposed Zoning



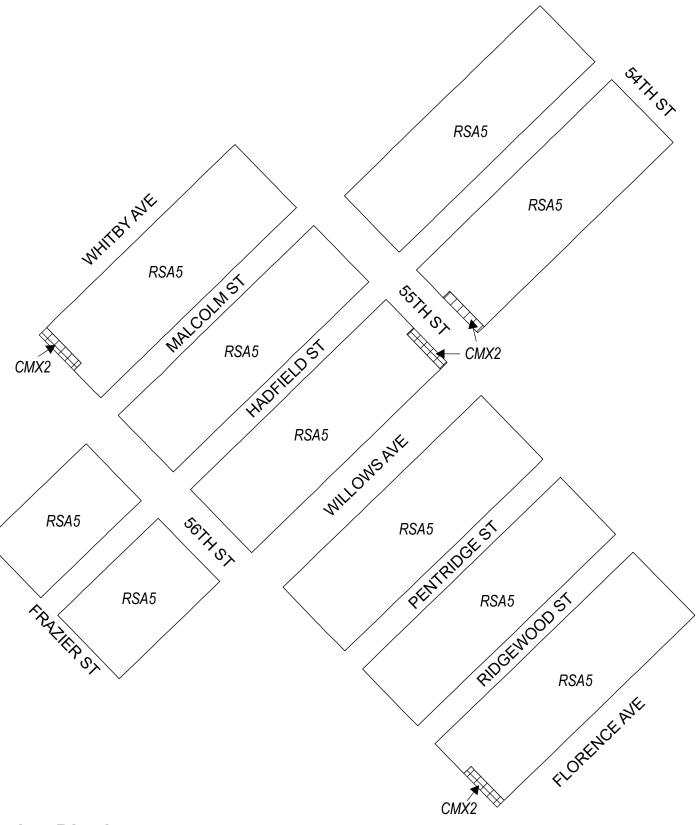
Zoning Districts

CMX-2, Commercial Mixed-Use





Map B8 Proposed Zoning



Zoning Districts

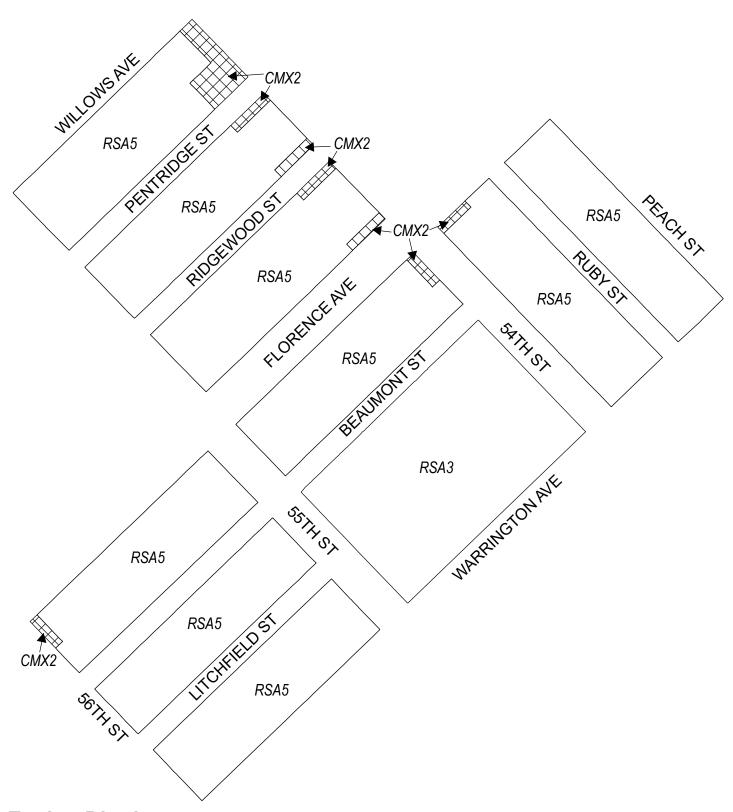
CMX-2, Commercial Mixed-Use

RSA-5, Residential Single-Family Attached

City of Philadelphia - 36 -



Map B9 Proposed Zoning



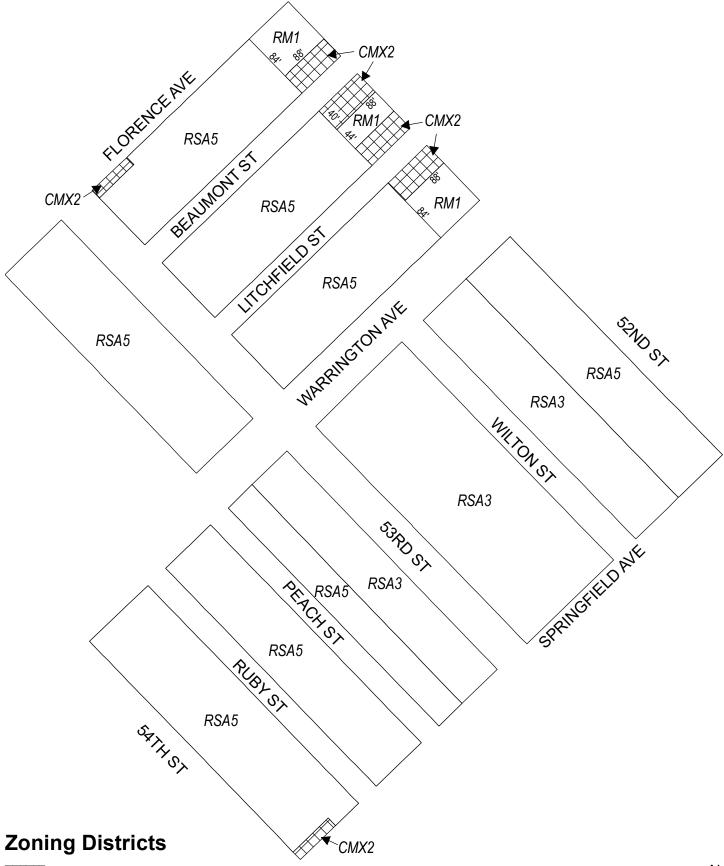
Zoning Districts

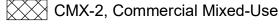
CMX-2, Commercial Mixed-Use

RSA-3/RSA-5, Residential Single-Family Attached
City of Philadelphia - 37 -



Map B10 Proposed Zoning

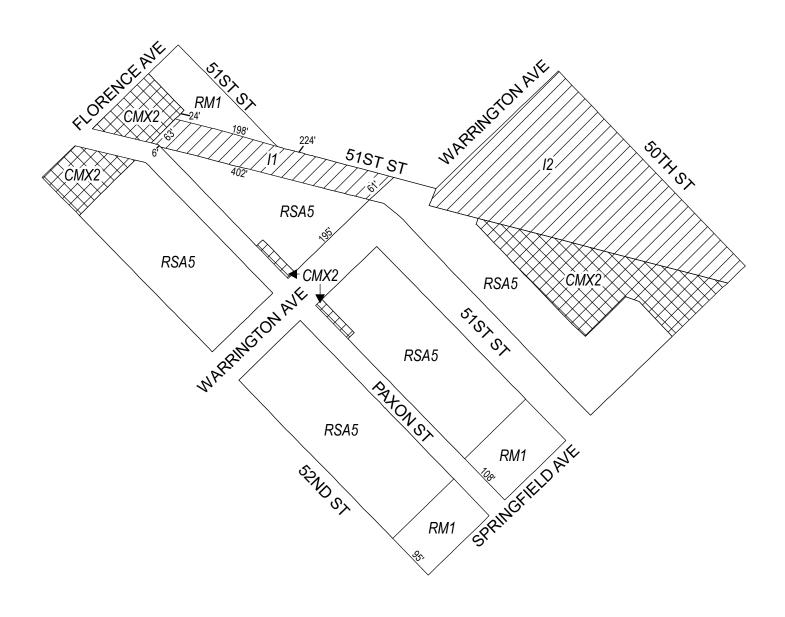








Map B11 Proposed Zoning



Zoning Districts

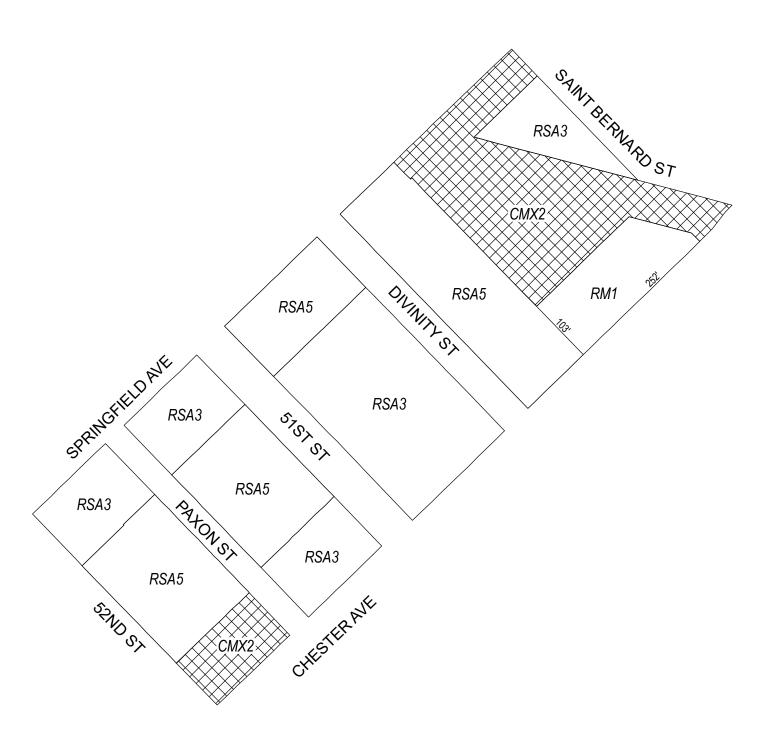
CMX-2, Commercial Mixed-Use

/ I-1, Light Industrial; I-2, Medium Industrial

RM-1, Residential Multi-Family; RSA-5, Residential Single-Family Attached city of Philadelphia - 39 -



Map B12 Proposed Zoning



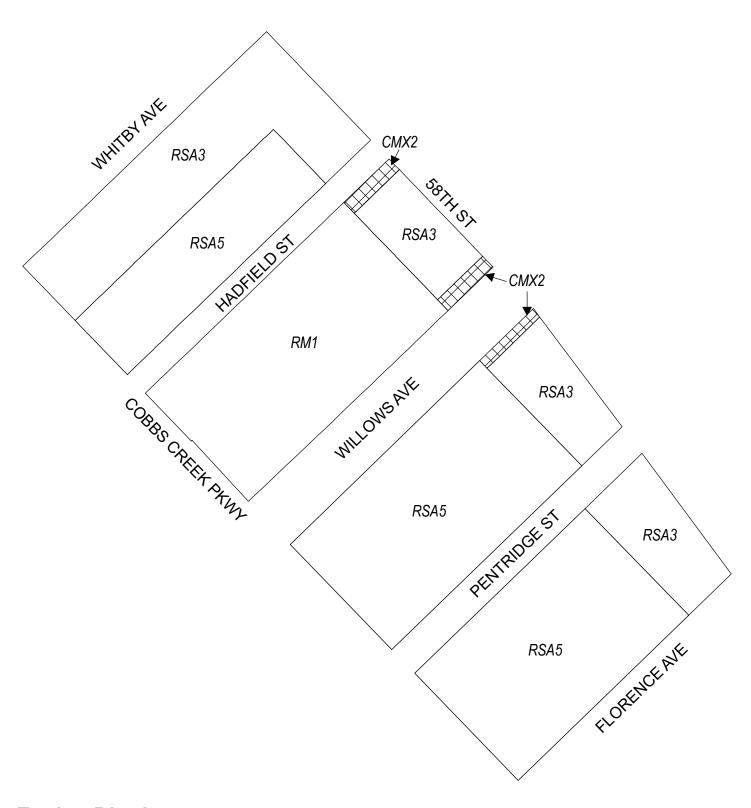
Zoning Districts

CMX-2, Commercial Mixed-Use

RM-1, Residential Multi-Family; RSA-3/RSA-5, Residential Single-Family Attached city of Philadelphia - 40 -



Map B13 Proposed Zoning



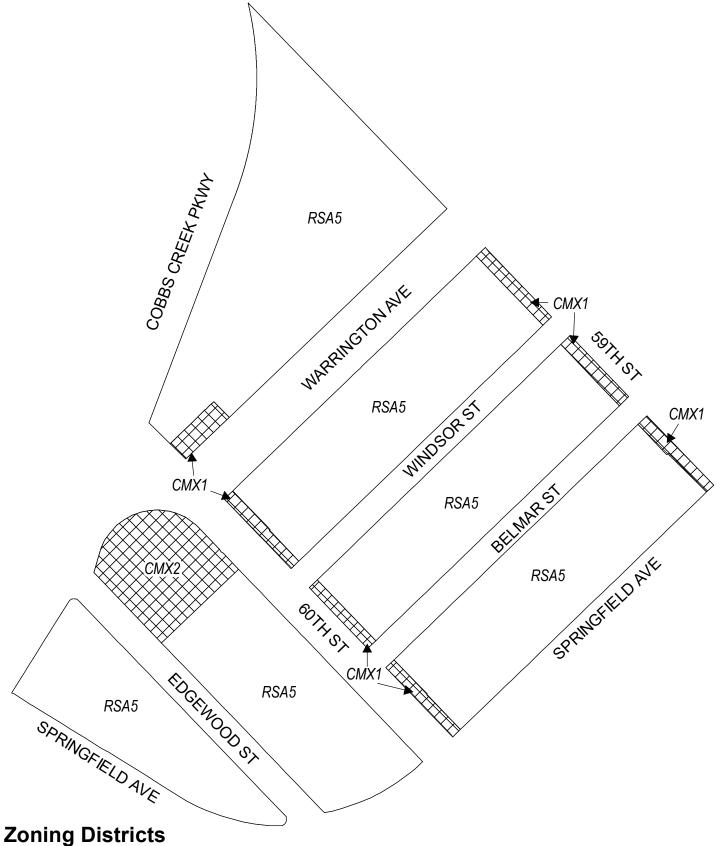
Zoning Districts



RM-1, Residential Multi-Family; RSA-3/RSA-5, Residential Single-Family Attached *City of Philadelphia* - 41 -



Map B14 Proposed Zoning

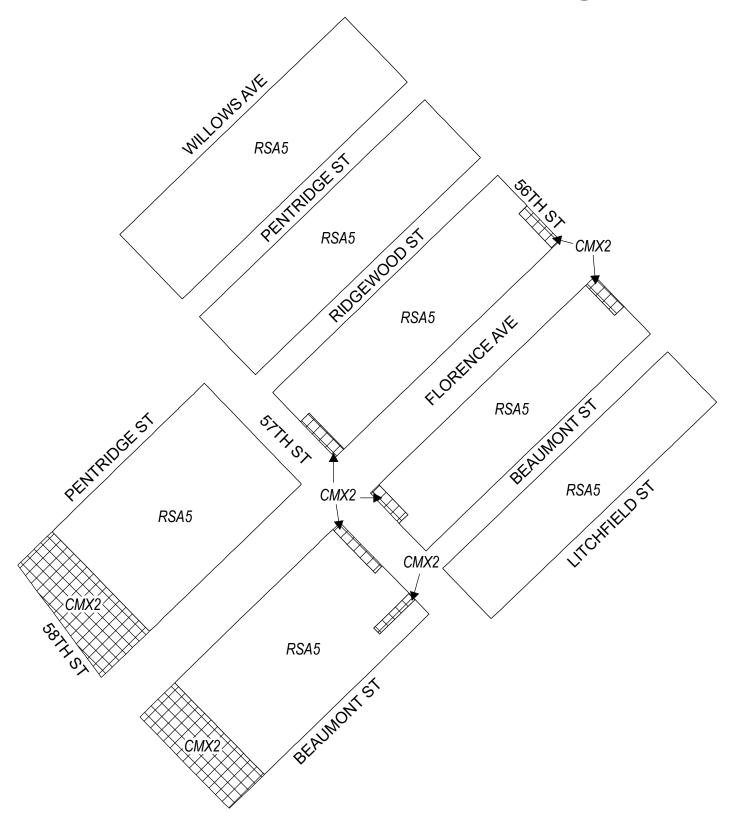


CMX-1/CMX-2, Commercial Mixed-Use

RSA-5, Residential Single-Family Attached City of Philadelphia - 42 -



Map B15 Proposed Zoning



Zoning Districts

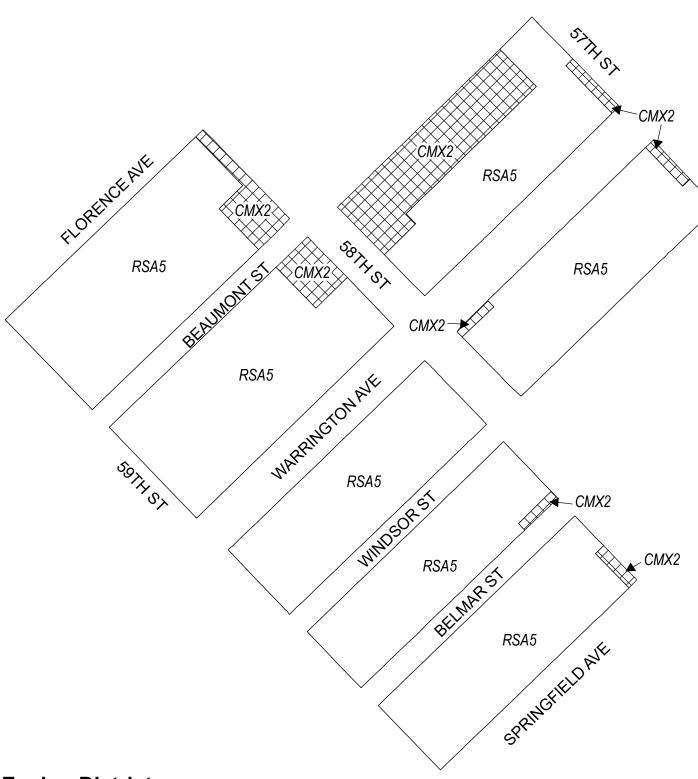
CMX-2, Commercial Mixed-Use

RSA-5, Residential Single-Family Attached

City of Philadelphia - 43 -



Map B16 Proposed Zoning



Zoning Districts

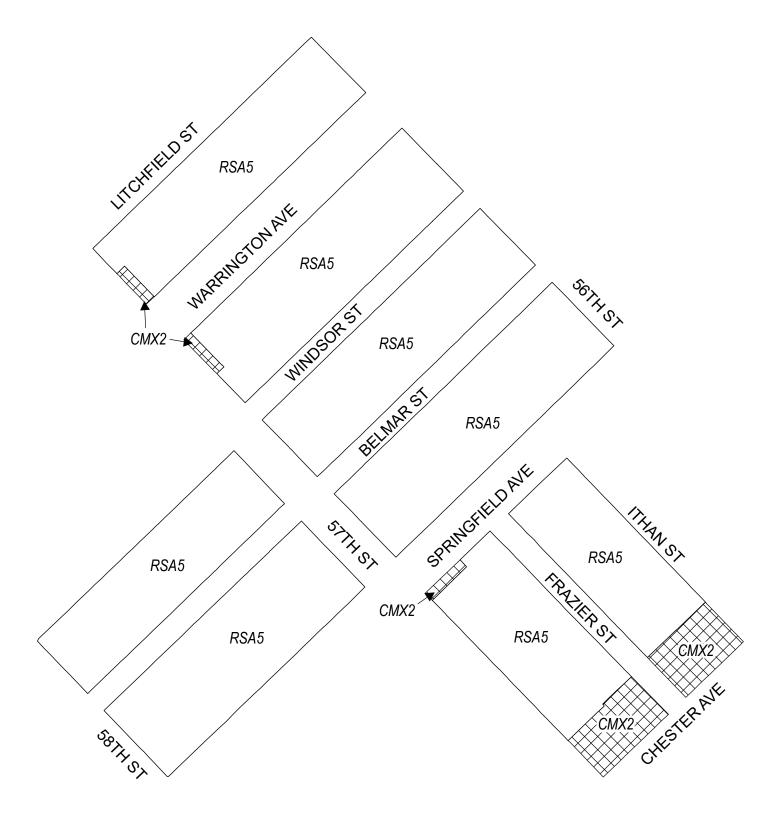
CMX-2, Commercial Mixed-Use

RSA-5, Residential Single-Family Attached

City of Philadelphia - 44 -



Map B17 Proposed Zoning



Zoning Districts

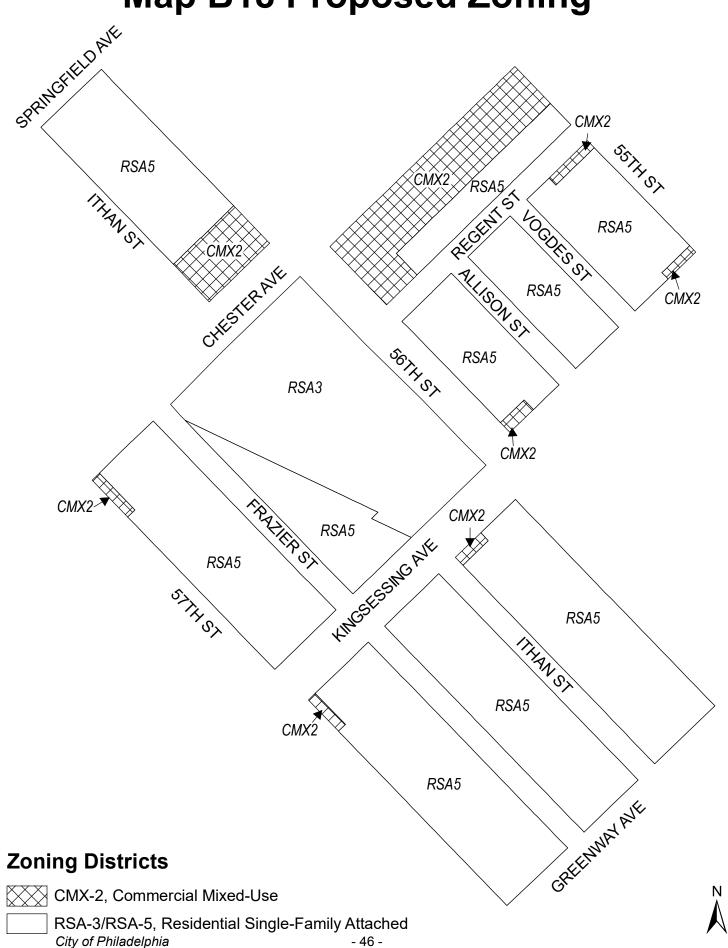
CMX-2, Commercial Mixed-Use

RSA-5, Residential Single-Family Attached

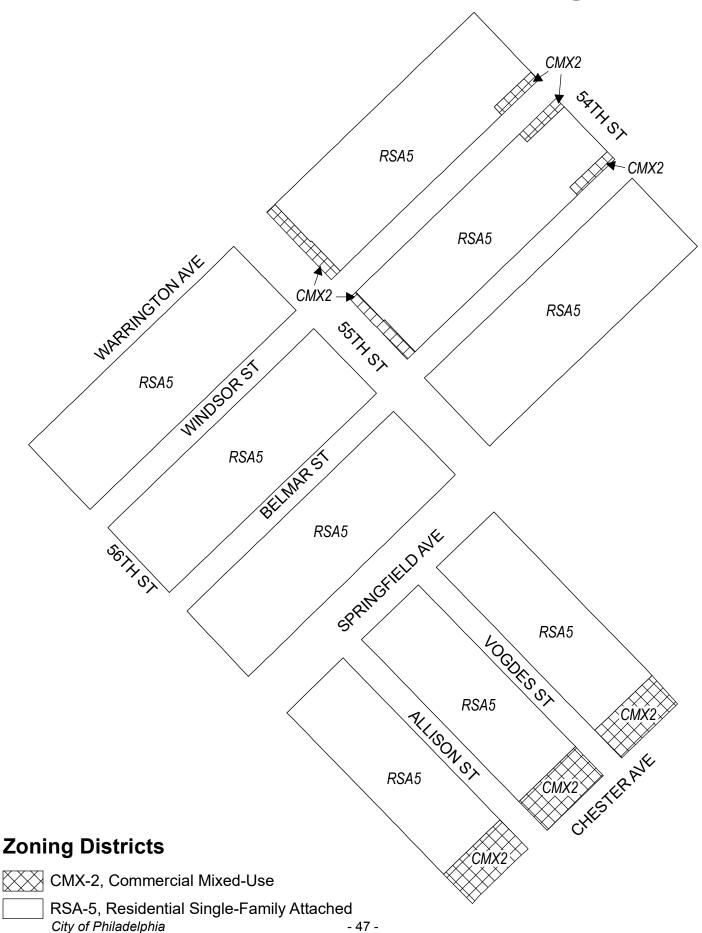
City of Philadelphia - 45 -



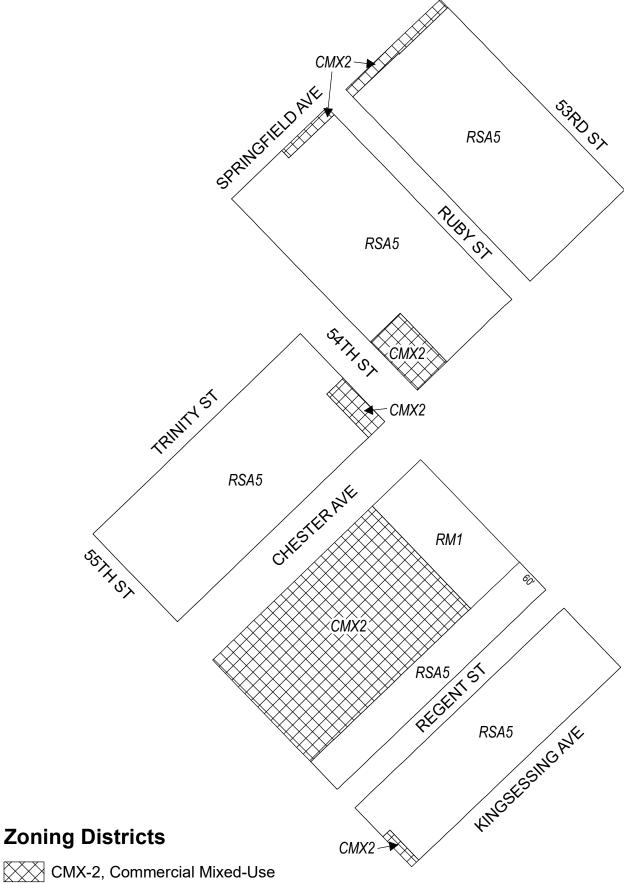
Map B18 Proposed Zoning



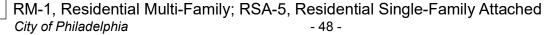
Map B19 Proposed Zoning



Map B20 Proposed Zoning

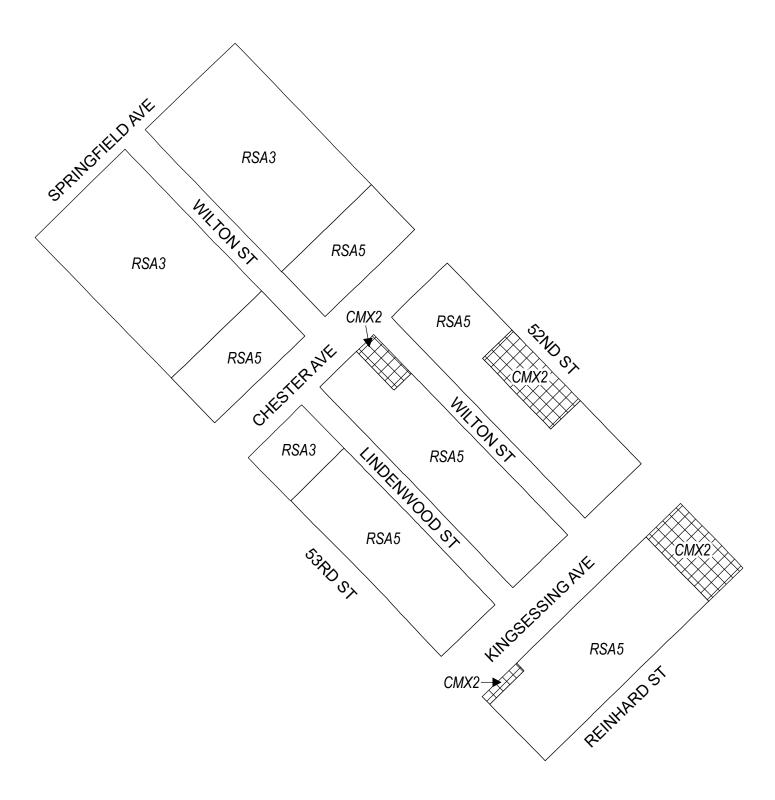








Map B21 Proposed Zoning



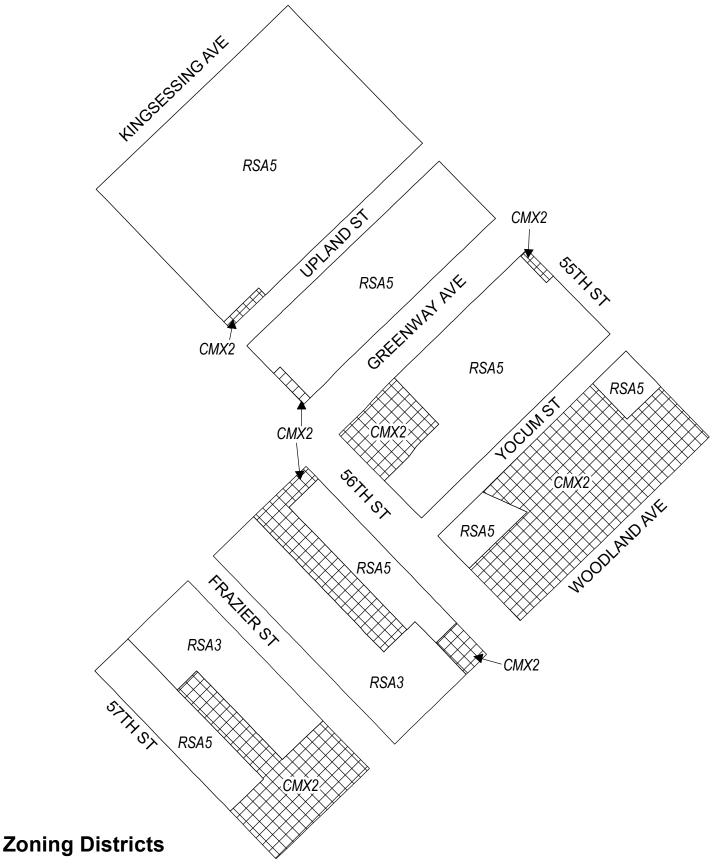
Zoning Districts



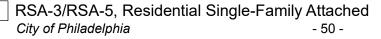
RSA-3/RSA-5, Residential Single-Family Attached *City of Philadelphia* - 49 -



Map B22 Proposed Zoning

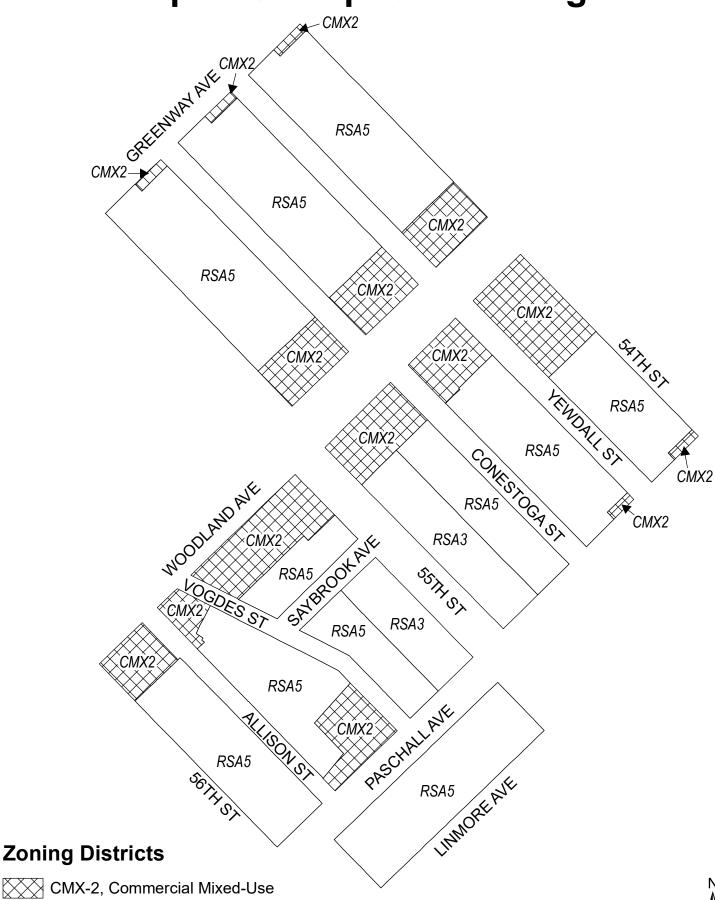








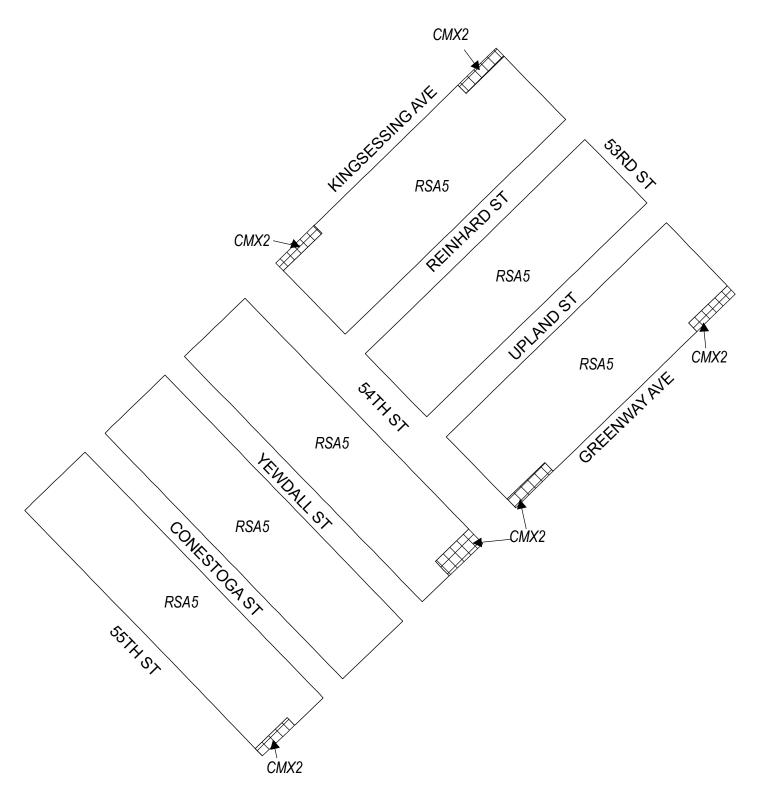
Map B23 Proposed Zoning



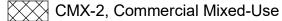
RSA-3/RSA-5, Residential Single-Family Attached City of Philadelphia - 51 -



Map B24 Proposed Zoning



Zoning Districts

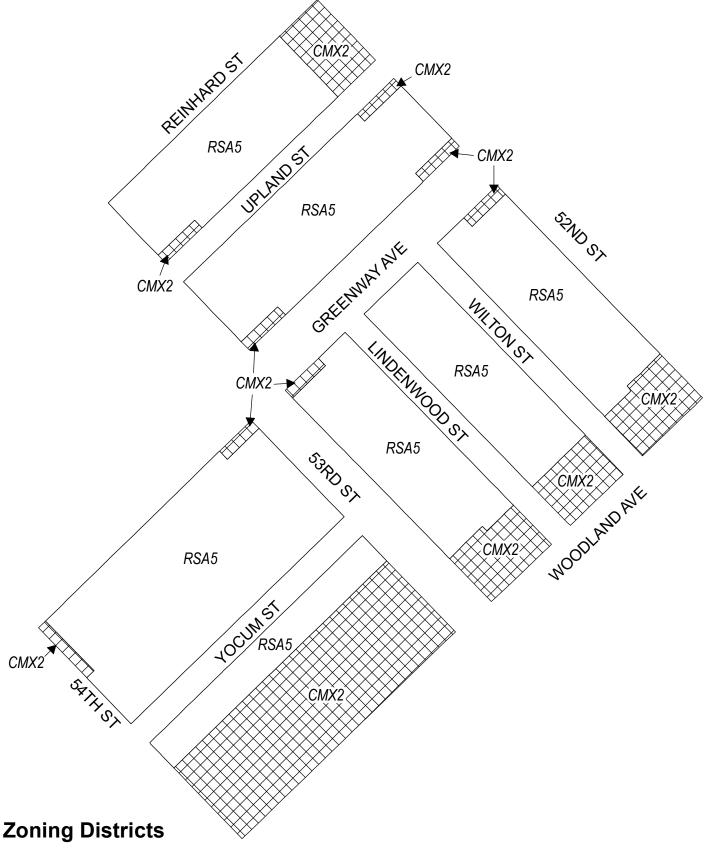


RSA-5, Residential Single-Family Attached

City of Philadelphia - 52 -



Map B25 Proposed Zoning

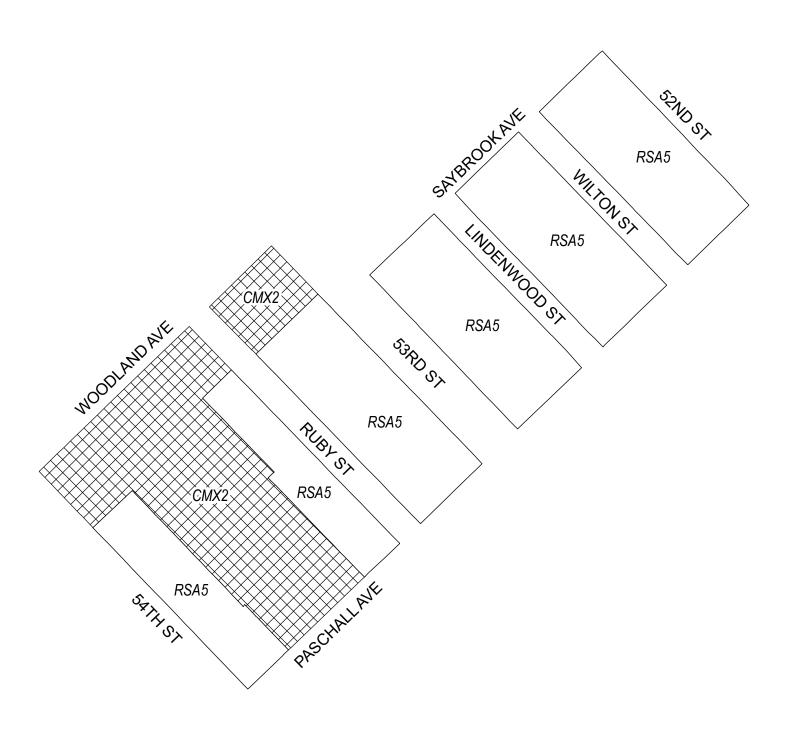




RSA-5, Residential Single-Family Attached
City of Philadelphia - 53 -



Map B26 Proposed Zoning



Zoning Districts

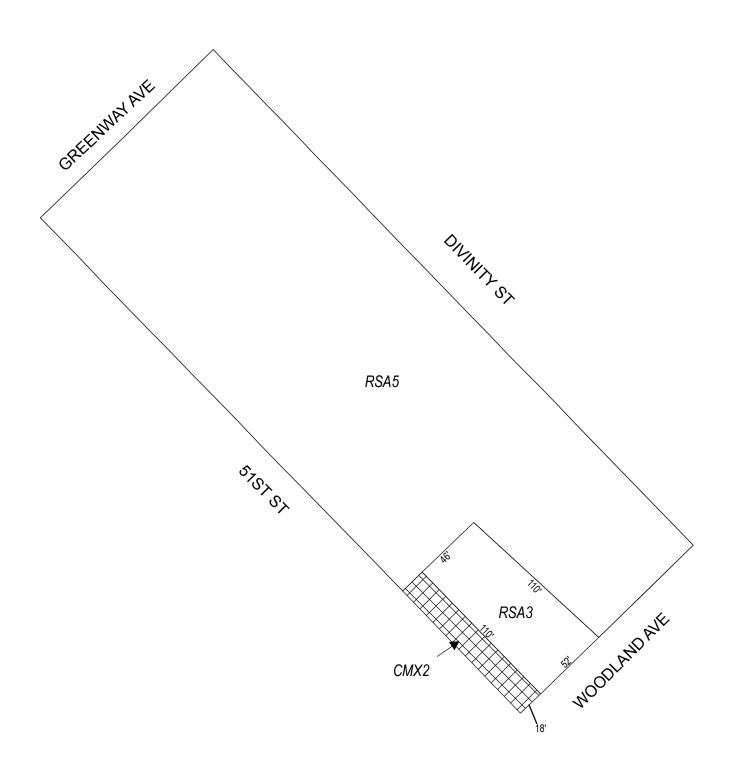
CMX-2, Commercial Mixed-Use

RSA-5, Residential Single-Family Attached

City of Philadelphia - 54 -



Map B27 Proposed Zoning



Zoning Districts

CMX-2, Commercial Mixed-Use

RSA-3/RSA-5, Residential Single-Family Attached

City of Philadelphia - 55 -



| BILL NO. 190898, as amended continued | |
|---------------------------------------|--|
| | |
| | |
| | |
| | |
| | |
| | |
| | |
| | |
| | |
| | |
| | |
| | |
| | |
| | |
| | |
| | |