

City Council Chief Clerk's Office 402 City Hall Philadelphia, PA 19107

(As Amended on Floor 12/5/2019)	
Introdu	uced September 12, 2019
Cou	ncilmember Blackwell
	Referred to the
	Committee on Rules

AN ORDINANCE

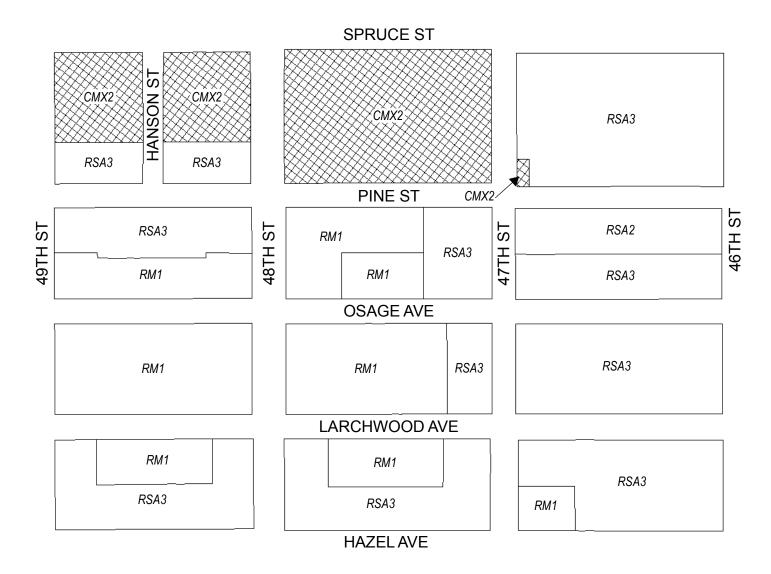
To amend the Philadelphia Zoning Maps by changing the zoning designations of certain areas of land located within an area bounded by Cedar Avenue, 52nd Street, Locust Street, and 46th Street.

THE COUNCIL OF THE CITY OF PHILADELPHIA HEREBY ORDAINS:

SECTION 1. Pursuant to Section 14-106 of The Philadelphia Code, the Philadelphia Zoning Maps are hereby amended by changing the zoning designations of certain areas of land within an area bounded by Cedar Avenue, 52nd Street, Locust Street, and 46th Street from the existing zoning designations indicated on Maps "A1" and "A2" set forth below to the zoning designations indicated on Maps "B1" and "B2" set forth below.

SECTION 2. This Ordinance shall become effective immediately.

Map A1 Existing Zoning



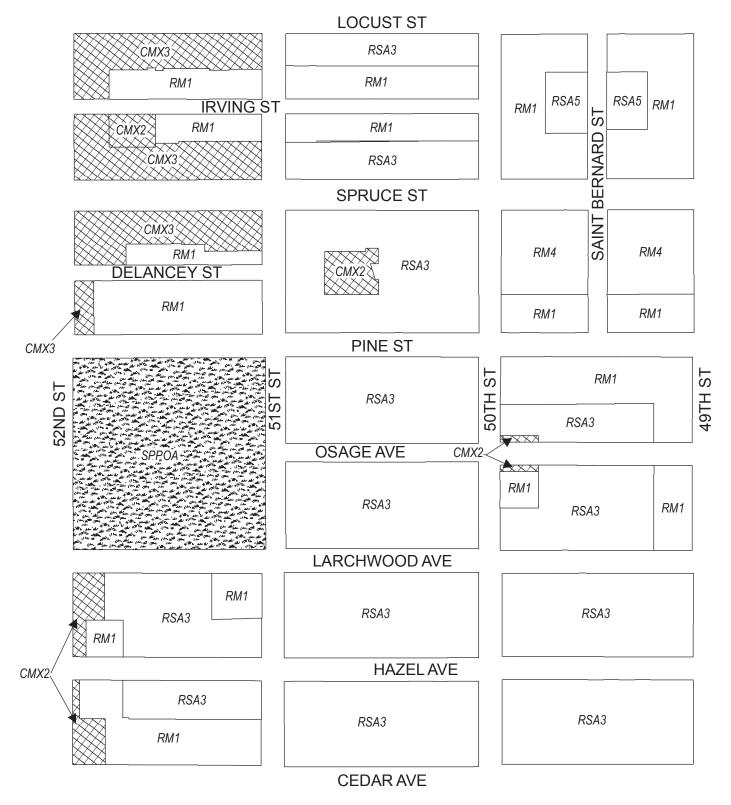
Zoning Districts

CMX-2, Commercial Mixed-Use

RM-1, Residential Multi-Family; RSA-2/RSA-3, Residential Single-Family Attached



Map A2 Existing Zoning

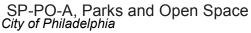


- 3 -

Zoning Districts

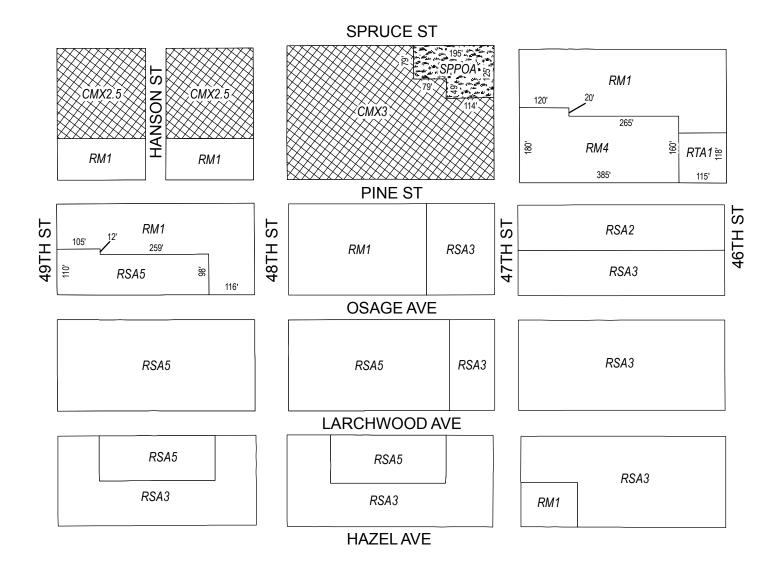
CMX-2/CMX-3, Commercial Mixed-Use

RM-1/RM-4, Residential Multi-Family; RSA-3/RSA-5, Residential Single-Family Attached





Map B1 Proposed Zoning



Zoning Districts

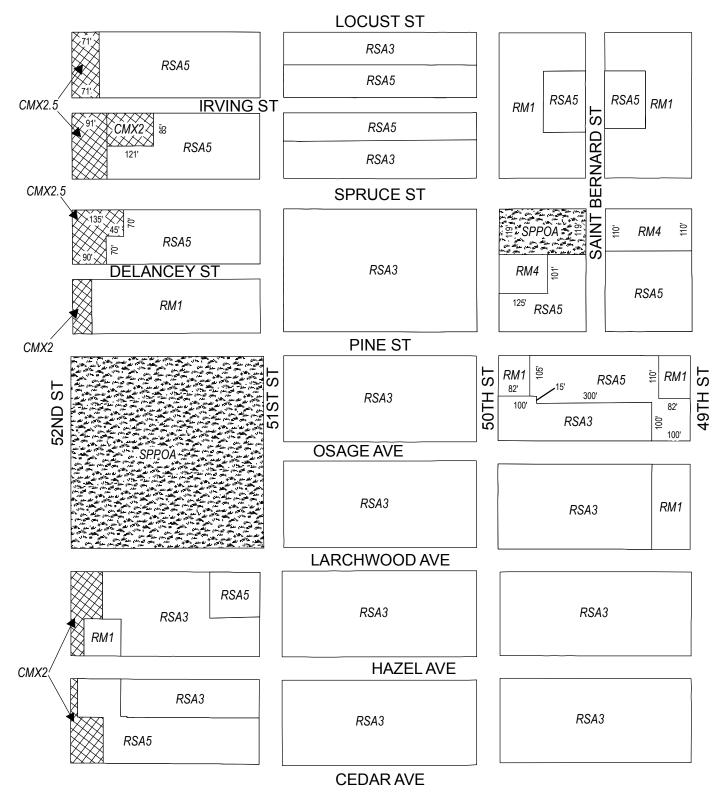
SP-PO-A, Parks and Open Space

CMX-2.5/CMX-3, Commercial Mixed-Use

RM-1/RM-4, Residential Multi-Family; RTA-1, Residential Two-Family Attached; RSA-2/RSA-3/RSA-5, Residential Single-Family Attached



Map B2 Proposed Zoning



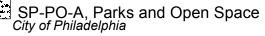
- 5 -

Zoning Districts

CMX-2/CMX-2.5, Commercial Mixed-Use

RM-1/RM-4, Residential Multi-Family;

RSA-3/RSA-5, Residential Single-Family Attached





BILL NO. 190638-A, as amended continued			