

(Bill No. 190638-A)

AN ORDINANCE

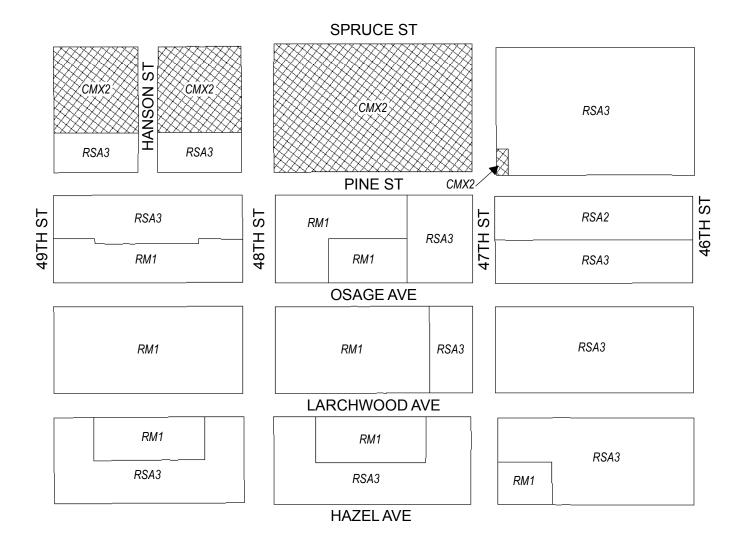
To amend the Philadelphia Zoning Maps by changing the zoning designations of certain areas of land located within an area bounded by Cedar Avenue, 52nd Street, Locust Street, and 46th Street.

THE COUNCIL OF THE CITY OF PHILADELPHIA HEREBY ORDAINS:

SECTION 1. Pursuant to Section 14-106 of The Philadelphia Code, the Philadelphia Zoning Maps are hereby amended by changing the zoning designations of certain areas of land within an area bounded by Cedar Avenue, 52nd Street, Locust Street, and 46th Street from the existing zoning designations indicated on Maps "A1" and "A2" set forth below to the zoning designations indicated on Maps "B1" and "B2" set forth below.

SECTION 2. This Ordinance shall become effective immediately.

Map A1 Existing Zoning

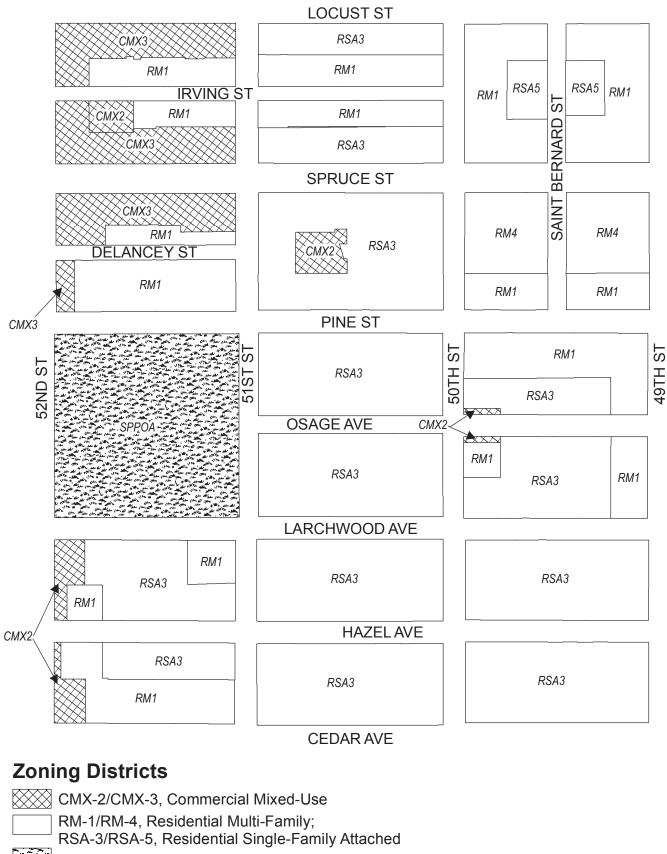


Zoning Districts

CMX-2, Commercial Mixed-Use

RM-1, Residential Multi-Family; RSA-2/RSA-3, Residential Single-Family Attached

Map A2 Existing Zoning

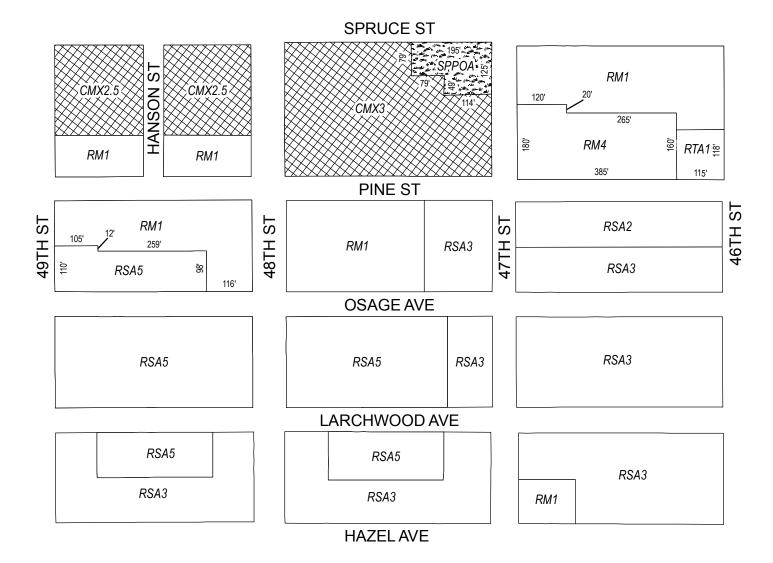


SP-PO-A, Parks and Open Space

BILL NO. 190638-A continued

Certified Copy

Map B1 Proposed Zoning



Zoning Districts

SP-PO-A, Parks and Open Space

CMX-2.5/CMX-3, Commercial Mixed-Use

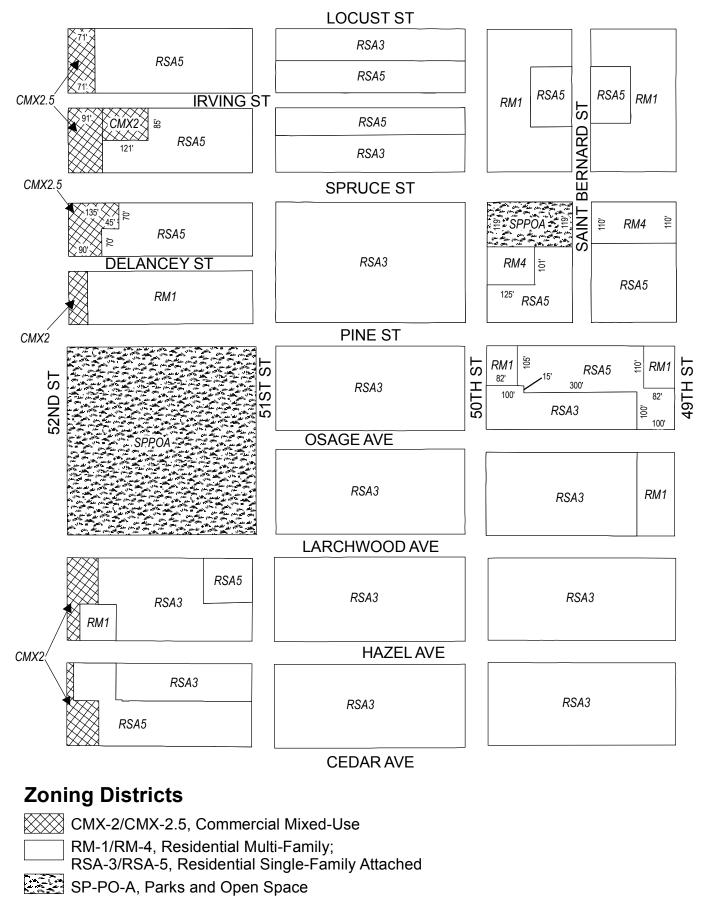
RM-1/RM-4, Residential Multi-Family; RTA-1, Residential Two-Family Attached; RSA-2/RSA-3/RSA-5, Residential Single-Family Attached

City of Philadelphia

BILL NO. 190638-A continued

Certified Copy

Map B2 Proposed Zoning



City of Philadelphia

BILL NO. 190638-A continued

Certified Copy

CERTIFICATION: This is a true and correct copy of the original Bill, Passed by the City Council on December 12, 2019. The Bill was Signed by the Mayor on December 30, 2019.

Michael & Decker

Michael A. Decker Chief Clerk of the City Council