### City of Philadelphia



### AN ORDINANCE

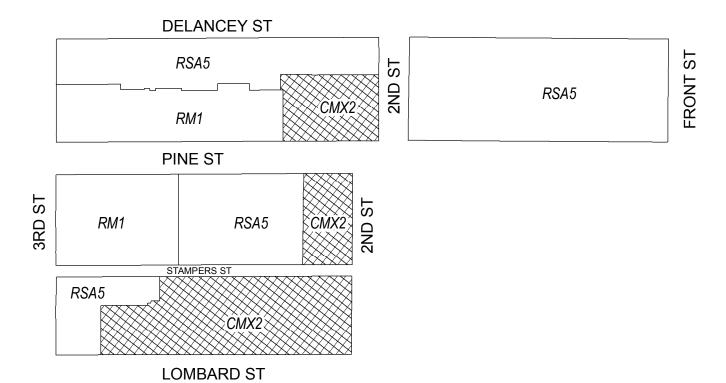
To amend the Philadelphia Zoning Maps by changing the zoning designations of certain areas of land located within an area bounded by Walnut Street, Front Street, South Street, and 8th Street, all under certain terms and conditions.

#### THE COUNCIL OF THE CITY OF PHILADELPHIA HEREBY ORDAINS:

SECTION 1. Pursuant to Section 14-106 of The Philadelphia Code, the Philadelphia Zoning Maps are hereby amended by changing the zoning designations of certain areas of land within an area bounded by Walnut Street, Front Street, South Street, and 8th Street, from the existing zoning designations indicated on Maps "A1", "A2", "A3", "A4", "A5", "A6", "A7," and "A8," set forth below to the zoning designations indicated on Maps "B1", "B2", "B3", "B4", "B5", "B6", "B7" and "B8" set forth below.

SECTION 2. This Ordinance shall become effective immediately.

# **Map A1 - Existing Zoning**



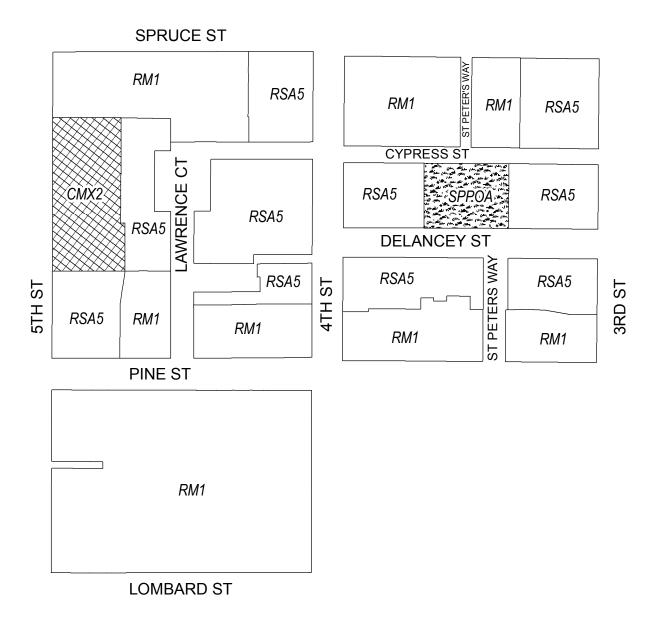
### **Zoning Districts**

CMX-2, Commercial Mixed-Use

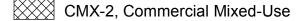
RM-1, Residential Multi-Family; RSA-5, Residential Single-Family Attached City of Philadelphia -2-



# **Map A2 - Existing Zoning**

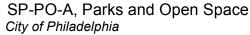


## **Zoning Districts**



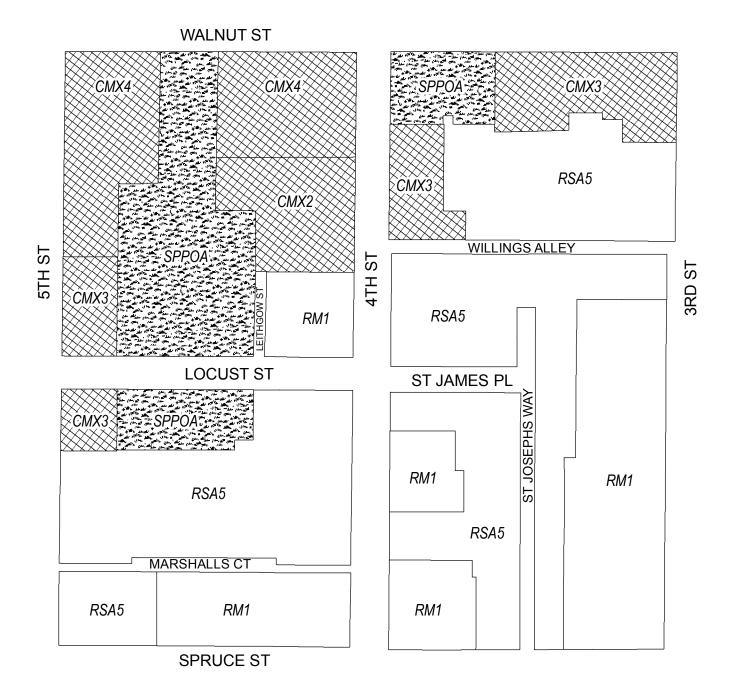
RM-1, Residential Multi-Family; RSA-5, Residential Single-Family Attached







# **Map A3 - Existing Zoning**



## **Zoning Districts**

CMX-2/CMX-3/CMX-4, Commercial Mixed-Use

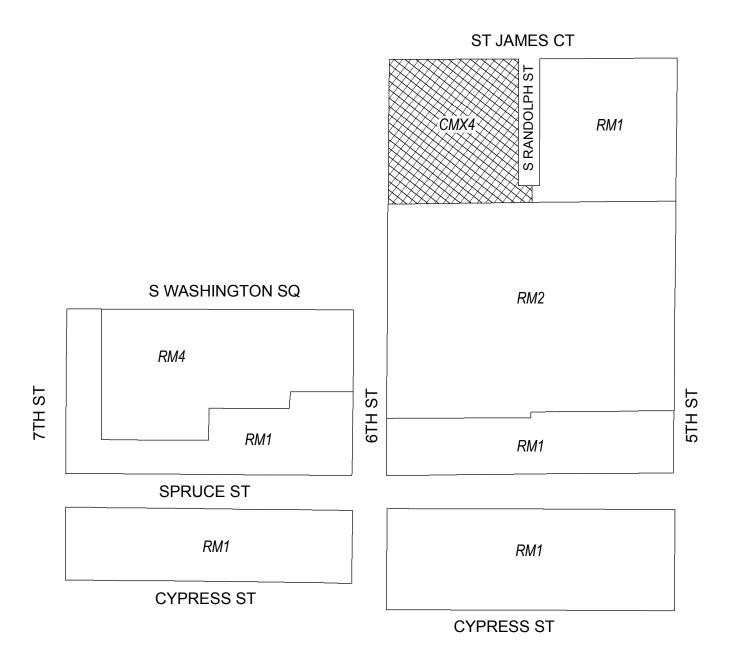
RM-1, Residential Multi-Family; RSA-5, Residential Single-Family Attached



SP-PO-A, Parks and Open Space City of Philadelphia



# **Map A4 - Existing Zoning**



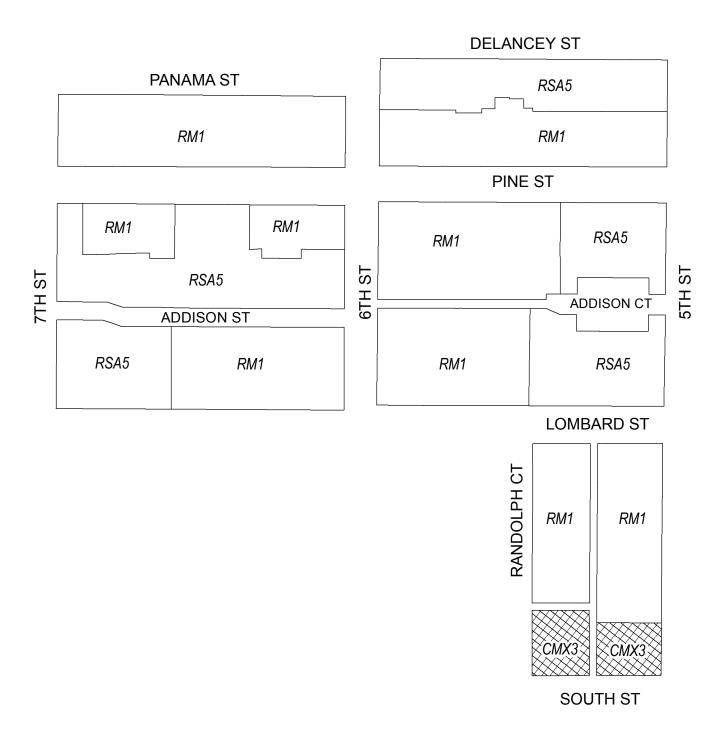
### **Zoning Districts**

CMX-4, Commercial Mixed-Use

RM-1/RM-2/RM-4, Residential Multi-Family City of Philadelphia



# **Map A5 - Existing Zoning**

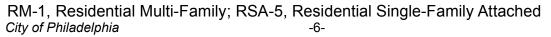


### **Zoning Districts**



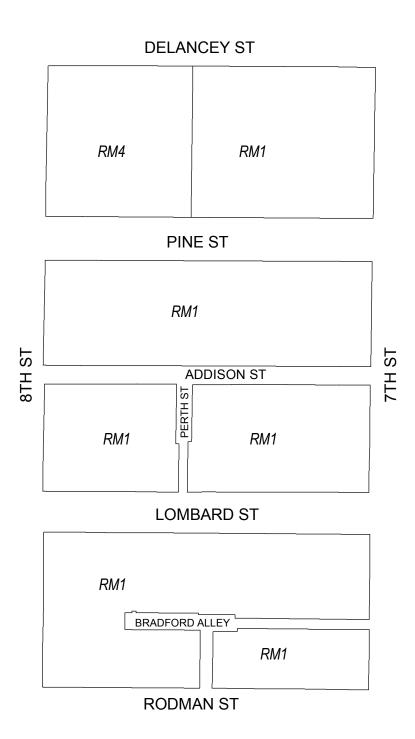
CMX-3, Commercial Mixed-Use







# **Map A6 - Existing Zoning**

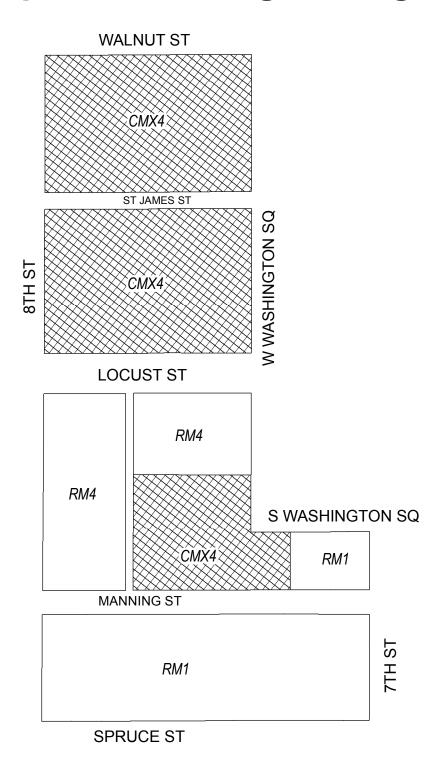


# **Zoning Districts**





# **Map A7 - Existing Zoning**



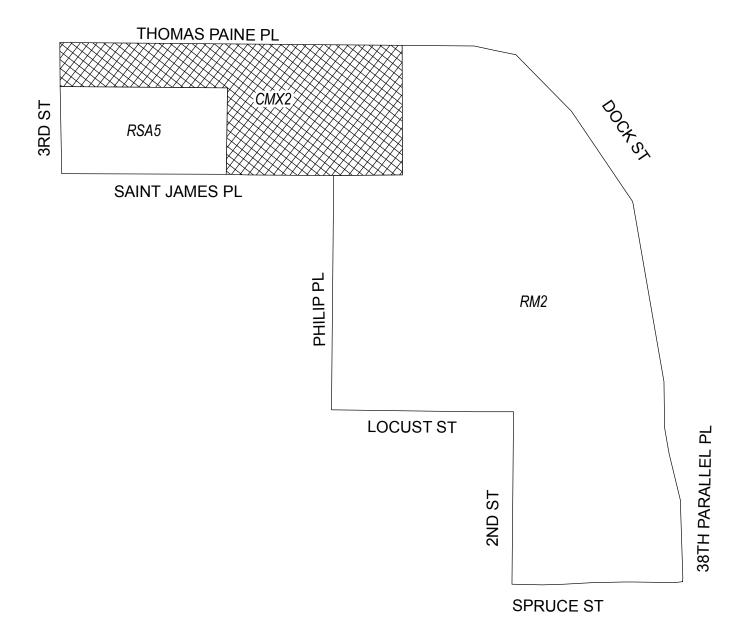
### **Zoning Districts**







# **Map A8 - Existing Zoning**



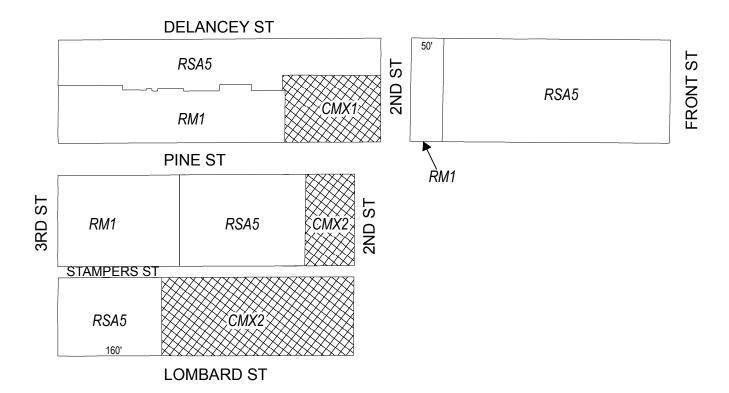
### **Zoning Districts**

CMX-2, Commercial Mixed-Use

RM-2, Residential Multi-Family; RSA-5, Residential Single-Family Attached City of Philadelphia



# Map B1 - Proposed Zoning



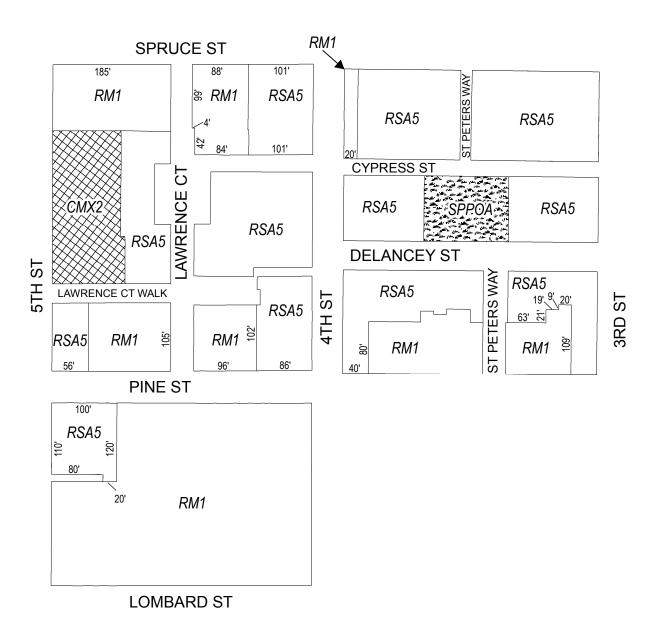
### **Zoning Districts**

CMX-1/CMX-2, Commercial Mixed-Use

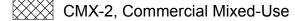
RM-1, Residential Multi-Family; RSA-5, Residential Single-Family Attached *City of Philadelphia* -10-



# Map B2 - Proposed Zoning

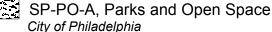


### **Zoning Districts**



RM-1, Residential Multi-Family; RSA-5, Residential Single-Family Attached

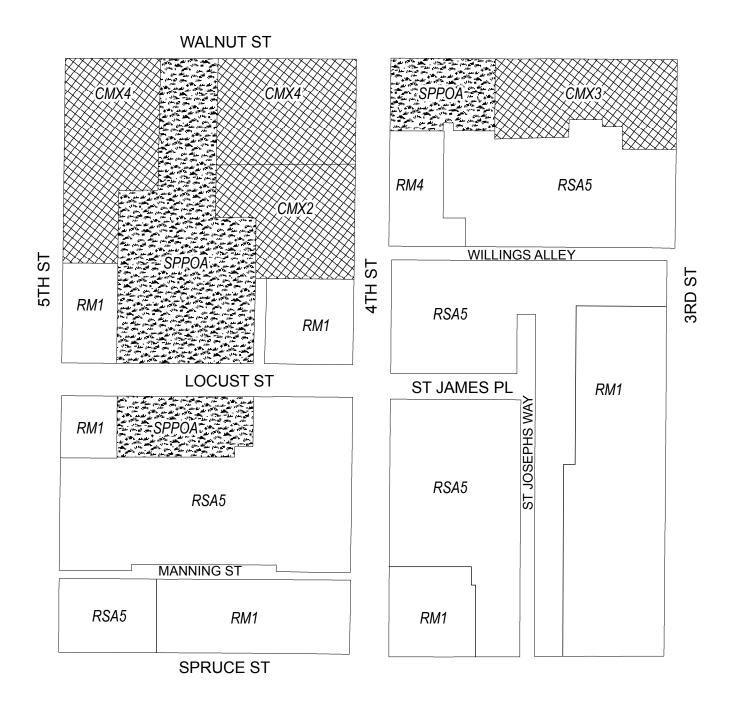




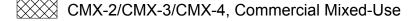




# Map B3 - Proposed Zoning



### **Zoning Districts**



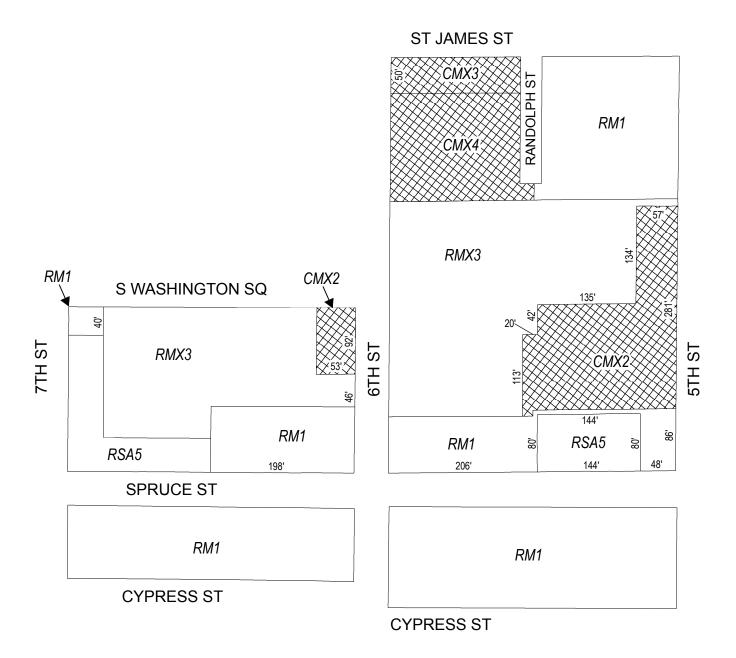
RM-1/RM-4, Residential Multi-Family; RSA-5, Residential Single-Family Attached



SP-PO-A, Parks and Open Space



# **Map B4 - Proposed Zoning**



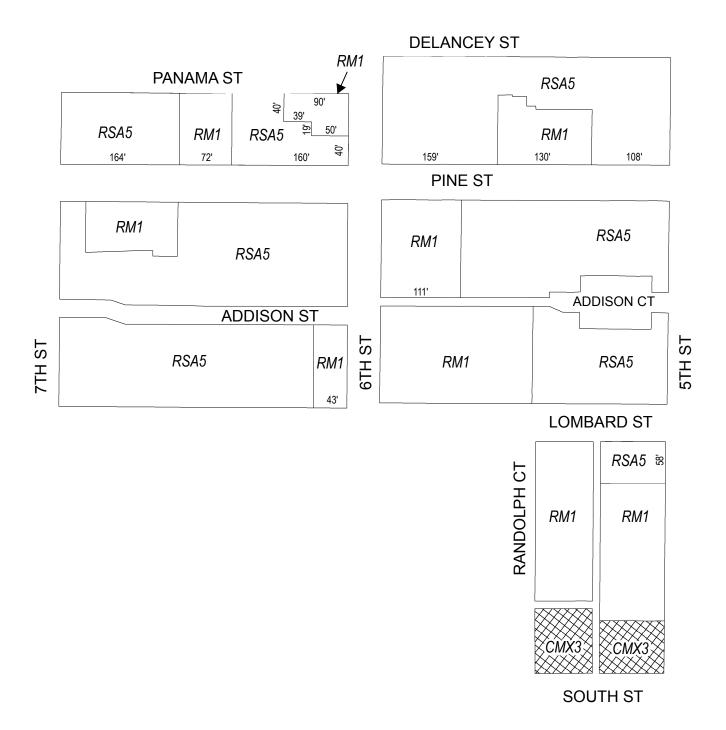
### **Zoning Districts**

CMX-2/CMX-3/CMX-4, Commercial Mixed-Use

RM-1, Residential Multi-Family; RMX-3, Residential Mixed-Use; RSA-5, Residential Single-Family Attached City of Philadelphia -13-



# Map B5 - Proposed Zoning

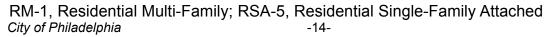


# **Zoning Districts**



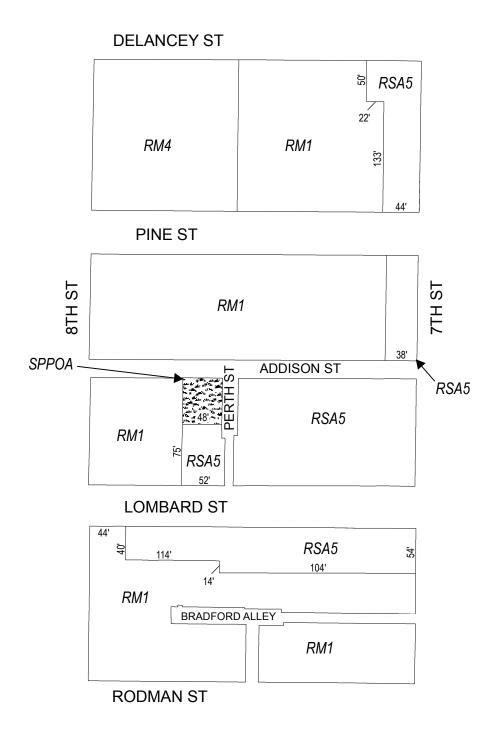
CMX-3, Commercial Mixed-Use







# Map B6 - Proposed Zoning



### **Zoning Districts**

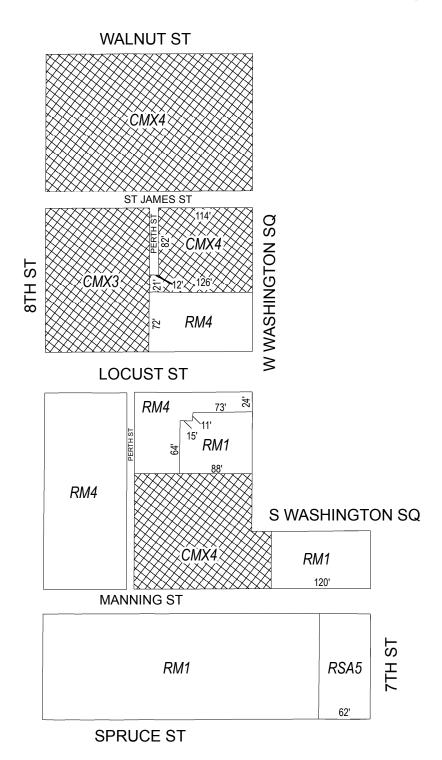
RM-1/RM-4, Residential Multi-Family; RSA-5, Residential Single-Family Attached







# Map B7 - Proposed Zoning

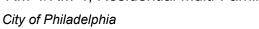


### **Zoning Districts**

CMX-3/CMX-4, Commercial Mixed-Use

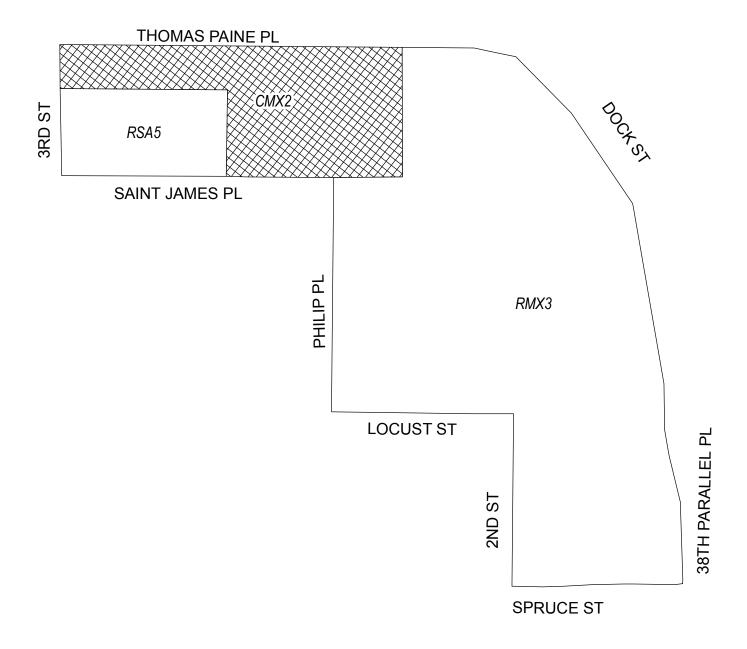
RM-1/RM-4, Residential Multi-Family; RSA-5, Residential Single-Family Attached

-16-





# Map B8 - Proposed Zoning



### **Zoning Districts**

CMX-2, Commercial Mixed-Use

RMX-3, Residential Mixed-Use; RSA-5, Residential Single-Family Attached City of Philadelphia



### City of Philadelphia

BILL NO. 200095 continued

**Certified Copy** 

CERTIFICATION: This is a true and correct copy of the original Bill, Passed by the City Council on October 1, 2020. The Bill was Signed by the Mayor on October 14, 2020.

Michael A. Decker

Michael A. Decker

Chief Clerk of the City Council