

City Council Chief Clerk's Office 402 City Hall Philadelphia, PA 19107

Introduced May 20, 2021

Councilmember Parker for Council President Clarke

Referred to the Committee on Rules

# .....

To amend the Philadelphia Zoning Maps by changing the zoning designations of certain areas of land located within an area bounded by Thompson Street (extended), 6th Street, Girard Avenue, Percy Street, Harper Street, and 13th Street and to amend Title 14 of The Philadelphia Code, entitled "Zoning and Planning," by revising certain provisions of Chapter 14-500, entitled "Overlay Zoning Districts," by creating the "/GAO, Girard Avenue Overlay District," all under certain terms and conditions.

AN ORDINANCE

#### THE COUNCIL OF THE CITY OF PHILADELPHIA HEREBY ORDAINS:

SECTION 1. Pursuant to Section 14-106 of The Philadelphia Code, The Philadelphia Zoning Maps are hereby amended by changing the zoning designations of certain areas of land within an area bounded by Thompson Street (extended), 6th Street, Girard Avenue, Percy Street, Harper Street, and 13th Street from the existing zoning designations indicated on Maps "A1" through "A3," set forth below, to the zoning designations indicated on Maps "B1" through "B3," set forth below.

SECTION 2. Title 14 of The Philadelphia Code is hereby amended to read as follows:

TITLE 14. ZONING AND PLANNING

\* \*. \*

CHAPTER 14-500. OVERLAY ZONING DISTRICTS

\* \* \*

BILL NO. 210468 continued

§ 14-529. /GAO, Girard Avenue Overlay District.

(1) Applicability.

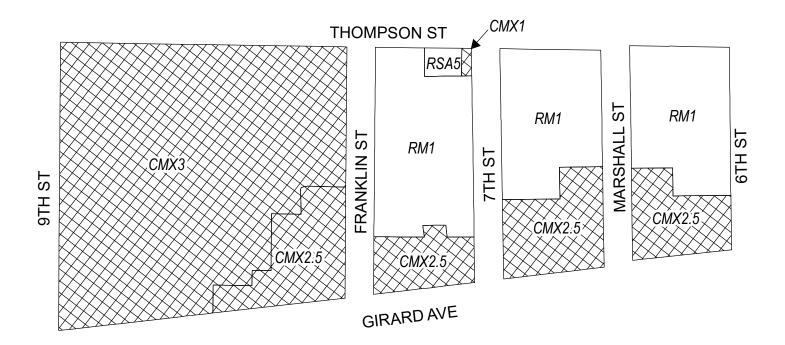
The Girard Avenue Overlay District shall consist of all lots with street frontage of Girard Avenue, between Broad Street and 2nd Street.

(2) Height Regulation.

All structures shall be subject to a height limit of thirty-eight (38) feet.

SECTION 3. This Ordinance shall become effective immediately.

# **Map A1 Existing Zoning**



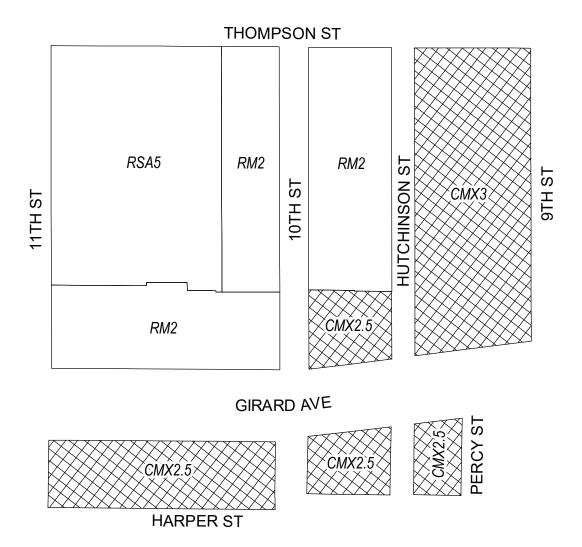
# **Zoning Districts**

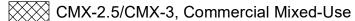
CMX-1/CMX-2.5/CMX-3, Commercial Mixed-Use





# **Map A2 Existing Zoning**

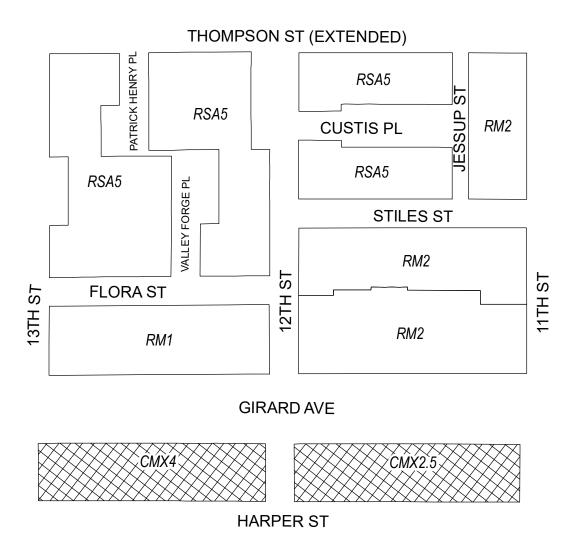


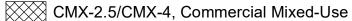






# **Map A3 Existing Zoning**

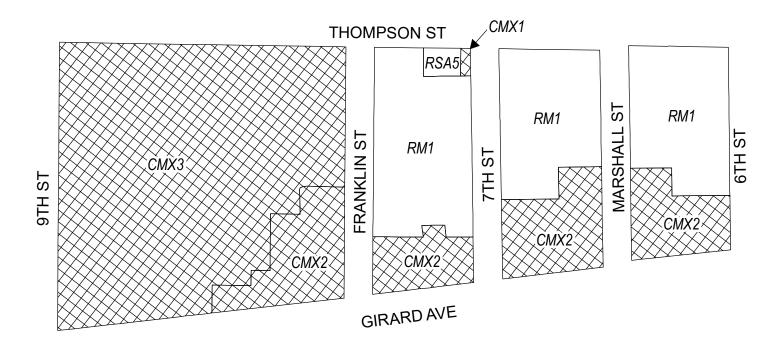


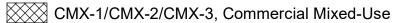







# **Map B1 Proposed Zoning**

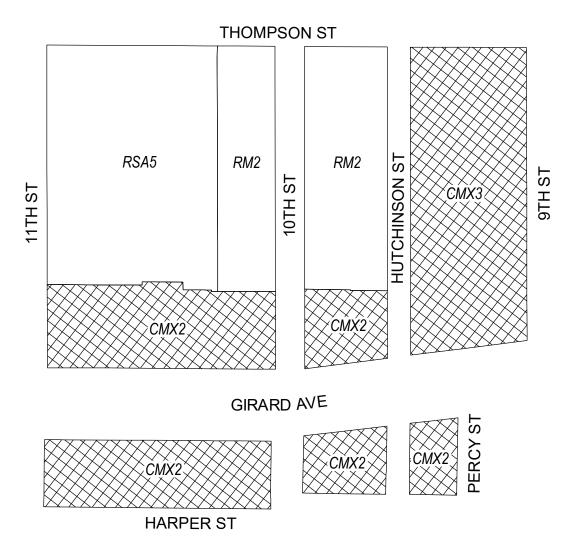


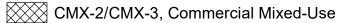






# **Map B2 Proposed Zoning**









# **Map B3 Proposed Zoning**

